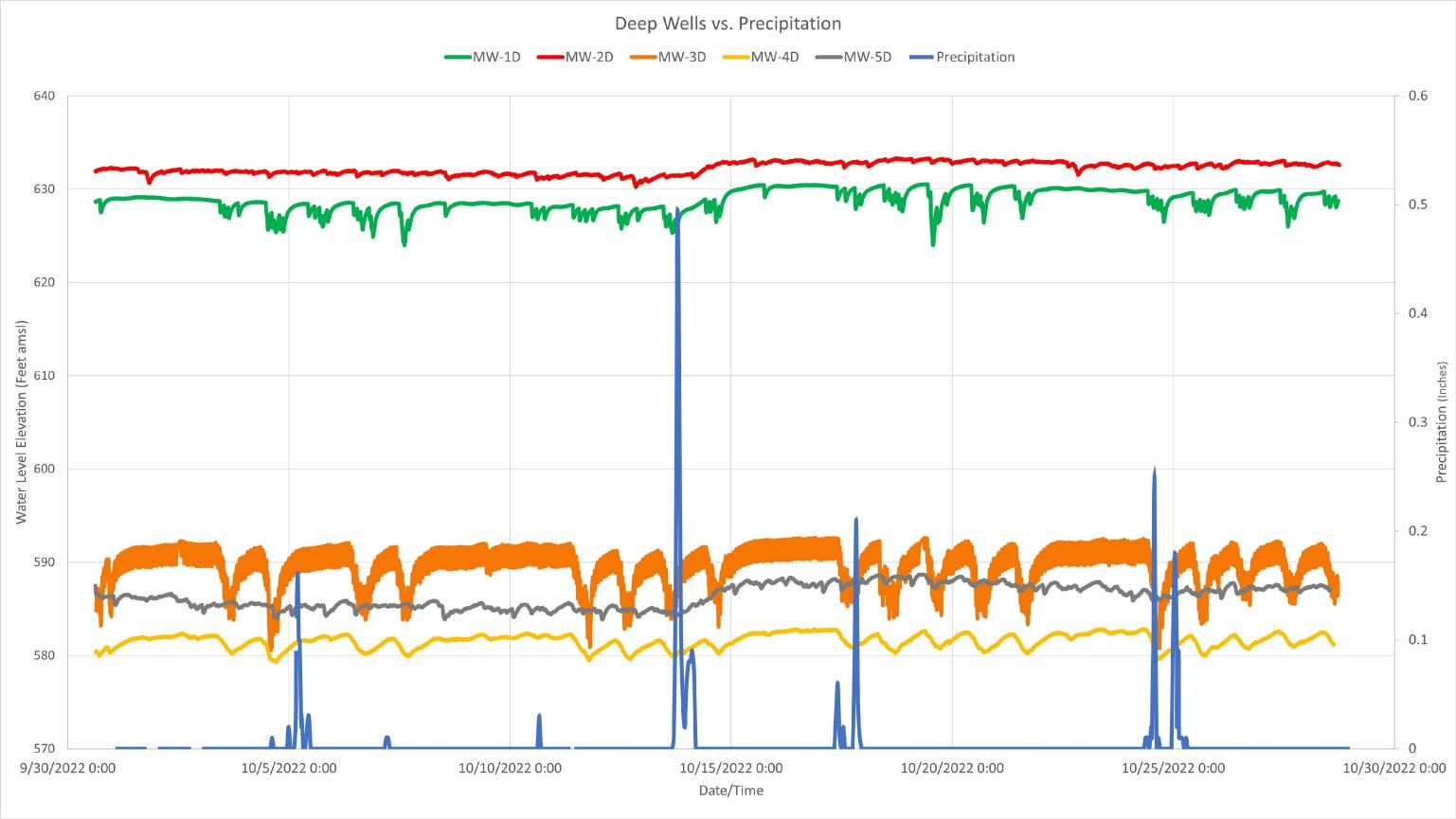
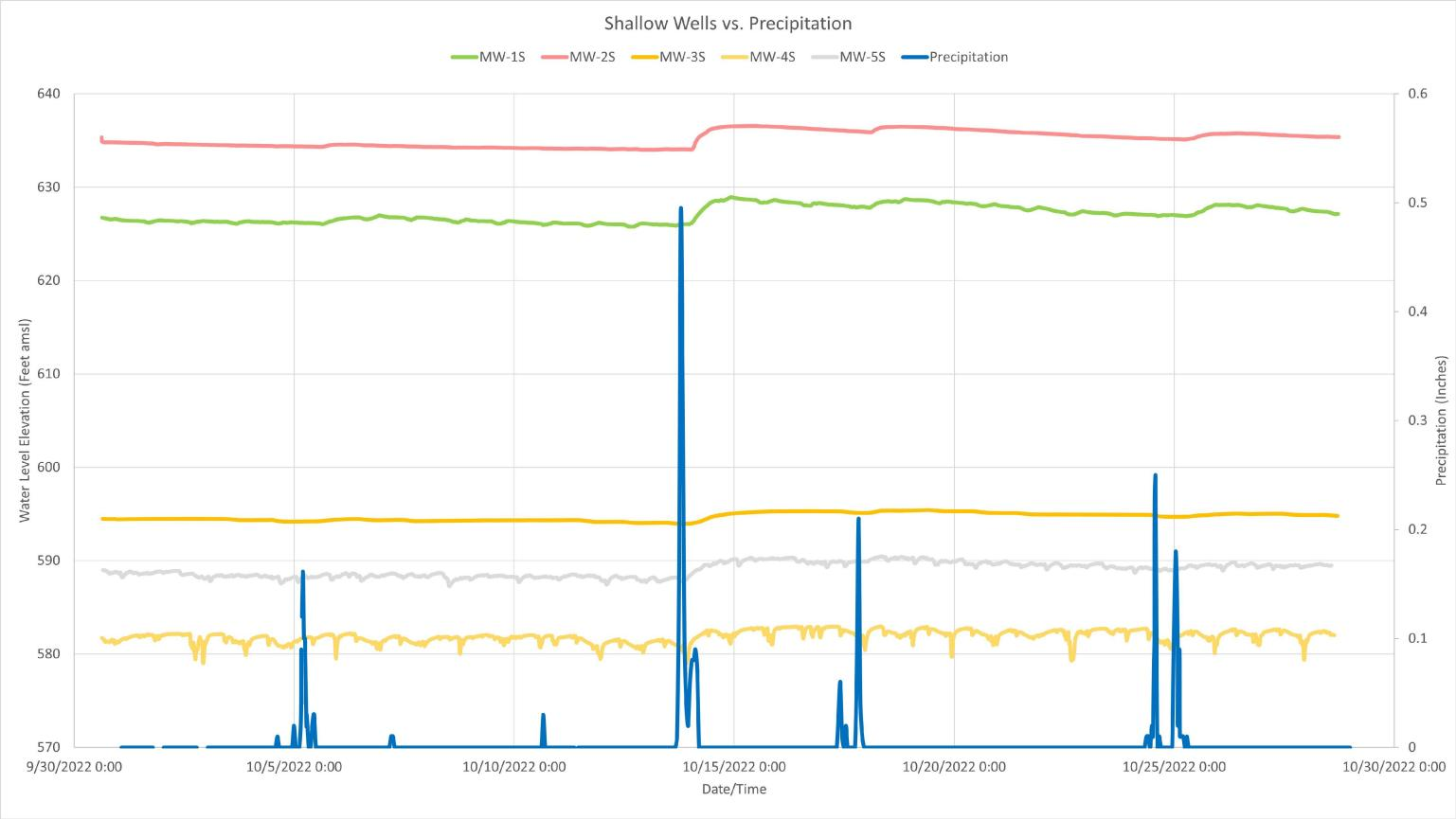
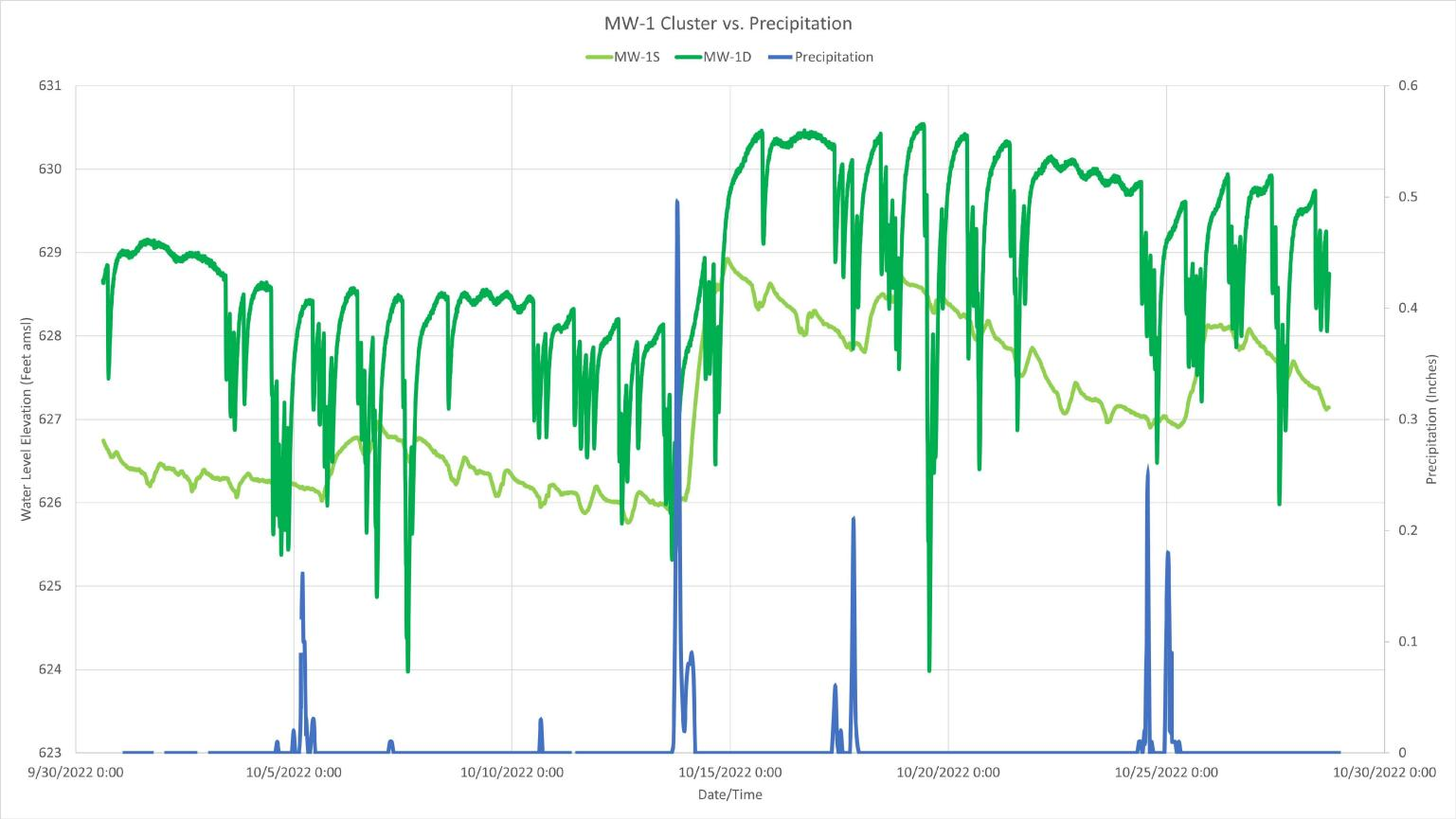
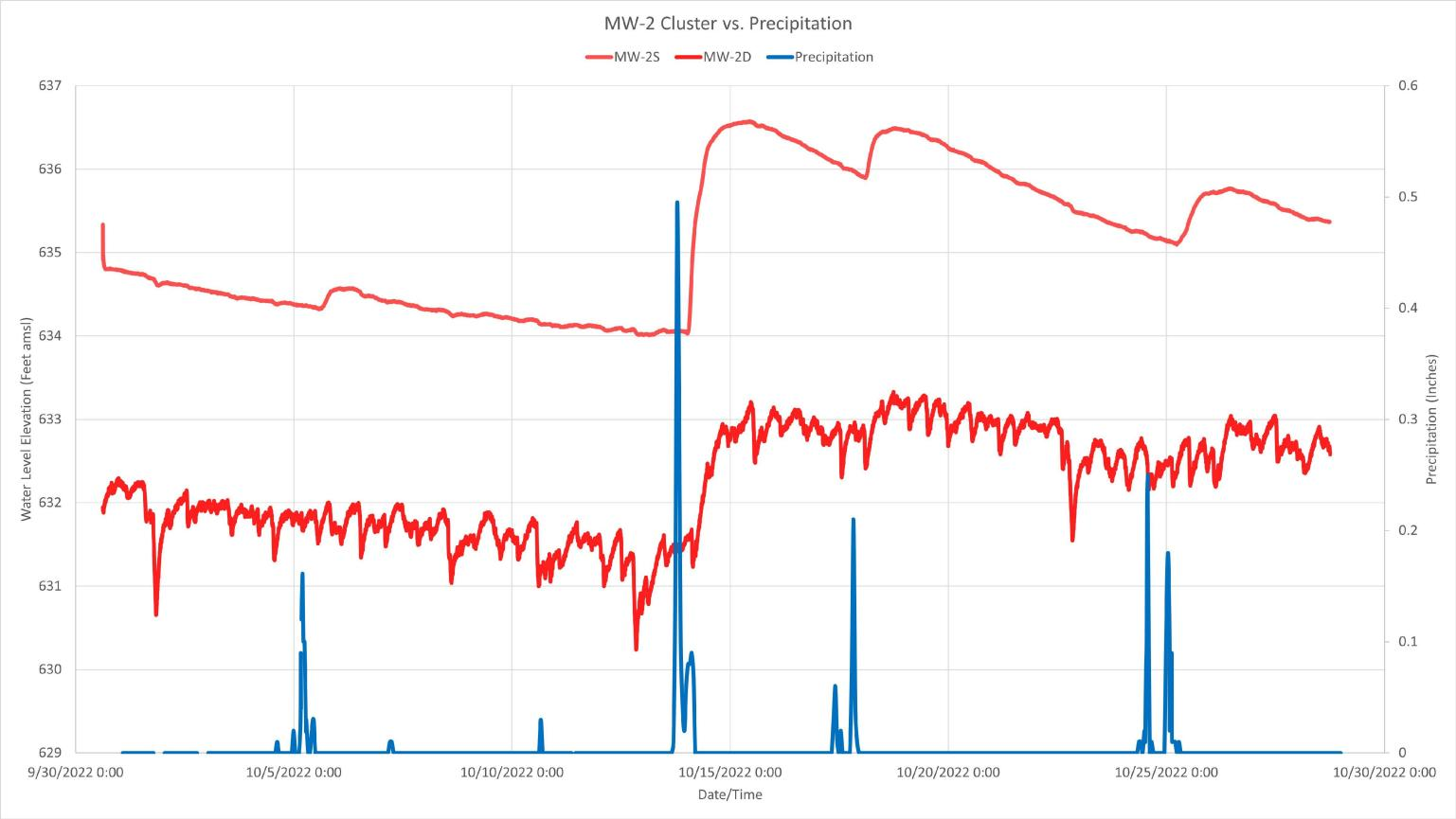
Appendix D – Transducer Charts

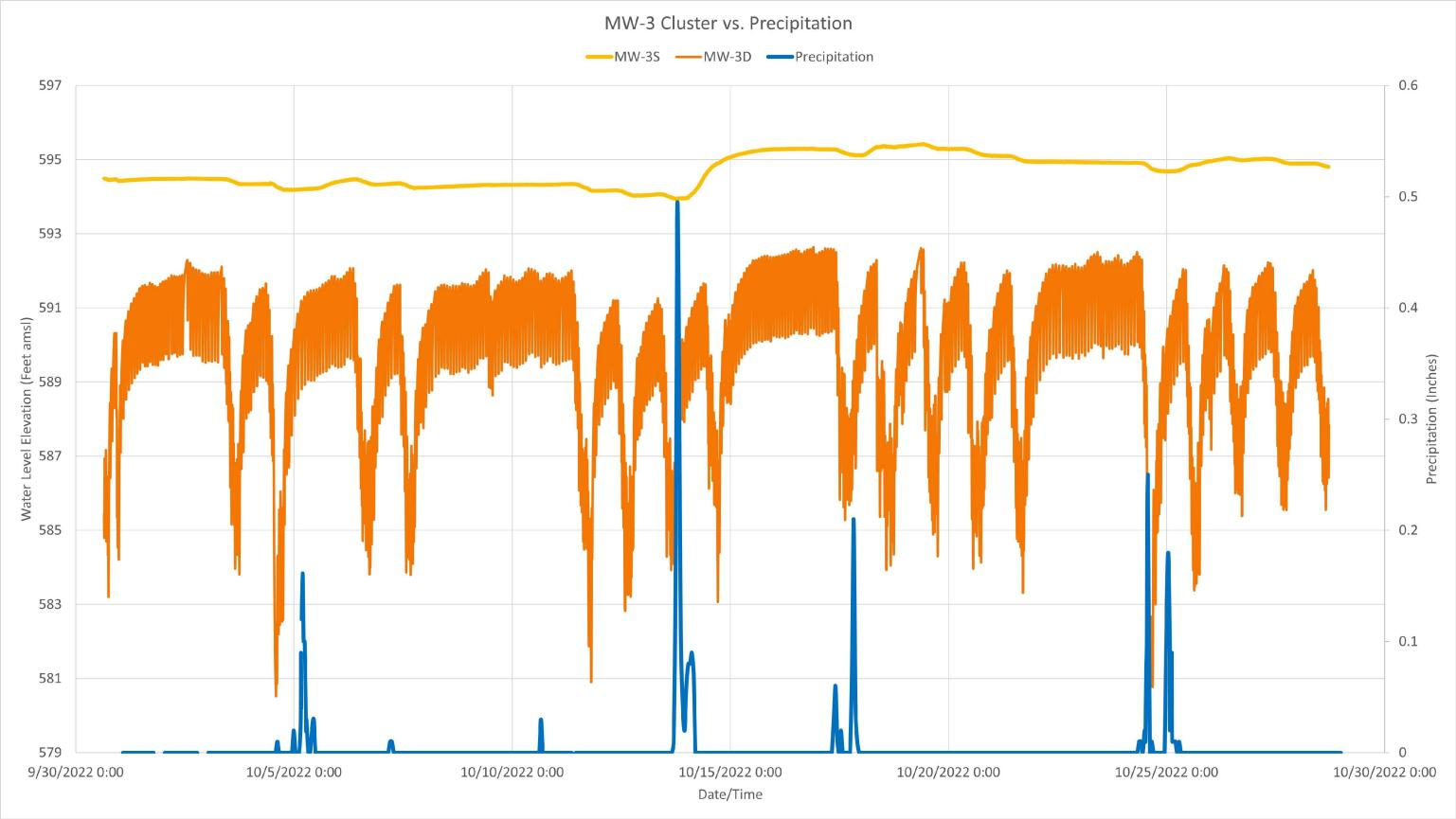


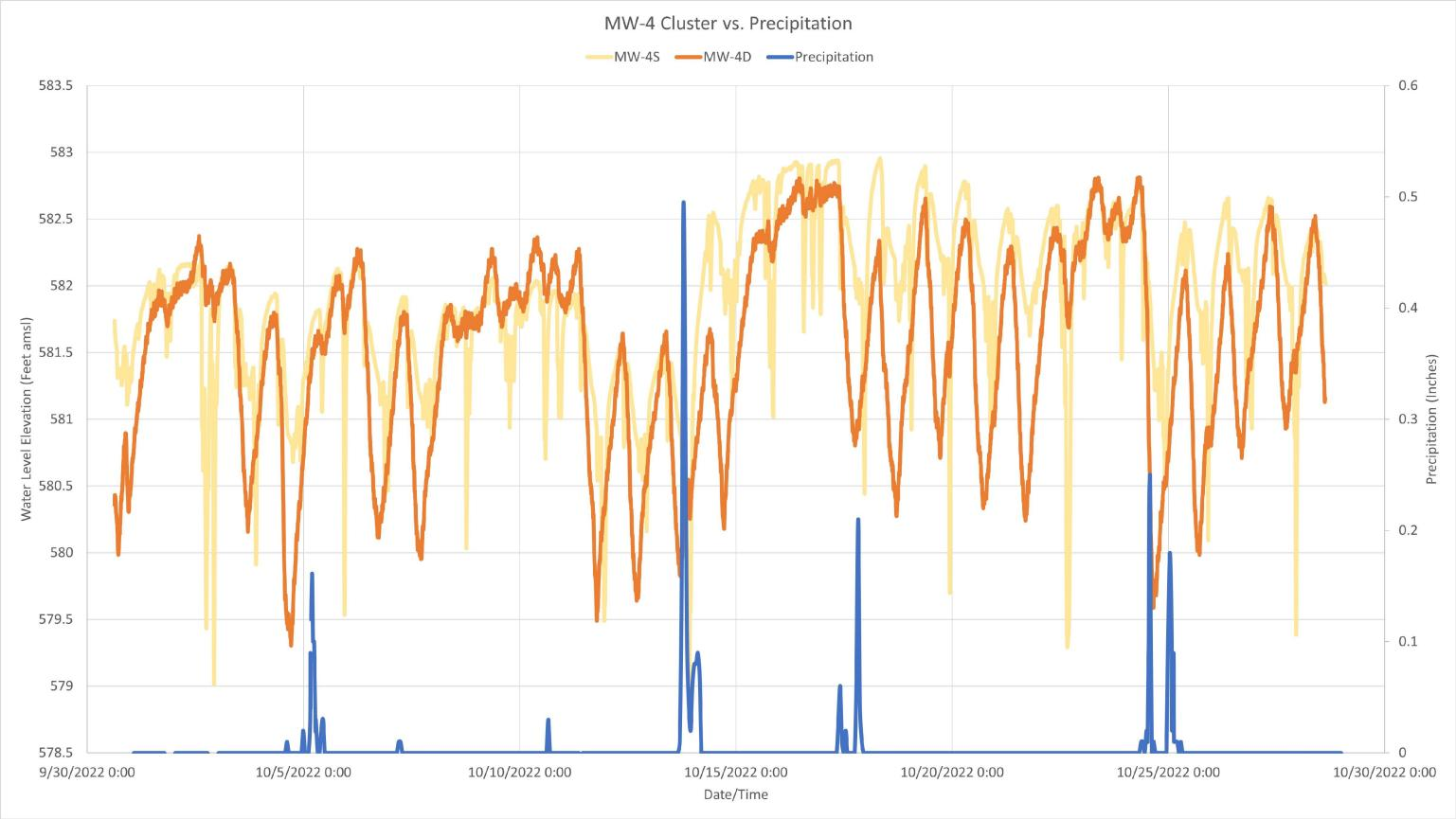












MW-5 Cluster vs. Precipitation MW-5S — MW-5I — MW-5D — Precipitation 591 0.6 590 0.5 589 0.4 Water Level Elevation (Feet amsl)

8

9

2

8

9 ် ယ Precipitation (Inches) 0.2 585 0.1 584 583

10/15/2022 0:00

Date/Time

10/20/2022 0:00

10/25/2022 0:00

10/30/2022 0:00

10/5/2022 0:00

10/10/2022 0:00

9/30/2022 0:00