Attachment 7

Sanborn Maps

Webster Block - BCP

75 Main Street Buffalo, NY 14203

Inquiry Number: 3419458.1 September 27, 2012

Certified Sanborn® Map Report



440 Wheelers Farms Road Milford, CT 06461 800.352.0050 www.edrnet.com

Certified Sanborn® Map Report

Site Name: Webster Block - BCP 75 Main Street Buffalo, NY 14203	Client Name: C & S Engineers, Inc. 90 Broadway Buffalo, NY 14203	EDR [®] Environmental Data Resources Inc
EDR Inquiry # 3419458.1	Contact: Cody Martin	

The complete Sanborn Library collection has been searched by EDR, and fire insurance maps covering the target property location provided by C & S Engineers, Inc. were identified for the years listed below. The certified Sanborn Library search results in this report can be authenticated by visiting www.edrnet.com/sanborn and entering the certification number. Only Environmental Data Resources Inc. (EDR) is authorized to grant rights for commercial reproduction of maps by Sanborn Library LLC, the copyright holder for the collection.

Certified Sanborn Results:

Site Name:	Webster Block - BCP
Address:	75 Main Street
City, State, Zip:	Buffalo, NY 14203
Cross Street:	
P.O. #	NA
Project:	Webster Block - BCP
Certification #	DC08-4C3A-BD68

Maps Provided:

Maps Provided:	The Sanborn Library includes more than 1.2 million
1986	Sanborn fire insurance maps, which track historical property usage in approximately 12,000 American
1981	cities and towns. Collections searched:
1951	
1925	Library of Congress
1899	University Publications of America
1889	EDR Private Collection

Limited Permission To Make Copies

C & S Engineers, Inc. (the client) is permitted to make up to THREE photocopies of this Sanborn Map transmittal and each fire insurance map accompanying this report solely for the limited use of its customer. No one other than the client is authorized to make copies. Upon request made directly to an EDR Account Executive, the client may be permitted to make a limited number of additional photocopies. This permission is conditioned upon compliance by the client, its customer and their agents with EDR's copyright policy; a copy of which is available upon request.

Disclaimer - Copyright and Trademark notice

This Report contains certain information obtained from a variety of public and other sources reasonably available to Environmental Data Resources, Inc. It cannot be concluded from this Report that coverage information for the target and surrounding properties does not exist from other sources. NO WARRANTY EXPRESSED OR IMPLIED, IS MADE WHATSOEVER IN CONNECTION WITH THIS REPORT. ENVIRONMENTAL DATA RESOURCES, INC. SPECIFICALLY DISCLAIMS THE MAKING OF ANY SUCH WARRANTIES, INCLUDING WITHOUT LIMITATION, MERCHANTABILITY OR FITNESS FOR A PARTICULAR USE OR PURPOSE. ALL RISK IS ASSUMED BY THE USER. IN NO EVENT SHALL ENVIRONMENTAL DATA RESOURCES, INC. BE LIABLE TO ANYONE, WHETHER ARISING OUT OF ERRORS OR OMISSIONS, NEGLIGENCE, ACCIDENT OR ANY OTHER CAUSE, FOR ANY LOSS OF DAMAGE, INCLUDING, WITHOUT LIMITATION, SPECIAL, INCIDENTAL CONSEQUENTIAL, OR EXEMPLARY DAMAGES. ANY LIABILITY ON THE PART OF ENVIRONMENTAL DATA RESOURCES, INC. IS STRICTLY LIMITED TO A REFUND OF THE AMOUNT PAID FOR THIS REPORT. Purchaser accepts this Report "AS IS". Any analyses, estimates, ratings, environmental risk levels or risk codes provided in this Report are provided for illustrative purposes only, and are not intended to provide, nor should they be interpreted as providing any facts regarding, or prediction or forecast of, any environmental risk for any property. Only a Phase I Environmental Site Assessment performed by an environmental professional can provide information regarding the environmental risk for any property. Additionally, the information provided in this Report is not to be construed as legal advice.

Copyright 2012 by Environmental Data Resources, Inc. All rights reserved. Reproduction in any media or format, in whole or in part, of any report or map of Environmental Data Resources, Inc., or its affiliates, is prohibited without prior written permission.

EDR and its logos (including Sanborn and Sanborn Map) are trademarks of Environmental Data Resources, Inc. or its affiliates. All other trademarks used herein are the property of their respective owners.

9/27/12

Sanborn® Library search results Certification # DC08-4C3A-BD68

The Sanborn Library LLC Since 1866™

Sanborn Sheet Thumbnails

This Certified Sanborn Map Report is based upon the following Sanborn Fire Insurance map sheets.



1986 Source Sheets







Volume 1, Sheet 1

Volume 1, Sheet 1

Volume 1, Sheet 6





Volume 1, Sheet 3



Volume 1, Sheet 6



Volume 1, Sheet xxxx



Volume 1, Sheet xxxx



Volume 1, Sheet xxxx

Volume 1, Sheet xxxx



Volume 1, Sheet 1


Volume 1, Sheet 1





Volume 1, Sheet 3

Volume 1, Sheet 3





Volume 1, Sheet 6

1899 Source Sheets









Volume 1, Sheet 2

Volume 2, Sheet 121

Volume 2, Sheet 123

Volume 1, Sheet 1



Volume 1, Sheet 2

Volume 1, Sheet 3


Volume 1, Sheet 20



Volume 1, Sheet 21



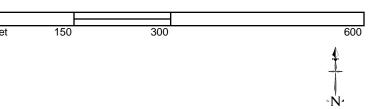
Volume 1, Sheet 21










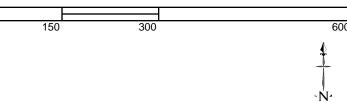


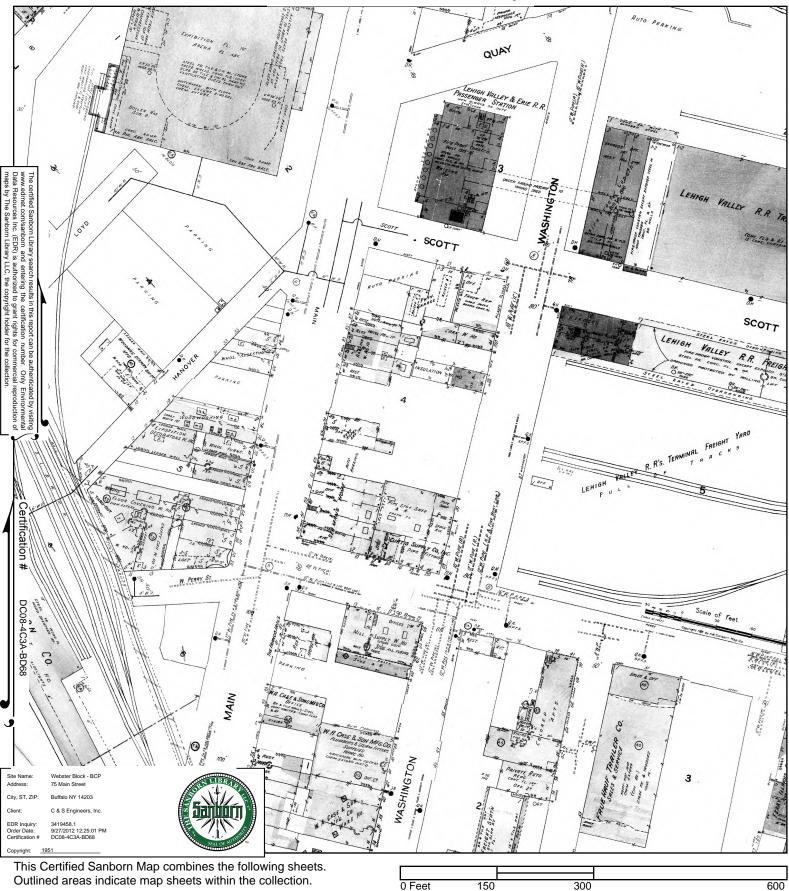














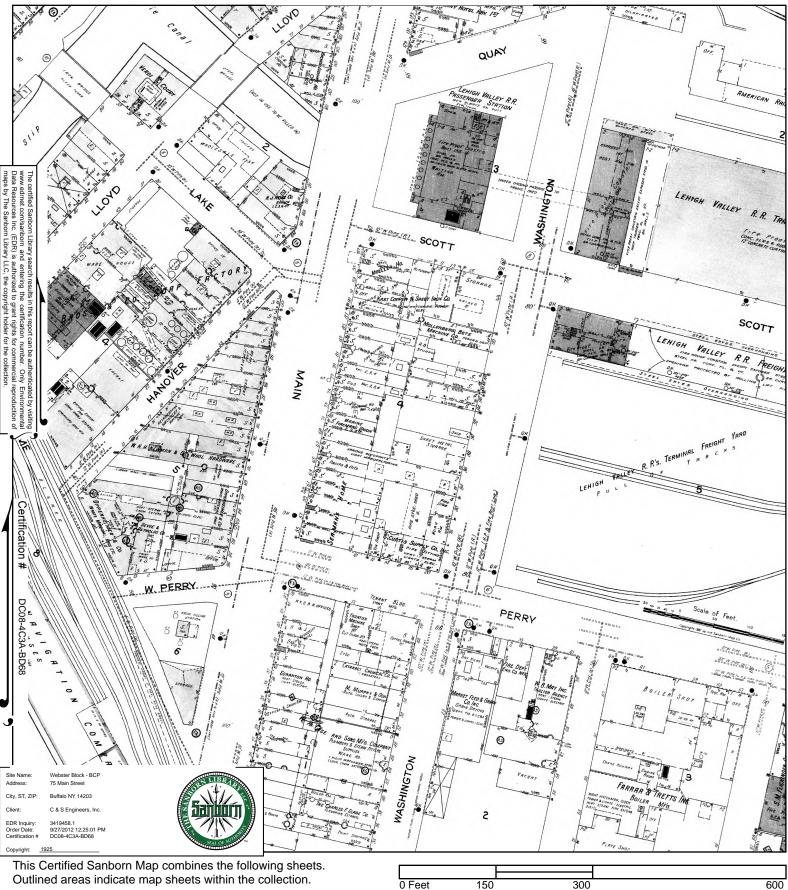


3

кхх

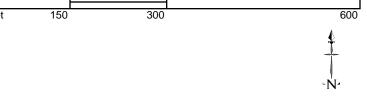
1







Volume 1, Sheet xxxx Volume 1, Sheet xxxx Volume 1, Sheet 1 Volume 1, Sheet 3 Volume 1, Sheet 6







Volume 2, Sheet 121 Volume 2, Sheet 123 Volume 1, Sheet 1 Volume 1, Sheet 2

