

South Buffalo Development, LLC February 19, 2008

Brownfield Cleanup Program Application – Buffalo Color Site Area E



NEW YORK STATE DEPARTMENT OF ENVIRONMENTAL CONSERVATION



DEPARTMENT USE ONLY

BROWNFIELD CLEANUP PROGRAM (BCP)

ECL ARTICLE 27 / TITLE 14

7/06			BCP SITE #:	
Section I. Requestor Information				
NAME South Buffalo Development L	LC			
ADDRESS 333 Ganson Street				
CITY/TOWN Buffalo, NY		ZIP CODE 142	03	
PHONE 716-856-3333	FAX 716-842-1785	5	E-MAIL jmwilliams@ontariospecialty.c	
NAME OF REQUESTOR'S REPRESENTATIVE	Jon M. Williams			
ADDRESS Same as Requestor				
CITY/TOWN Same as Requestor		ZIP CODE Sai	me as Requestor	
PHONE Same	FAX Same		E-MAIL Same	
NAME OF REQUESTOR'S CONSULTANT F	Pat Pontoriero, MACT	EC Engineering and C	onsulting	
ADDRESS Carnegie Office Park, Bui	lding 4, 700 North Be	ell Avenue, Suite 200		
CITY/TOWN Pittsburgh, PA		ZIP CODE 1510	06	
PHONE (412) 279-6661	FAX (412) 279-856	57	E-MAIL ppontoriero@mactec.com	
NAME OF REQUESTOR'S ATTORNEY Du	ke, Holzman, Yaege	r & Photiadis LLP		
ADDRESS 1800 Main Place Tower				
CITY/TOWN Buffalo, NY		ZIP CODE 142	02	
PHONE (716) 855-1111	FAX (716) 855-032	27	E-MAIL dukeholzman@dhyplaw.com	
THE REQUESTOR MUST CERTIFY THAT HE/SHE IS EITHER A PARTICIPANT OR VOLUNTEER IN ACCORDANCE WITH ECL § 27-1405 (1) BY CHECKING ONE OF THE BOXES BELOW:				
PARTICIPANT A requestor who either 1) was the owner of the site at the time of the disposal of hazardous waste or discharge of petroleum or 2) is otherwise a person responsible for the contamination, unless the liability arises solely as a result of ownership, operation of, or involvement with the site subsequent to the disposal of hazardous waste or discharge of petroleum. NOTE: By checking this box, the requestor certifies that he/she has exercised appropriate care with respect to the hazardous waste found at the facility by taking reasonable steps to: i) stop any continuing discharge; ii) prevent any threatened future release; and iii) prevent or limit human,environmental, or natural resource exposure to any previously released hazardous waste.				
Requestor Relationship to Property (check one): Previous Owner Current Owner ✓ Potential /Future Purchaser Other If requestor is not the site owner, requestor will have access to the property throughout the BCP project.				

Section II. Property Information Summary Sheet				
PROPERTY NAME: Buffalo Color Corporation Area E Site				
ADDRESS/LOCATION 85 Lee Street CITY/TOWN	N Buffalo, NY ZIP CODE 14210			
MUNICIPALITY(IF MORE THAN ONE, LIST ALL): City of Buffalo				
COUNTY Erie SITE SIZE (E (ACRES) 15.8			
LATITUDE (degrees/minutes/seconds) 42 ° 51 ' 59	LONGITUDE (degrees/minutes/seconds) 78 ° 50 ° 28 "			
HORIZONTAL COLLECTION METHOD: SURVEY GPS MAP	HORIZONTAL REFERENCE DATUM: NAD 1927			
FOR EACH PARCEL, FILL OUT THE FOLLOWING TAX MAP INFORMATION (i Parcel Address	(if more than three parcels, attach additional information) Parcel No. Section No. Block No. Lot No. Acreage			
See Attachment A				
Do the property boundaries correspond to tax map metes and boun				
If no, please attach a metes and bounds description of the prope	•			
2. Is the required property map attached to the application? (application)				
3. Is the property part of a designated En-zone pursuant to Tax Law § For more information go to: http://www.nylovesbiz.com/BrownFiel				
If yes, identify area (name) Census tract 4	ed_Redevelopmen/default.asp.			
50% \(\overline{\sqrt{100\%}} \) 100% of the site is in the En-zone (check one)				
PROPERTY DESCRIPTION NARRATIVE:				
The site is located on approximately 15.8 acres of land. The site has been used for the production of dyestuff and organic chemicals for more than one hundred years. Dyestuff production began in the late 1800s and continued until 2003, when operations ceased.				
List of Existing Easements (type here or attach information) Easement Holder De	Description			
None, except typical utility easements.				
Trene, except typical almy eacomemic				
Live CD				
List of Permits issued by the NYSDEC or USEPA Relating to the Property Issuing Agency Description	oposed Site (type here or attach information) Description			
No active permits.				
Initials of each Requestor:				

Section III. Current Site Owner	/Operator Information	Action with	HAY OF ENTS OF		
OWNER'S NAME (if different from requestor)	OWNER'S NAME (if different from requestor) Buffalo Color Corporation				
ADDRESS 100 Lee Street					
CITY/TOWN Buffalo, NY	ZIP CODE	14210			
PHONE (716) 827-4500	FAX	E-MAIL	a reconstructive and a second		
OPERATOR'S NAME (if different from requesto	or or owner) Same as Owner.				
ADDRESS					
CITY/TOWN	ZIP CODE				
PHONE	FAX	E-MAIL			
Section IV. Requestor Eligibilit	y Information (Please refer to ECI	L § 27-1407)			
If answering "yes" to any of the following	ng questions, please provide an explanation	as an attachment.			
1. Are any enforcement actions pending	g against the requestor regarding this site?		Yes V No		
2. Is the requestor subject to an existing	order relating to contamination at the site?		☐Yes Z No		
3. Is the requestor subject to an outstand	ling claim by the Spill Fund for this site?		☐ Yes ☑ No		
4. Has the requestor been determined to	have violated any provision of ECL Article	e 27?	☐Yes ☑ No		
5. Has the requestor previously been de	nied entry to the BCP?		☐ Yes Z No		
Has the requestor been found in a civ act involving contaminants?	il proceeding to have committed a negligen	t or intentionally tortious	Yes No		
7. Has the requestor been convicted of a theft, or offense against public admin	a criminal offense that involves a violent fel- histration?	ony, fraud, bribery, perjury	, Yes No		
-	d or concealed material facts or knowingly s	ubmitted or made use of a	Yes No		
9. Is the requestor an individual or entity	y of the type set forth in ECL 27-1407.8(f) te to act could be the basis for denial of a BC		Yes No		
Section V. Property Eligibility 1	Information (Please refer to ECL)	27-1405)	Carlos Assessment		
Is the property listed on the National I	Priorities List?		Yes No		
Is the property listed on the NYS Reg If yes, please provide: Site #	gistry of Inactive Hazardous Waste Disposal Class #	l Sites?	Yes No		
	der ECL Article 27, Title 9, other than an In EPA ID Numbe ssued: Permit expiration	er:	☐ Yes ☑ No		
	rder under navigation law Article 12 or ECL		☐Yes ☑ No		
5. Is the property subject to a state or fee If yes, please provide explanation as a	deral enforcement action related to hazardou an attachment.	is waste or petroleum?	☐Yes ☑ No		
Section VI. Project Description			· 基础在2007		
Please attach a description of the project	which includes the following components:				
Purpose and scope of the projectEstimated project schedule					
See Attachment B for Project deta	ils and estimated schedule.				

Section VII. Prope	rty's Environ	nmental History				
Environmental Rep A phase I environmental Rep Materials: Standard F environmental report	orts SEE "RE ntal site assessm Practice for Envi ts related to conf	studies/reports are available EMEDIAL INVESTIGAT nent report prepared in accironmental Site Assessmentaminants on or emanating ded, indicate whether it m	TON REPORT" (MAC cordance with ASTM E nts: Phase I Environmer g from the site.	TEC, 9/28/07) 1527 (American Soc ntal Site Assessment	ciety for Testing and Process), and all	
2. Sampling Data: Ind	icate known co	ntaminants and the med	lia which are known to	have been affected	•	
Contaminant Category	Soil	Groundwater	Surface Water	Sediment	Soil Gas	
Petroleum	X	X				
Chlorinated Solvents	X	X				
Other VOCs	×	X				
SVOCs	X	X				
Metals	T _X	X				
Pesticides						
PCBs Caulk						
Other* Asbestos						
*Please describe:						
	nants: Indicate	suspected contaminants	and the media which	mov have been affec	****	
Contaminant Category	Soil	Groundwater	Surface Water	Sediment	Soil Gas	
Petroleum			Surface acci	Seamon	5011 043	
Chlorinated Solvents						
Other VOCs						
SVOCs						
Metals	1					
Pesticides						
PCBs						
Other*						
*Please describe:			1			
	SUSPECTED SOU	URCES OF CONTAMINANTS	S:			
Above Ground Pipeline of Routine Industrial Operated Adjacent Property Coal Gas Manufacture Other:	tions	Lagoons or Ponds Dumping or Burial of Wastes Seepage Pit or Dry Well Industrial Accident	Underground Pipeline o	_	Spill or Discharge or Storage Containers olating	
5. INDICATE PAST LAND	5. INDICATE PAST LAND USES:					
Coal Gas Manufacturing Pipeline Other:	g Manufactu		-op Dry Cleaner Tannery	Salvage Yard Electroplating	□ Bulk Plant □ Unknown	
 6. Owners See Attachment C A list of previous owners with names, last known addresses and telephone numbers (describe requestor's relationship, if any, to each previous owner listed. If no relationship, put "none"). 7. Operators See Attachment D A list of previous operators with names, last known addresses and telephone number (describe requestor's relationship, if any, to each previous operator listed. If no relationship, put "none"). 						

Section VIII. Contact List Information

Please attach, at a minimum, the names and addresses of the following: SEE ATTACHMENT F FOR REQUIRED INFO.

- 1. The chief executive officer and zoning board chairperson of each county, city, town and village in which the property is located.
- 2. Residents, owners, and occupants of the property and properties adjacent to the property.
- 3. Local news media from which the community typically obtains information.
- 4. The public water supplier which services the area in which the property is located.
- 5. Any person who has requested to be placed on the contact list.
- 6. The administrator of any school or day care facility located on or near the property.
- 7. The location of a document repository for the project (e.g., local library). In addition, attach a copy of a letter sent to the repository acknowledging that it agrees to act as the document repository for the property.

Section IX. Land Use Factors (Please refer to ECL § 27-1415(3))				
Current Use: Residential Commercial Industrial Vacant Recreational (check all that apply)				
Intended Use: Unrestricted Residential Commercial Industrial				
Please check the appropriate box and provide an explanation as an attachment if appropriate. Provide a copy of classifications, comprehensive zoning plan designations, and/or current land use approvals.	the local zoning			
classifications, comprehensive zoning plan designations, and/or current faild use approvals.	Yes No			
1. Do current historical and/or recent development patterns support the proposed use? (See #12 below re: discussion of area land uses)				
2. Is the proposed use consistent with applicable zoning laws/maps?	\square			
3. Is the proposed use consistent with applicable comprehensive community master plans, local waterfront revitalization plans, designated Brownfield Opportunity Area plans, other adopted land use plans?				
4. Are there any Environmental Justice Concerns? (See §27-1415(3)(p)).				
5. Are there any federal or state land use designations relating to this site?				
6. Do the population growth patterns and projections support the proposed use?				
7. Is the property accessible to existing infrastructure?	\square			
8. Are there important cultural resources, including federal or state historic or heritage sites or Native American religious sites within ½ mile?				
9. Are there important federal, state or local natural resources, including waterways, wildlife refuges, wetlands, or critical habitats of endangered or threatened species within ½ mile?				
10. Are there floodplains within ½ mile?	\square			
11. Are there any institutional controls currently applicable to the property?	Yes			
12. Describe on attachment the proximity to real property currently used for residential use, and to urban, commercial, industrial, agricultural, and recreational areas. See Attachment E				
13. Describe on attachment the potential vulnerability of groundwater to contamination that might migrate from the property, including proximity to wellhead protection and groundwater recharge areas. See Attachment E				
14. Describe on attachment the geography and geology of the site. See Attachment E				

Statement of Certification and Signatures
(By requestor who is an individual)
I hereby affirm that information provided on this form and its attachments is true and complete to the best of my knowledge and belief. I am aware that any false statement made herein is punishable as a Class A misdemeanor pursuant to section 210.45 of the Penal Law.
Date: Print Name:
(By an requestor other than an individual) Manager (it) South Buffalo (it) South Buffalo (it) South Buffalo
I hereby affirm that I am (title) of Development LLC (entity); that I am authorized by that entity to make this application; that this application was prepared by me or under my supervision and direction; and that information provided on this form and its attachments is true and complete to the best of my knowledge and belief. I am aware that any false statement made herein is punishable as a Class A misdemeanor pursuant to Section 210.45 of the Penal Law. Date As Manager (title) of Development LLC (entity); that I am authorized by that entity to make this application; and that information provided on this form and its attachments is true and complete to the best of my knowledge and belief. I am aware that any false statement made herein is punishable as a Class A misdemeanor pursuant to Section 210.45 of the Penal Law. Date As Manager (title) of Development LLC (entity); that I am authorized by that entity to make this application; and that information provided on this form and its attachments is true and complete to the best of my knowledge and belief. I am aware that any false statement made herein is punishable as a Class A misdemeanor pursuant to Section 210.45 of the Penal Law. Date As Manager (title) of Development LLC (entity); that I am authorized by that entity to make this
SUBMITTAL INFORMATION:
Three (3) complete copies are required.
• Two (2) copies, one hard copy with original signatures and one electronic copy in Portable Document Format (PDF) on a CD or diskette, must be sent to:
Chief, Site Control Section New York State Department of Environmental Conservation Division of Environmental Remediation 625 Broadway Albany, NY 12233-7020
• One (1) hard copy must be sent to the DEC regional contact in the regional office covering the county in which the site is located. Please check our website for the address of our regional offices: http://www.dec.state.ny.us/website/der/index.html
FOR DEPARTMENT USE ONLY RCP SITE T&A CODE: LEAD OFFICE:



FEB 06 2009



LIST OF APPLICATION ATTACHMENTS

NYSDEC Brownfield Cleanup Program Application South Buffalo Development, LLC Buffalo Color Site – Area E Buffalo, NY

Attachment No.	Description
A	Property Information Summary
В	Project Description
C	List of Known Owners
D	List of Known Operators
E	Land Use Factors
F	Contact List Information
G	Tax Maps, Deed With Legal Description
Н	Site Location Map and Site Layout
I	Nearby Land-Use Map
J	Previous Remedial Investigation Report

ATTACHMENT A

PROPERTY INFORMATION SUMMARY

ATTACHMENT A

SECTION II. PROPERTY INFORMATION SUMMARY

TAX MAP INFORMATION:

AREA E

PARCEL ADDRESS	SECTION NUMBER	BLOCK NUMBER	LOT NUMBER	ACREAGE
85 Lee Street	122.12	1	9.11	8.73 Acres
339 Elk Street	122.12	1	9.13	0.10 Acres
427 Elk Street	122.12	1	12.1	4.52 Acres
Part of 5 Babcock Street	122.12	1	30	0.64 Acres
98 Maurice Street	122.12	1	31	1.81 Acres

Doc # 01-1707903.1

ATTACHMENT B

PROJECT DESCRIPTION

ATTACHMENT B

BUFFALO COLOR REDEVELOPMENT

South Buffalo Development LLC (SBD) proposes to redevelop the former Buffalo Color Corporation Property. SBD has viewed the property as three parcels (Areas A/B, Area C and Area E). Although we have envisioned distinctly different developments on each, the end uses mesh well and result in a total redevelopment that benefits both the community and its residents.

As a first step towards redevelopment of the site, SBD will demolish site structures to grade. All piping and vessels will be properly decontaminated and asbestos will be property abated. Demolition is expected to take approximately 18 months.

Where possible, existing slabs and foundations will be reused and planned structures will be built with "slab-on-grade" construction. We will work with Honeywell to ensure that the ultimate remedy for the site will support and mesh with the proposed redevelopment. This will enable the site to be put back into productive use in an efficient and cost effective manner that is protective of human health and the environment.

Following is a discussion of the intended development on each parcel:

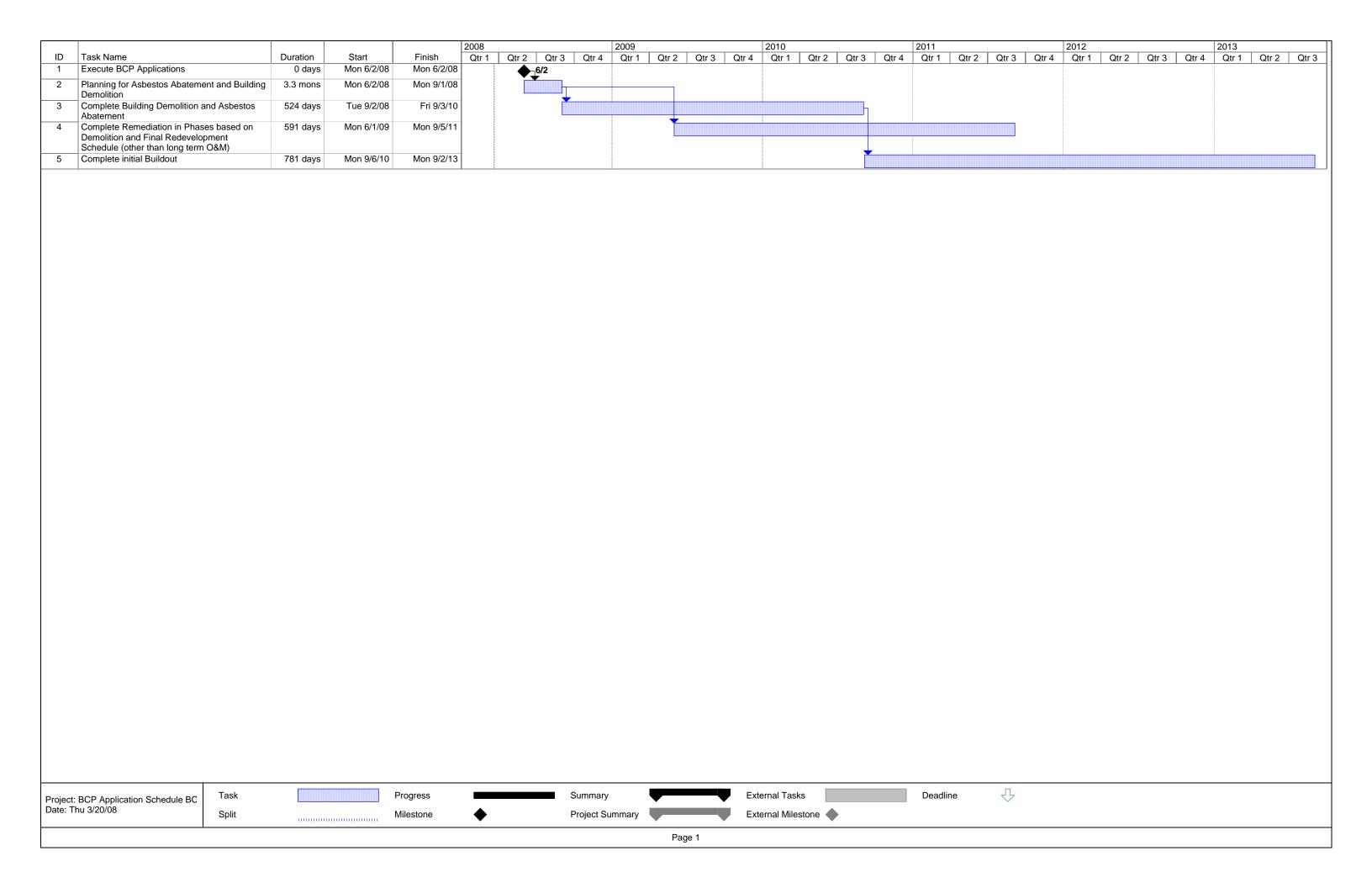
Areas A and B (South Park Avenue)

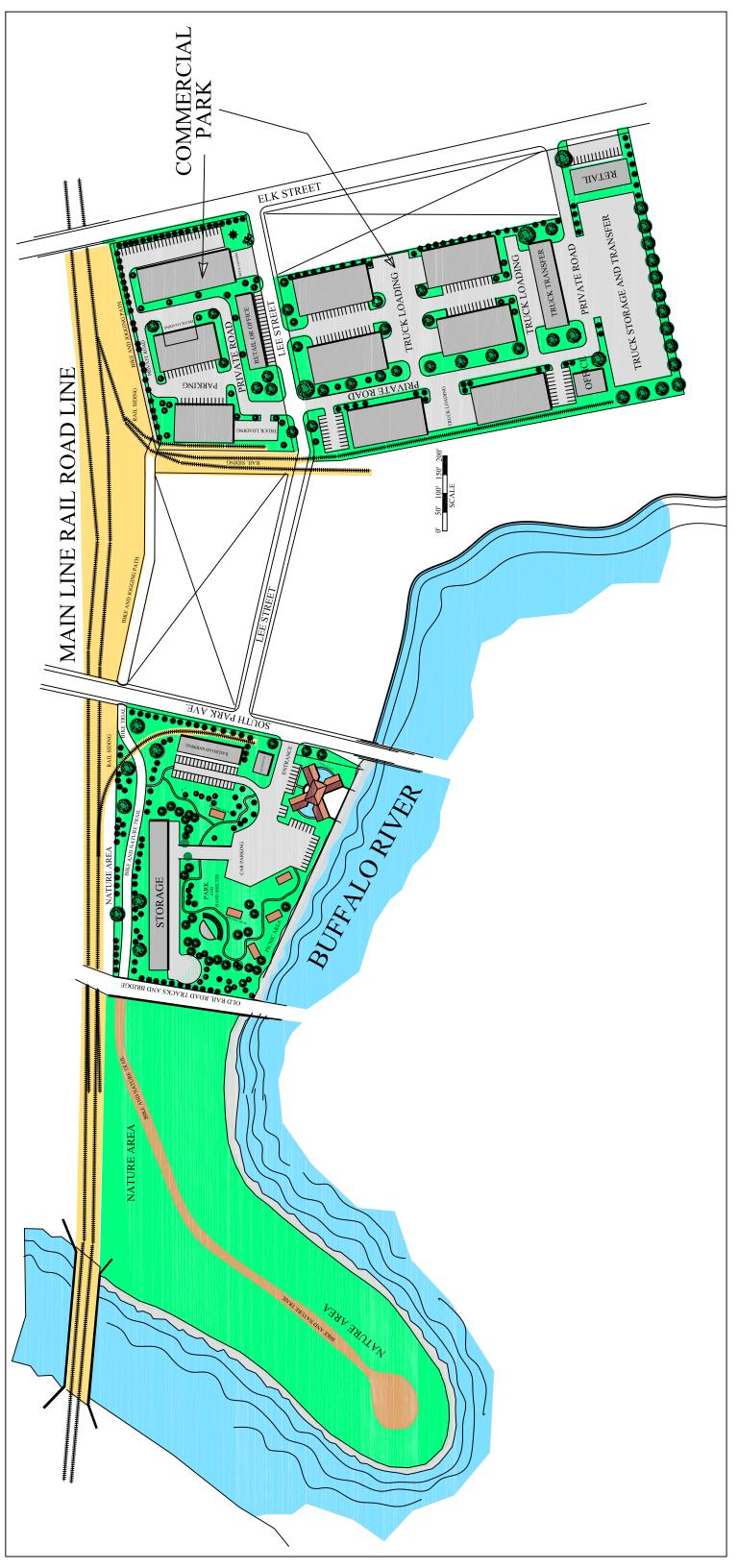
This property is contiguous to the Buffalo River and, as such, provides access to it and ultimately to Lake Erie. We are proposing an end use that would benefit both the community and recreational users. This property location is also very important; together, Areas A and B are a large link in the chain that will establish pedestrian access to the lake. The area of this recreational piece will be approximately 13.2 acres in total (Area A is approximately 10.02 acres in size and Area B is approximately 3.2 acres in size). Conceptual plans for Area A include picnic areas and a pavilion. Area B will be enhanced for use as community green space. The estimated start time for this phase is sixteen months after the completion of the demolition. An estimated project schedule is attached.

Areas C and E (Elk Street)

Equally important is our proposed redevelopment of Areas C and E. Development of these parcels will create jobs and revitalize the economics of the area. Construction on these parcels will likely begin first and will consist of a blend of non-residential structures. These parcels are approximately 21.8 acres in size and will contain build outs in excess of 500,000 square feet. The estimated construction start is 12-16 months after the start of demolition. An estimated project schedule is attached.

We have attached a conceptual drawing showing our vision of the redevelopment. Our phased redevelopment plan will be presented in detail in the Brownfields Cleanup Agreement. It is important to note that we have had substantive discussions with City, County, and state officials and everyone is excited about the impact that this redevelopment will have on the local community.





ATTACHMENT C

LIST OF KNOWN OWNERS

ATTACHMENT C

SECTION VII. PROPERTY'S ENVIRONMENTAL HISTORY

ITEM 6. LIST OF KNOWN OWNERS

DATE	OWNER	ADDRESS/PHONE # (most recent available address & phone #)	RELATIONSHIP TO REQUESTOR
1879 - 1917	Schoellkopf Aniline and Dye Company	Unknown	None
1917 – 9/9/1955	National Aniline Chemical Company	Unknown	None
9/9/1955 — 6/30/1977	Allied Chemical & Dye	100 Lee Street Buffalo, NY 14210	None
6/30/1977 - Present	Buffalo Color Corporation	100 Lee Street Buffalo, NY 14210 (716) 827-4500	None

Doc # 01-1707909.1

ATTACHMENT D

LIST OF KNOWN OPERATORS

ATTACHMENT D

SECTION VII. PROPERTY'S ENVIRONMENTAL HISTORY

ITEM 7. LIST OF KNOWN OPERATORS:

DATE	OPERATOR	ADDRESS/PHONE#	RELATIONSHIP
		(most recent available address &	TO REQUESTOR
		phone #)	
1879 -	Schoellkopf Aniline	Not Available	None
1917	and Dye Company		
1917 -	National Aniline	Not Available	None
1920	Chemical Company		
1920 -	Allied Chemical and	100 Lee Street	None
1977	Dye Corporation	Buffalo, NY 14210	
1977 -	Buffalo Color	100 Lee Street	None
2003	Corporation	Buffalo, NY 14210	
		(716) 827-4500	
2003 -	Not Applicable –	Not Applicable – Property Vacant	Not Applicable
Current	Property Vacant		

NOTE: Please also refer to Section VII, Item 6, "List of Known Owners".

Doc # 01-1707910.1

ATTACHMENT E

LAND USE FACTORS

ATTACHMENT E

SECTION IX. LAND USE FACTORS

ITEM 12.

The Property, located in an industrial area in the City of Buffalo, Erie County, New York, occupies approximately 15.80 acres along the south side of Elk Street and the east side of Lee Street. The area surrounding the Property is generally zoned for heavy industry and has been utilized for heavy industrial activity since the mid-1800s. Area C of the Buffalo Color Site and CSX railroad tracks are located to the west of the Property. Honeywell International is located to the north, and PVS Chemicals, Inc. is located to the south of the Property. One residential dwelling and vacant land formerly occupied by an Exxon Mobil refinery and bulk petroleum terminal are located to the east at the Property. Residential areas are located approximately 150 feet northeast of the Property across Elk Street and Orlando Street.

ITEM 13.

The subject property is situated regionally in the Lake Erie and Niagara River drainage basin. The subject property does not appear to have any open water bodies or surficial water bodies located on-site. Surface drainage appears to flow in a direction toward the lowest elevated points on-site and/or toward storm drains on-site.

Groundwater is found within two aquifers underlying the Property. The first aquifer, known as the Shallow Aquifer, is a saturated and unconfined system within the fill and sediments above glaciolacustine clay. The second aquifer is the Confined Aquifer and occurs within the Basal Tills and the weathered upper surface of the limestone bedrock. The groundwater in the Shallow Aquifer tends to flow towards the Buffalo River, but many utilities (sewer lines and process water lines) and other subsurface structures tend to influence the local groundwater flow.

ITEM 14.

The Property is located within the Erie-Ontario Lowland physiographic province of New York State. The Erie-Ontario Lowland is underlain by layers of sedimentary bedrock which are largely overlain with unconsolidated deposits. The bedrock consists mainly of shale, limestone and dolomite. The bedrock units are comprised of fine-grained sediments deposited in seas during the Silurian and Devonian Periods, and are bedded or layered. The Onondaga Limesonte is the uppermost bedrock unit at the Property. The limestone is typically heavily jointed and exhibits a high degree of secondary porosity. The unconsolidated deposits overlying the bedrock in the vicinity of the Property are mostly glacial deposits consisting of glacial till, which is a

nonsorted mixture of clay, silt, sand and stones deposited directly from the lake sheet; lake deposits, which are bedded clay, silt, and sand that settled out in lakes fed by the melting ice; and sand and gravel deposits associated with glacial streams. The unconsolidated deposits generally are less than 50 feet thick in the vicinity of the Property, excluding fill materials. Fill material that is mostly comprised of clay, silt, crushed stone, brick and miscellaneous building demolition debris is found over most of the surface of the Property. The thickness of the fill layer ranges from 0 to 20 feet, and the maximum thickness of the fill layer occurs near the Buffalo River.

Doc # 01-1708316.1

ATTACHMENT F

CONTACT LIST INFORMATION

ITEM 1. The Chief Executive Officer and Zoning Board Chairperson of Each County, City, Town and Village in Which the Property is Located.

TITLE	NAME & ADDRESS	PHONE NUMBER
City of Buffalo Mayor	Byron Brown City Hall 65 Niagara Square Buffalo, NY 14202	(716) 851-4841
City of Buffalo Planning Board Executive Director	Timothy E. Wanamaker Office of Strategic Planning 920 City Hall Buffalo, NY 14202	(716) 851-5035
City of Buffalo Zoning Board of Appeals Chairman	James Lewis III Room 901, City Hall Buffalo, NY 14202	(716) 851-5201
City of Buffalo Dept. of Economic Development, Permit & Inspection Services Commissioner	Richard M. Tobe 324 City Hall Buffalo, NY 14202	(716) 851-4972
Erie County Executive	Christopher C. Collins Edward A. Rath County Office Building 95 Franklin Street Buffalo, NY 14202	(716) 858-8500
Deputy Commissioner for Planning and Economic Development	Andrew M. Eszak, AICP Edward A. Rath County Office Building 95 Franklin Street, 10th Floor Buffalo, NY 14202	(716) 858-6716

Deputy Commissioner for Environmental Compliance Services	Michael Raab Edward A. Rath County Office Building 95 Franklin Street, 10th Floor Buffalo, NY 14202	(716) 858-6370
---	---	----------------

Doc # 01-1703161.1

ITEM 2. Residents, Owners and Occupants of the Property and Properties Adjacent to the Property

PROPERTY	OWNER(S)	OCCUPANT
CUDIECT PROPERTY		
SUBJECT PROPERTY 85 Lee Street Buffalo, NY	Buffalo Color Corp. P.O. Box 7027 Buffalo, NY 14240 Park-Lee LLC	Vacant
	1669 Hertel Avenue Buffalo, NY 14216	
NORTH 340 Elk Street Buffalo, NY	Allied Chemical & Dye Corp. P.O. Box 1057 Morristown, NJ 07962	Honeywell Buffalo Research Laboratory (716) 827-6200
EAST 343 Elk Street Buffalo, NY	Elk-Lee LLC 1669 Hertel Avenue Buffalo, NY 14216	Formerly owned and occupied by Buffalo Color Corp. – Vacant
449 Elk Street Buffalo, NY	Carlton McPherson 61 Orlando Street Buffalo, NY 14210	Vacant
61 Orlando Stree Buffalo, NY	Carlton McPherson 61 Orlando Street Buffalo, NY 14210	Residential One-family dwelling
55 – 59 Orlando Street Buffalo, NY	One Babcock Street, Inc. 1 Babcock Street Buffalo, NY 14210	Vacant
122 Prenatt Street Buffalo, NY	City of Buffalo Division of Real Estate 901 City Hall Buffalo, NY 14202	Vacant

SOUTH 55 Lee Street Buffalo, NY	PVS Chemicals, Inc. 10900 Harper Avenue Detroit, MI 48213	PVS Chemicals, Inc. (716) 825-5762
WEST 229 Elk Street Buffalo, NY	Buffalo Color Corp. P.O. Box 7027 Buffalo, NY 14240	Buffalo Color Corp. Area C
15 South Park Avenue Buffalo, NY	Norfolk Southern Corp. 110 Franklin Road SE Box 28 Roanoke, VA 24042	Conrail Railroad

Doc # 01-1707911.1

ITEM 3. Local News Media from Which the Community Typically Obtains Information.

LOCAL NEWS MEDIA	ADDRESS
Buffalo News	One News Plaza Buffalo, NY 14240 (716) 849-3434
WGRZ-TV	259 Delaware Avenue Buffalo, NY 14202 (716) 849-2222
WIVB-TV	2077 Elmwood Avenue Buffalo, NY 14207 (716) 874-4410
WKBW-TV	7 Broadcast Plaza Buffalo, NY 14202 (716) 845-6100

Doc # 01-1703164.1

ITEM 4. Public Water Supplier:

City of Buffalo Division of Water City Hall 65 Niagara Square Buffalo, NY 14202 (716) 852-0197

Doc # 01-1703165.1

ITEM 5. Any Person who has Requested to be Placed on the Contact List:

None to date.

Doc # 01-1703936.1

ITEM 6. Schools / Day Care Facilities Located On or Near Property:

THERE ARE NO KNOWN SCHOOLS OR DAY CARE FACILITIES LOCATED ON OR NEAR THE PROPERTY.

Doc # 01-1704079.1

ITEM 7. Document Repository:

Buffalo & Erie County Public Library 1 Lafayette Square Buffalo, NY 14203

Mary Jean Jakubowski, Chief Operating Officer

Phone: (716) 858-8900 Fax: (716) 858-7306

Doc # 01-1703941.1



Mr. Bruce Weymouth
Buffalo & Erie County Public Library
1 Lafayette Square
Buffalo, NY 14203

February 19, 2008

Re: Public Document Repository

South Buffalo Development, LLC

Buffalo Color Areas ABCE - Brownfield Cleanup Program Applications

Dear Mr. Weymouth:

Thank you for agreeing to allow the Buffalo & Erie County Public Library to act as the document repository for the above-referenced sites. A set of documents for public review will be placed in the repository over the next several months.

Please contact me if you have any questions or require additional information.

Very truly yours,

Phillips Lytle LLP

By

Michael C. Murphy

mcm2

Doc # 01-1722588.1

Michael C. Murphy
Direct 716 504 5748 mmurphy@phillipslytle.com

ATTORNEYS AT LAW

ATTACHMENT G

TAX MAPS, DEED WITH LEGAL DESCRIPTION





THIS INDENTURE, made the 24th day of June
nineteen hundred and seventy-seven, between ALLIED CHEMICAL
CORPORATION, a New York corporation having its principal
office at Columbia Road and Park Avenue, Morris Township,
New Jersey, party of the first part; and BUFFALO COLOR CORPORATION, a Delaware corporation having a place of business
at 340 Elk Street , Buffalo, New York,
party of the second part.

WITHESSETH

THAT the party of the first part, in consideration of TEN (\$10.00) DOLLARS and other good and valuable consideration paid by the party of the second part, does hereby grant and release unto the party of the second part, the successors and assigns of the party of the second part forever,

ALL those certain plots, pieces or tracts of land, with the buildings and improvements thereon erected, situate, lying and being in the City of Buffalo, County of Eric and State of New York, more particularly described in Exhibit A attached hereto and made a part hereof.

TOGETHER WITH a permanent, non-exclusive easement for the benefit of Tract F. 25.91 feet in width contiguous to and extending the length of the eastern-most line of Tract F, for the purpose of installing, maintaining, replacing and removing utility lines to service Tract F. All costs of installation, repairs, maintenance or removal of such utilities shall be at the sole cost and expense of Grantee, and Grantee shall indemnify and hold Grantor, its successors and assigns, harmless from and against any and all claims by any person



uei 8524 auf 441

unit 8524 not 442 - 2 -

arising out of Grantee's exercise of any rights herein granted.

Grantee shall exercise the rights granted hereby only in such manner as to not unreasonably interfere with the operations or rights of Grantor or others in the easement area, and shall promptly restors the surface of the easement area

and shall promptly restore the surface of the easement area to its condition previous to the exercise of any such rights upon completion of their exercise.

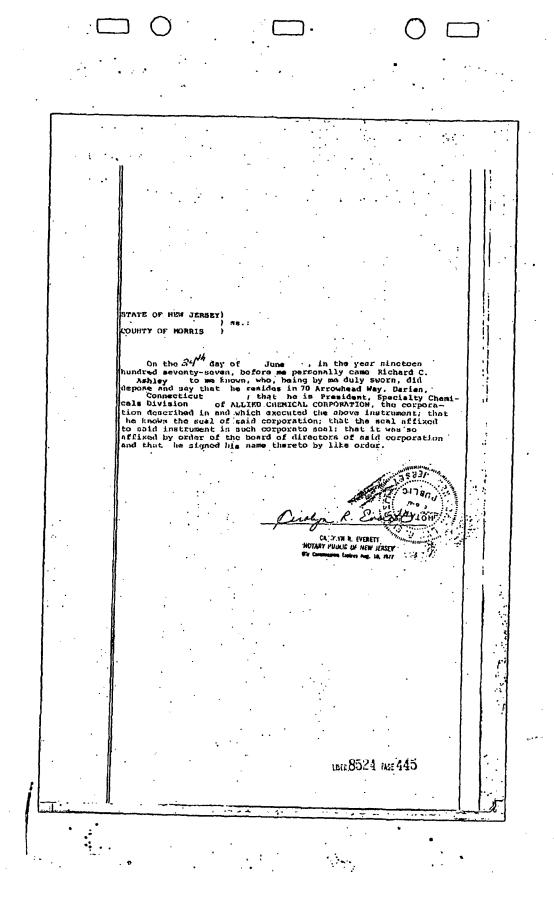
RESERVING TO THE GRANTOR, its successors and assigns, a permanent easement 10 feet in width over, under, upon and across Tract P, as shown on the drawing attached hereto and marked "Schedule B" for the maintenance, repair and replacement of sewer lines between Blk Street and lands retained by Grantor, together with reasonable rights of ingress and egress across lands of Grantee necessary for the exercise of the rights reserved herein.

ALSO RESERVING to the Grantor, its successors and assigns an easement over, under, upon and across that portion of Tract E described as follows:

BEGINNING at the point of intersection of the northerly line of former Prenatt Street with the easterly line of former Maurice Street and running thence northerly along the easterly line of former Maurice Street a distance of 144.0 feet to a point, and running thence westerly at right angles to the line of former Maurice Street a distance of 25.0 feet to a point, and running thence, southerly on a course parallel to the side line of former Maurice Street a distance of 164.0 feet to the lands of Buffalo Creek Railroad, and running thence easterly slong land of Buffalo Creek Railroad and parallel to the second course a distance of 25.0 feet to a point and running thence, northerly and perallel to the third course herein, a distance of 20.0 feet to the point and place of BEGINNING.

For the purpose of constructing, operating and maintaining a pipebridge, effluent line and monitoring facilities, together with reasonable rights of ingress and agress to the easement area through the bad of former Maurice Street from Elk Street. Grantor shall indemnify and hold Grantes harmless from and against any and all claims arising out of Grantor's exercise of the rights herein reserved. This conveyance is subject to: Easoment Agreement between Grantor and the City of Buffalo recorded in Liber 6930 of Deeds at Page 220, amended in Liber of Deeds 7309 at Page 393 and in Liber of Deeds 7309 at Page 489, affecting Tracts A, B, C, D and G. Rights reserved to the Erie Railroad Company and the Lehigh Valley Railroad Company in deed recorded in Liber 4272 of Deeds at Page 527, affecting Tract D. (b) Conditions, obligations and reservations with respect to right of way as set forth in Liber 1454 of Deeds at Page 106, affecting Tract D. Rights of the City of Buffalo with respect to utilities in, above and below surface of former Maurice Street, affecting Tract E. (a) -Easement granted to Niagara-Nohawk Power Corporation recorded in Liber of Deeds 7724 at Page 149, affecting Tract E. Easement granted to Onondaga County Industrial Development Agency recorded in Liber 8239 at Page 351, affecting Tract E. Grantor represents that this easement was created in error, it having been the intention of Grantor and the Davelopment Agency to create an easement on other lands of Grantor south of Tract E. Grantor represents and warrants to Grantes that it shall take reasonable efforts to secure the discharge or release of the above-mentioned easement by the Onondaga County Industrial Development Agency, and that if successful, Grantor will, at its cost and expense, record the instrument of discharge or release. Rights of ingress and egress granted to Suffalo Creek Railroad by unrecorded easement dated January 30, 1956 effecting Tract G. (a) (h) Possible encroachments by City of Buffalo by virtue of viaducts and retaining walls as shown. on surveys of Rey L. Sonnenberger, Land Surveyor, dated December 31, 1976 and April 5, 1977, affecting Tracts B, C and E. Lien of 1977-1978 city taxes not yet due and payable. unii 8524 inii 443

. LEES 8524 INS 444 TOGETHER with all right, title and interest, if any, of the party of the first part in and to any streats and roads thereof; TOGETHER with the appurtenances and all the estate and rights of the party of the first part in and to said premises; TO HAVE AND TO HOLD the premises herein granted unto the party of the second part, the heirs or successors and assigns of the party of the second part forever. AND the party of the first part covenants that the party of the first part has not done or suffered anything whereby the said premises have been encumbered in any way whatever, except as aforesaid. AND the party of the first part, in compliance with Section 13 of the Lien Law, covenants that the party of the first part will receive the consideration for this conveyance and will hold the right to receive such consideration as a trust fund to be applied first for the purpose of paying the cost of the improvement and will apply the same first to the payment of the cost of the improvement before using any part of the total of the same for any other purpose. The word "party" shall be construed as if it read "parties" whenever the sense of this indenture so requires. IN WITNESS WHEREOF, the party of the first part has duly executed this deed the day and year first above written.



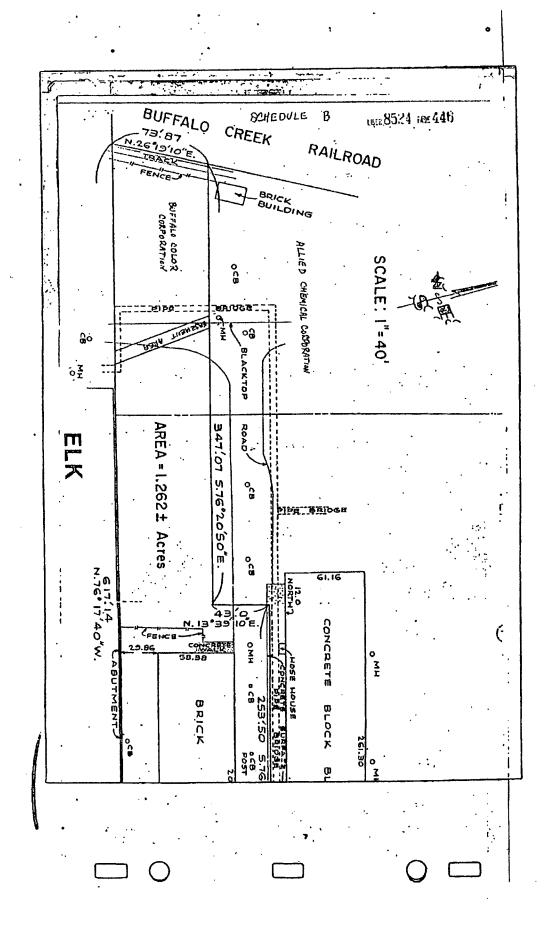


EXHIBIT A TO Purchase Agreement between ALLIED CHEMICAL CORPORATION and BUFFALO COLOR CORPORATION Containing a Description of Real Property to be Conveyed by ALLIED CHEMICAL CORPORATION to BUFFALO COLOR CORPORATION Together With a Listing of Liens, Encumbrances and Other Matters Affecting Title Thereto. UEEE 8524 FASE 447

UNIT 8524 INSE 448

Tract A

ALL THAT TRACT OR PARCEL OF LAND, situate in the City of Buffalo, County of Erie and State of New York, being part of Lots Nos. 177 and 178, Township 10, Range 8 of the Buffalo Creek Reservation and part of The Bed of The Buffalo River, bounded and described as follows:

BEGINNING at the intersection of the goutherly line of South Park Avenue with the easterly line of lands of Buffalo Creek Railroad; thence south 51° 04′ 00° East and along the southerly line of South Park Avenue, 693.64 feet; thence south 41° 22′ 10° East, 50.02 feet to the Buffalo River Improvement Channel; thence south 56° 17′ 30° West and along said Channel, 107.28 feet; thence south 49° 51′ 37° West and still along said Channel, 653.75 feet; thence south 35° 01′ 00° West and still along said Channel, 1.75 feet to the northerly line of lands of Brie Lackawanna Railroad; thence north 54° 54′ 48° West and long the northerly line of lands of Brie Lackawanna Railroad; thence north 54° 54′ 48° West and long the northerly line of lands of Brie Lackawanna Railroad; thence north 54° 54′ 48° West and long the northerly line of lands of Brie Lackawanna Railroad, 412.84′ feet to the lands of Buffalo Creek Railroad, thence north 26° 20° 52° East and along the lands of Buffalo Creek Railroad, 223.63 feet; thence south 51° 04′ 00° East, 2.05 feet; thence north 26° 20° 52° east and along the lands of Buffalo Creek Railroad, 574.81 feet to the point or place of beginning.

Tract B

Parcel 1

ALL THAT TRACT OR PARCEL OF LAND, situate in the City of Buffslo, County of Erie and State of New York, being part of Lot No. 135. Township 10, Range 8 of the Buffslo Creek Reservation, bounded and described as follows, to-wit:

BEGINNING at the point of intersection of the southwesterly line of Prenatt Street with the northwesterly line of Lee Street; running thence southwesterly end along the northwesterly line of Lee Street 707.31 feet to the northwesterly line of Abbott Road; thence northwesterly along the northeasterly line of Abbott Road; 158 feet to the northwesterly line of Lot No. 135; running thence northeasterly and along the northwesterly line of Lot No. 135, 674.31 feet to the southwesterly line of Prenatt Street thence southwesterly along the southwesterly line of Prenatt Street 161.72 feet to the northwesterly line of Lee Street, at the point or place of beginning.

Parcel 2

ALL THAT OTHER CERTAIN PIECE OR PARCEL OF LAND, situate. lying and being in the City of Buffalo, County of Erie and State of New York, being a part of Lot No. 136, in Township 10. Range 8 of Lovejoy and Emslie's survey of a part of the Buffalo Creek Indian Reservation, bounded and described as follows:

BEGINNING at the intersection of the easterly line of said tot No. 136 with the southerly line of Prenatt

Street, said intersection being 334.65 feet easterly, mea-sured along said southerly line of Prenett Street, from the easterly line of the Buffalo Creek Reilroad Company's right-of-way; thence southerly along said easterly line of Lot No. 136 to the northerly line of Abbott Road; thence westerly, along said northerly line of said Abbott Road, 190 feet to a point; thence northerly, on a line parallel to the easterly line of Lot No. 136, 400 feet to a point; thence northeasterly, on a line deflecting to the right from the line last described, north 73° 35' East; 330.88 feet to the place of beginning. place of beginning. Parcel 3 ALL THAT TRACT OR PARCEL OF LAND, situate in the City of Buffelo, County of Eris and State of New York being parts of Lots Nos. 136 and 139, Township 10, Range 8 of the Buffelo Creek Reservation and further bounded and described BEGINNING at a point in the south line of former Prenatt Street 161.72 feet westerly from the intersection of the south line of former Prenatt Street with the west line of Lee Street; thence westerly along the south line of former Prenatt Street 255.44 feet; thence southerly along a line making an angle of 89° 37' in the southeast quadrant with the last described line 233.71 feet; thence northeasterly in a straight line 345.06 feet to the point of beginning. ginning. Tract C Parcel 1 ALL THAT TRACT OR PARCEL OF LAND, situate in the City of Buffelo, County of Erie and State of New York, being part of Lots Nos. 134 and 137, Township 10, Range B of the Buffelo Creek Reservation, bounded and described as follows: BUITALO Creek RESERVATION, bounded and described as follows:

BEGINNING at the point of intersection of the

Southerly line of Elk Street with the westerly line of Lee

Street; thence southerly along the westerly line of Lee

Street, 709.59 feet more or less to the northerly line of

Prenatt Street; thence westerly slong the northerly line of

Pranatt Street; 274.39 feet to the northeasterly line of

lands conveyed to Buffalo Creek Railroad Company by Deed

recorded in Liber 1364 of Deeds at page 538; thence north
westerly along the northeasterly line of lands so conveyed

to Buffalo Creek Railroad Company be deed aforesaid, 235.91

feet to lands conveyed to said Buffalo Creek Railroad

Company by deed recorded in Liber 250 of Deeds at page 319;

thence northerly along said line of Buffalo Creek Railroad

Company's land as conveyed by Deed recorded in Liber 250 of

Deeds at page 319, 299, 31 feet; thence north 26* 34* 36*

East, 156.99 feet to the southerly line of Elk Street; thence

easterly along the southerly line of Elk Street; thence

easterly along the southerly line of Elk Street; thence

easterly along the southerly line of Elk Street. LESTE 8521 FASE 449

UNIT 8524 AME 450

40

Parcel II

ALSO ALL THAT TRACT OR PARCEL OF LAND, situate in the City of Buffalo, County of Erie and State of New York, being part of Lot No. 137, Township 10, Range 8 of the Buffalo Creek Reservation and further bounded and described as follows:

÷.

BEGINNING at a point in the north line of former Prenatt Street 274.39 feet westerly from the intersection of the north line of former Prenatt Street with the west line of Lee Street; thence westerly (Pirst Course) along the north line of former Prenatt Street 5 feet; thence northwesterly (Second Course) along a line curving to the right having a radium of 130 feet a distance of 227.77 feet to a point in the west line of Lot No. 137 distant 155.13 feet northerly from the intersection of the west line of Lot No. 137 with the north line of former Prenatt Street; thence northerly along the west line of Lot No. 137, 10.87 feet; thence southeasterly in a straight line 235.91 feet to the point of beginning.

Parcel III

ALSO ALL THAT TRACT OR PARCEL OF LAND, situate in the City of Buffalo, County of Erie and State of New York, being part of Lot No. 137, Township 10, Range 8 of the Buffalo Creek Reservation and further bounded and described as follows:

BEGINNING in the north line of former Prenatt Street 324.45 feet westerly from the intersection of the north line of former Prenatt Street with the west line of Lee Street; thence northwesterly along a line curving to the right having a radius of 350 feet concentric with and 20 feet southwesterly measured radially from the second course of Percel II above, a distance of 142.17 feet to the west line of Lot No. 137; thence southerly along the west line of Lot No. 137 with the north line of former Prenatt Street; thence easterly along the north line of former Prenatt Street 84.94 feet to the point of beginning.

Tract D

ALL THAT TRACT OR PARCEL OF LAND, situate in the City of Buffelo, County of Brie and State of New York, being part of Lot No. 178 Township 10, Range 8 of the Buffelo Creek Reservation and part of the bed of the Buffelo Creek bounded and described as follows:

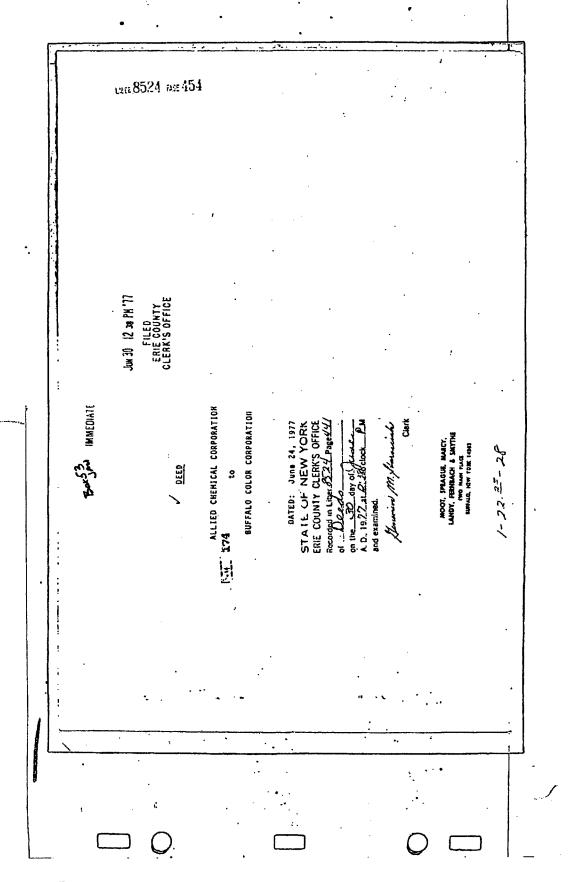
BOUNDED northerly by the south line of lands conveyed to The New York Lackawanna and Western Railway Company by Deeds recorded in Brie County Clerk's Office in Liber 1416 and 1417 and 1454 of Deeds at pages 531, 540 and 106 respectively; on the northwest by the northwesterly line of lands conveyed to Allied Chemical & Dye Corporation by Deed recorded in Eric County Clerk's Office in Liber 4272 of Deeds at page 527; on the west, south and east by the lands of the Buffalo River Improvement Channel.

. . .

TOGETHER with a Right of Way for roadway over the following described premises: BEGINNING at a point in the north line of lands conveyed by Deed recorded in Liber 1454 of Deeds at page 106, distant 10.5 feet easterly measured at right angles from the westerly line thereof; thence easterly along said northerly line, 10.35 feet to its intersection with a line drawn parallel with the easterly line of lands conveyed by Deed recorded in Liber 1454 of Deeds at page 106 and distant 9.5 feet westerly therefrom measured at right angles; thence southerly along a line drawn parallel with said easterly line, 136.59 feet to the southerly line of the lands conveyed by Deed recorded in Liber 1454 of Deeds at page 106; thence westerly along said southerly line 30.35 feet to a line drawn parallel with said westerly line of the lands conveyed by Deed recorded in Liber 1454 of Deeds at page 106; thence westerly along said southerly line 30 to the lands conveyed by Deed recorded in Liber 1454 of Deeds at page 106 through the place of beginning; thence northerly along last mentioned parallel line 136.59 feet to the place of beginning. ALSO ALL THAT TRACE OR PARCEL OF LAND, situate in the City of Buffalo, County of Eria and State of New York, being part of Lot No. 178, Township 10; Range 8 of the Buffalo Creek Reservation, bounded and described as Collows: BEGINNING at the intersection of the southeast line of land conveyed to The Buffalo Creek Railroad Company by deed recorded in Eric County Clerk's Office in Liber 294 of Deeds at page 62 with the northeast channel line of the Buffalo River Improvement, said channel line being parallel with and 128 feet northeast, measured at right angles, from the monumented Base Line for said Improvement; thence northeasterly along said southeast line of land conveyed to The Buffalo Creek Railroad Company 908.54 feet to a point in a prolongation northwesterly of the southwesterly face of a concrete pier supporting the overhead tracks of the Delaware, Lackawanna & Western Railroad Company; thence northwesterly at right angles 18 feet; thence southwesterly parallel with the aforementioned southeast line of The Buffalo Creek Railroad Company 895.94 feet to the aforementloned northeast channel line of the Buffalo River Improvement; thence southeasterly along the said channel line 21.97 feet to the place of beginning. ALL THAT TRACT OR PARCEL OF LAND, situate in the City of Buffalo; County of Erie and State of New York, being part of Lots Nos. 133, 195 and 196 of the Buffalo Creek Reservation, and more particularly bounded and described as follows: BEGINNING at the intersection of the easterly line of Lee Street with the northerly line of former Prenatt Street; thence North 13° 38° 00° East and along the easterly line of Lee Street, 722.93 feet to the southerly line of Elk Street; thence South 76° 17° 40° East and along the un 8524 au 451

uni 8524 me 452 southerly line of Elk Street, 1091.47 feet to the westerly line of Orlando Street; thence south 13° 38' 00" west and along the westerly line of Orlando Street, 757 feet to the northerly line of former Prenatt Street; thence North 76° 17' 40" West and along the northerly line of former Prenatt Street, 938.50 feet to an angle therein; thence North 63° 44' 30" west and still along the northerly line of Prenatt Street, 29.60 feet; thence North 26° 15' 30" East, 30 feet; thence North 63° 44' 30" West, 96.69 feet; thence South 26° 15' 30" Nest, 30 feet to the northerly line of Prenatt Street; thence North 63° 44' 30" West and along the northerly line of Prenatt Street; thence North 63° 44' 30" West and along the northerly line of Prenatt Street, 30.47 feet to the point or place of beginning. ALL THAT TRACT OR PARCEL OF LAND, situate in the City of Buffalo. County of Erie and State of New York, being part of Lots Nos. 84 and 88, Township 10, Range 8 of the Buffalo Creek Reservation, and bounded and described as BEGINNING at a point in the northerly line of Elk Street distant 108.42 feet westerly from the intersection of the northerly line of Elk Street with the westerly line of Peabody Street; thence north 76° 17' 40° west and along the northerly line of Elk Street, 617.14 feet to the Buffslo Creek Railroad lands; thence north 26° 19' 10° east and along the Buffslo Creek Railroad lands, 73.87 feet; thence south 76° 20' 50° east, 347.07 feet; thence north 13° 38' 10° east, 43 feet; thence south 76° 20' 50° east, 253.50 feet; thence south 13° 28' 10° west, 115.65 feet to the point or place of beginning. ALL THAT TRACT OR PARCEL OF LAWD, situate in the City of Buffalo. County of Erie and State of New York, being part of Lots Nos. 193-197 inclusive, and Lots Nos. 193-197 inclusive of the Buffalo Creek Reservation designated as that part of Prenatt Street, as a 66 foot street, running west from Babcock Street to lands conveyed to Buffalo Creek Railroad Company by deeds recorded in Erie County Clerk's Office in Liber 250 of Deeds at page 319 and in Liber 290 of Deeds at page 106, the said premises being more particularly bounded and described as follows: PARCEL A COMMENCING at the point of intersection of the northerly line of Prenatt Street with the westerly line of Babcock Street; cunning thence westerly along the northerly line of Prenatt Street to the easterly line of Lee Street; running thence southerly along the easterly line of Lee Street to the point of intersection of the easterly line of Lee Street with the southerly line of Prenatt Street; running thence easterly slong the southerly line of Prenatt Street to the point of intersection of the southerly line of Prenatt Street with the westerly line of Sabcock Street;

running thence northerly along the westerly line of Babcock Street to the point or place of beginning; and PARCEL B COMMENCING at the point of intersection of the northerly line of Prenatt Street with the westerly line of Lee Street; running thence westerly along the northerly line of Prenatt Street to the westerly line of Lot 137 of the Suffalo Creek Reservation; running thence acutherly along said westerly line of said lot to the southerly line of said Lot No. 137, said southerly line being also the northerly line of Not No. 136 of the Buffalo Creek Reservation; thence westerly along said last mentioned line to the westerly line of said Lot No. 136; thence southerly along said westerly line of said Lot No. 136 to the southerly line of Prenatt Street; running thence easterly along the southerly line of Prenatt Street; running thence northerly along the westerly line of Lee Street; running thence northerly along the westerly line of Lee Street to the point or place of beginning. EXCEPTING therefrom that portion of the above described premises conveyed to The Buffalo Creek Railroad Company by deed recorded in Liber 6040 of Deeds at page 437. ALSO EXCEPTING therefrom all lands lying south of the south line of lands conveyed to The Buffalo Creek Rail-road Company by deed recorded in Liber 6440 of Deeds at page 437 between the west line of Babcock Street and the east line of Lee Street. UBER 8524 ANS 453



Book8524/Page442 Extra Page 12

BUFFALO COLOR SITE LEGAL DESCRIPTION

PORTION OF AREA E:

ALL THAT TRACT OR PARCEL OF LAND, situate in the City of Buffalo, County of Erie, State of New York, being part of Lot No. 133 of the Buffalo Creek Reservation, and more particularly bounded and described as follows:

BEGINNING at the intersection of the easterly line of Lee Street with the southerly line of Elk Street:

Thence easterly along the south line of Elk Street on a record deed bearing of S76° 17' 40"E and a measured bearing of S76° 10' 39"E a distance of 85.00 feet to a point;

Thence southerly on a record deed bearing of S13° 38' 00"W and measured bearing of S13° 45' 01"W a distance of 53.00 feet to a point;

Thence westerly on a record deed bearing of N76° 17' 40"W and measured bearing of N76° 10' 39"W a distance of 85.00 feet to a point on the east line of Lee Street;

Thence northerly along the east line of Lee Street on a record deed bearing of N13° 38' 00"E and measured bearing of N13° 45' 01"E a distance of 53.00 feet to the Point or Place of Beginning.

AREA E:

ALL THAT TRACT OR PARCEL OF LAND, situate in the City of Buffalo, County of Erie, State of New York, being part of Lot Nos. 133, 195 and 196 of the Buffalo Creek Reservation, and more particularly bounded and described as follows:

BEGINNING at the intersection of the easterly line of Lee Street with the northerly line of the former Prenatt Street;

Thence along the easterly line of Lee Street a record bearing of N13° 38' 00"E and measured bearing of N13° 45' 01"E a distance of 525.93 feet to the southerly line of lands conveyed to Elk-Lee, LLC by deed recorded in the Erie County Clerk's Office in Liber 11106 of deeds at page 9019;

Thence parallel with the south line of Elk Street S76° 10' 39"E east and along the southerly line of Elk-Lee, LLC, a distance of 831.47 feet to the westerly line of the former Maurice Street:

Thence N13° 45' 01"E along the former west line of Maurice Street and along the east line of Elk-Lee, LLC a distance of 197.00 to the south line of Elk Street;

Thence S76° 10' 39"E along the south line of Elk Street a distance of 260.00 feet to the westerly line of Orlando Street;

Thence S13° 45' 01"W along the westerly line of Orlando Street a distance of 757.00 feet to a point on the north line of the former Prenatt Street;

Thence S76° 10' 39"E along the former north line of Prenatt Street a distance of 300.00 feet to the west line of Babcock Street;

Thence S13° 45' 01"W along the west line of Babcock Street a distance of 33.00 feet to the north east corner of lands conveyed to The Buffalo Creek Railroad Company by deed recorded in the Erie County Clerk's Office in Liber 6040 of deeds at page 437;

Thence N71° 48' 22"W along the north line of lands conveyed to The Buffalo Creek Railroad Company a distance of 170.56 feet to a point in the west line of Lot 197 distant 20 feet southerly, measured along the west line of Lot 197 from the north line of the former Prenatt Street:

Thence N76° 10' 39"W parallel with the north line of the former Prenatt Street, along the north line of lands conveyed to The Buffalo Creek Railroad Company a distance of 660.00 feet to a point in the west line of Lot 196 distant 20 feet southerly, measured along the west line of Lot 196 from the north line of the former Prenatt Street;

Thence N75° 10' 16"W along the north line of lands conveyed to The Buffalo Creek Railroad Company a distance of 398.50 feet to a point in the west line of Lot 195 distant 13 feet southerly, measured along the west line of Lot 195 from the north line of the former Prenatt Street:

Thence N71° 53' 01"W along the north line of lands conveyed to The Buffalo Creek Railroad Company a distance of 100.89 feet to a point in a line drawn parallel with and 25 feet southerly measured at right angles from the north line of the former Prenatt Street;

Thence N63° 37' 29"W along the north line of lands conveyed to The Buffalo Creek Railroad Company a distance of 77.02 feet to a point in the west line of the street closing (Prenatt Street) as described in the deed recorded in the Erie County Clerk's Office in Liber 5836 of deeds at page 182, parcel A;

Thence N43° 02' 06"E along the west line of the street closing (Prenatt Street) as described in the deed recorded in the Erie County Clerk's Office in Liber 5836 of deeds at page 182, parcel A a distance of 26.10 feet to the Point or Place of Beginning.

EXCEPTING:

ALL THAT TRACT OR PARCEL OF LAND situate in the City of Buffalo, County of Erie, State of New York, being part of Lot No. 133, according to a map and survey of a part of the Buffalo Creek Reservation adjoining the City of Buffalo, made by Lovejoy and Emslie, said lot being in Township 10, Range 8 of the Holland Land Company's Survey, and more particularly bounded and described as follows:

BEGINNING at a point in the north line of the former Prenatt Street, said point being 30.47 feet, measured easterly from the point of intersection of the northerly line of the former Prenatt Street with the easterly line of Lee Street;

Thence northerly at right angles to the northerly line of the former Prenatt Street N26° 22' 30"E a distance of 30 feet to a point;

Thence easterly in a straight line parallel with and distant 30 feet at right angles from the north line of the former Prenatt Street S63° 37' 29"E a distance of 135 feet deed, 129.84 feet measured more or less to a point in the east line of Lot 133;

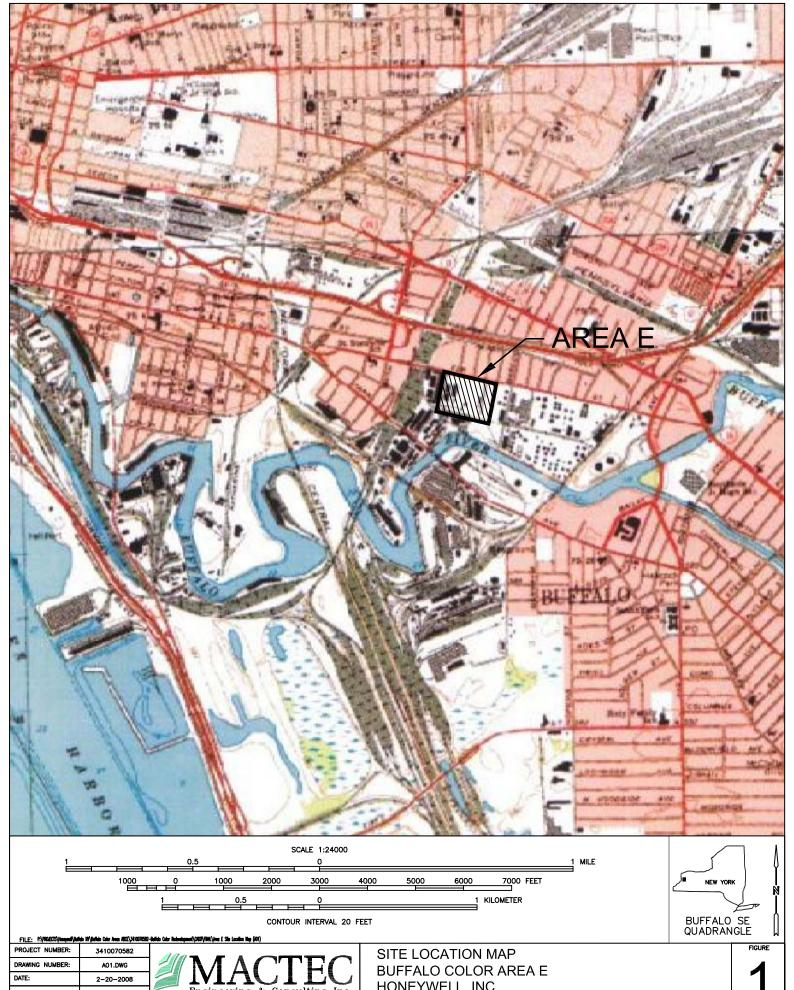
Thence southerly along the east line of Lot 133 S13° 45' 01"W a distance of 28.50 feet to a point in the north line of the former Prenatt Street;

Thence westerly along the north line of the former Prenatt Street N76° 10' 39"W a distance of 10.02 feet to an angle point in the north line of the former Prenatt Street;

Thence continuing along the north line of the former Prenatt Street N63° 37' 29"W a distance of 126.29 feet more or less to the Point or Place of Beginning.

ATTACHMENT H

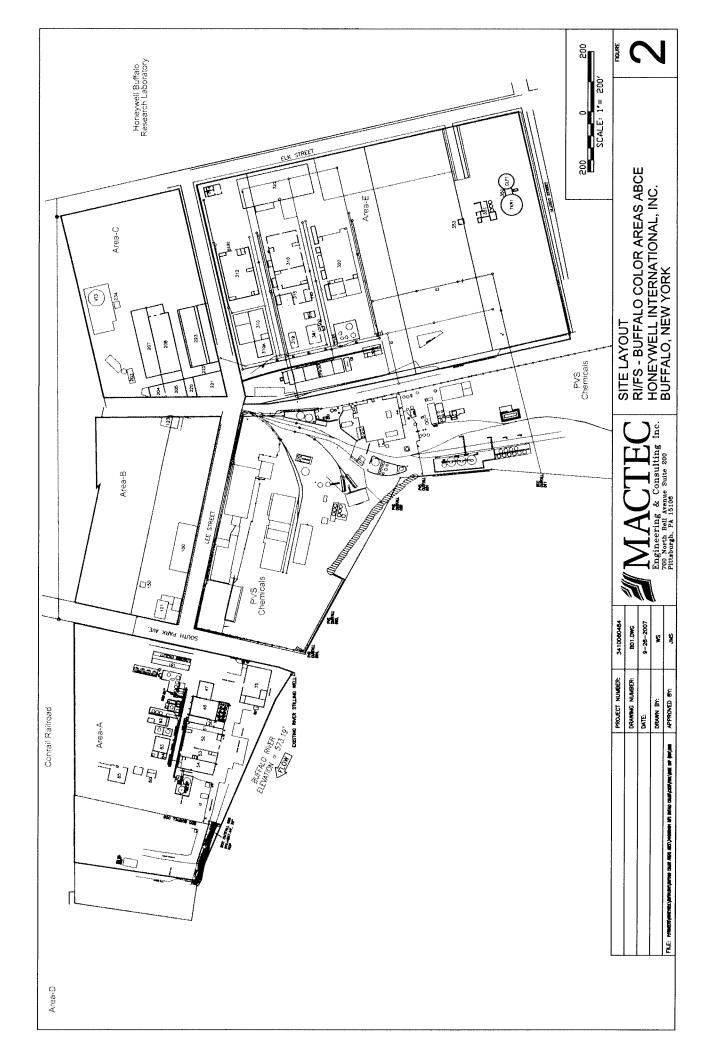
SITE LOCATION MAP AND SITE LAYOUT



DRAWN BY: NEL APPROVED BY:

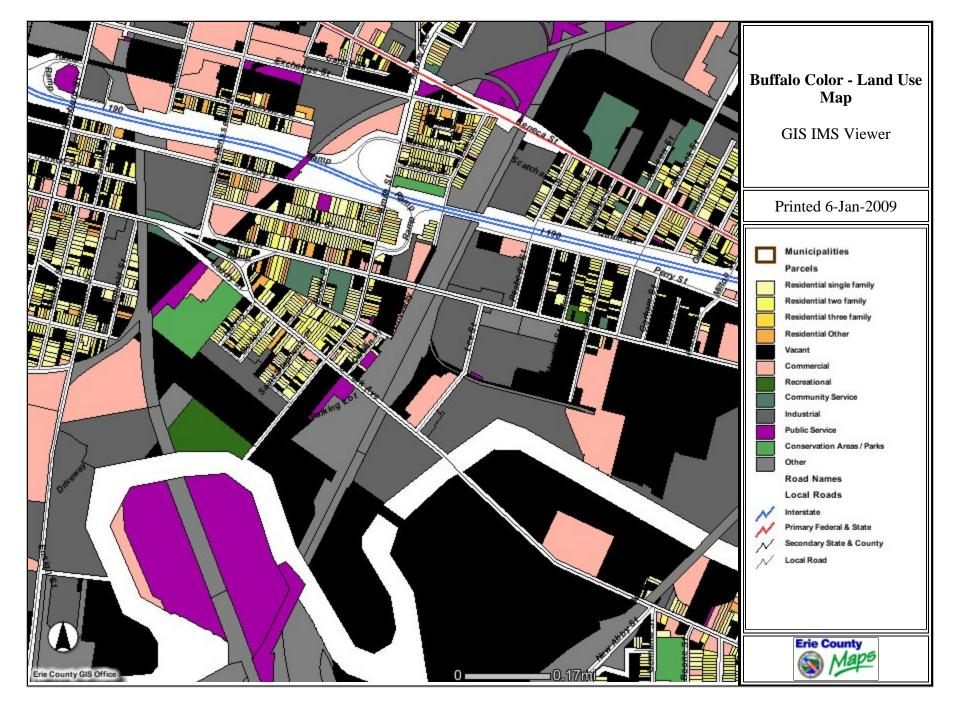


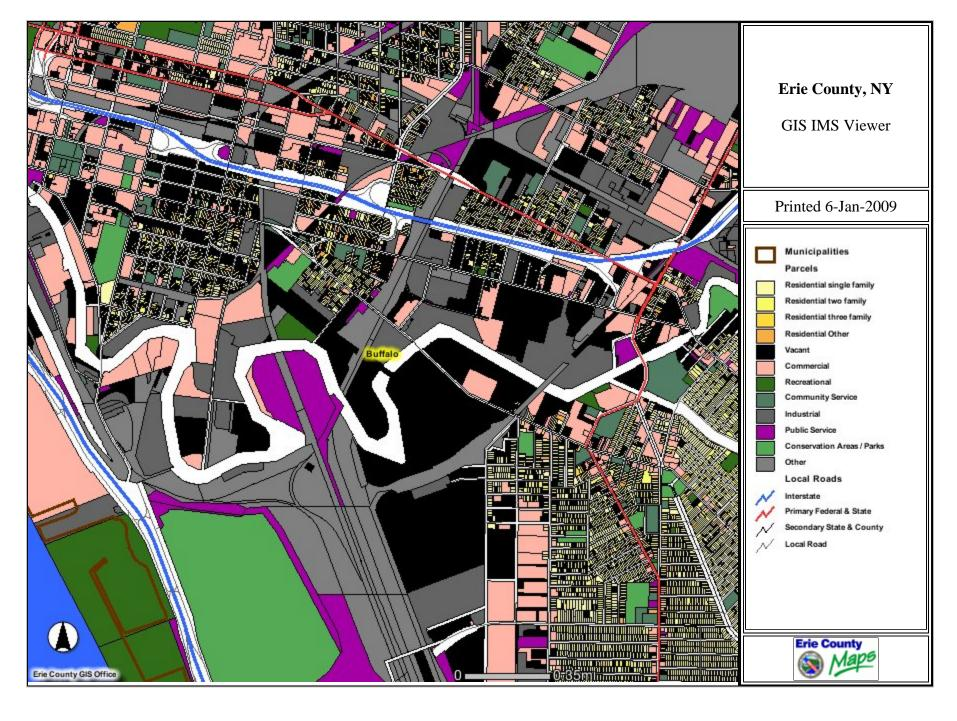
HONEYWELL, INC. BUFFALO, NY



ATTACHMENT I

NEARBY LAND-USE MAP





ATTACHMENT J

PREVIOUS REMEDIAL INVESTIGATION REPORT

ATTACHMENT J

PREVIOUS REMEDIAL INVESTIGATION REPORT

Attached are electronic copies of the complete Remedial Investigation Report, Buffalo Color Corporation Area ABCE Site prepared by MACTEC Engineering and Consulting dated September 2007. A hard copy of the full Remedial Investigation Report, including appendices, was previously submitted to the Regional office of the New York State Department of Environmental Conservation under separate cover.