Appendix F: IRM Photographic Log

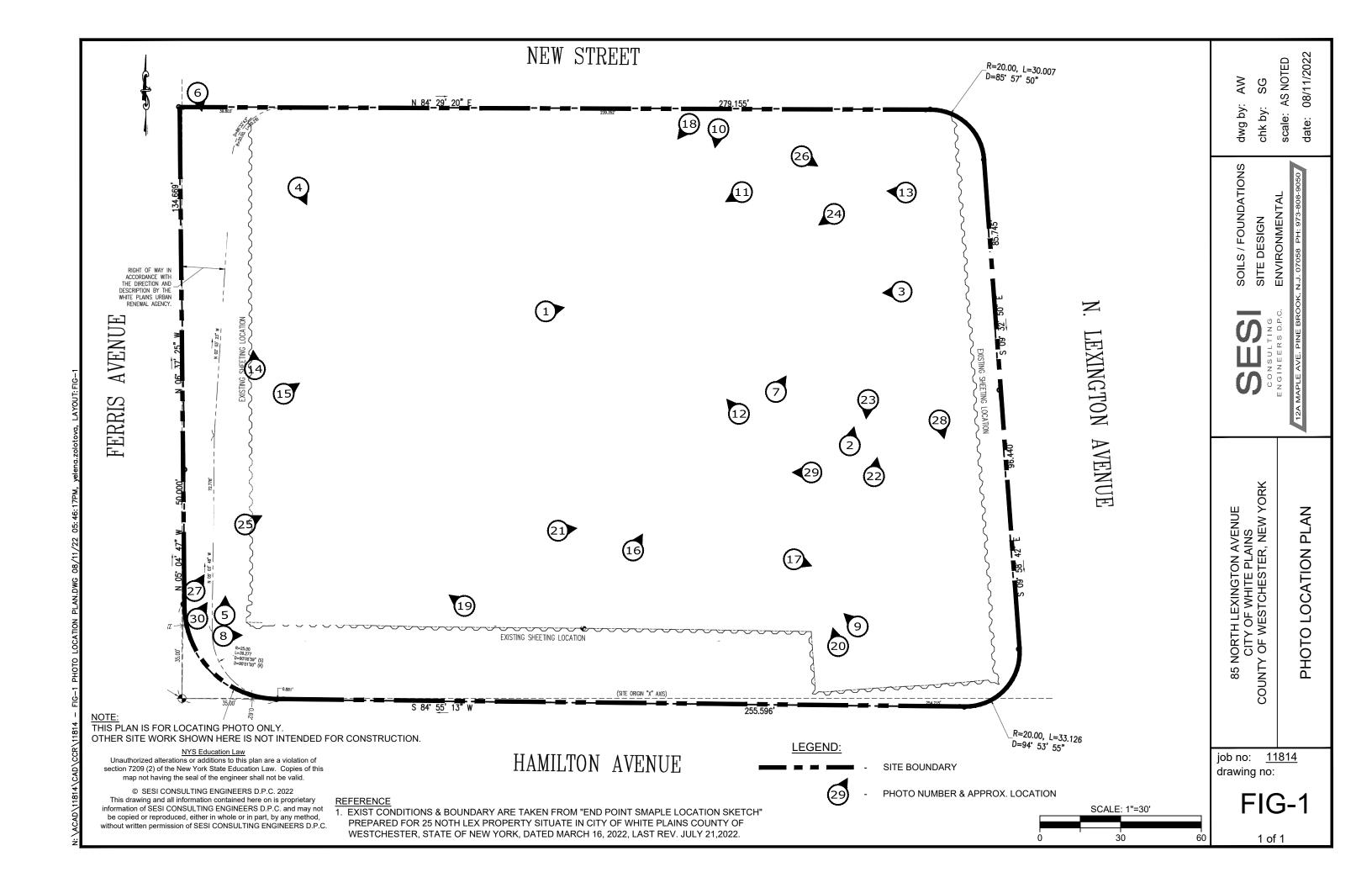






Photo 1: View of site before construction begins facing northeast, 1/10/22



Photo 2: View of site during preconstruction, facing northeast, 1/12/22





Photo 3: View of site in preconstruction, facing west, 1/13/22



Photo 4: View of site during preconstruction, facing southeast, 1/13/22





Photo 5: View of site face north, with sheet piles being installed along Ferris Ave, Grids A1-4, (2/17/22)



Photo 6: Overview of the site facing southeast, 2/18/22





Photo 7: View of soil exporting process beginning on 2/22/22 with the removal of F1-F4 (0-7)



Photo 8: View site conditions facing east, A-F4 excavation progress can be seen in fore and background, 3/3/22





Photo 9: View site conditions facing east, A-F4 excavation progress can be seen in fore and background, 3/4/22




Photo 10: View Site conditions and excavation progress in central area of the site, facing southeast, 3/4/22





Photo 11: View IRM excavation progress, grids C-D,2-3, facing southwest, 3/10/22



Photo 12: View of extent of excavation in northern portions of site, 3/10/22





Photo 13: View IRM progress, facing west, 3/15/22



Photo 14: View of excavation in A'1-2 grids, 3/23/22





Photo 15: View extent of excavation across the site facing northeast, 3/23/22



Photo 16: View extent of excavation across the site facing northeast, 3/30/22





Photo 17: View of impacted soil found in grid F4, approximately 21 ft below original grade, 3/31/22



Photo 18: View of extent of excavation for IRM facing southwest, 4/4/22






Photo 19: View of Soil Ramp constructed out of remaining A'4 material, 4/6/22



Photo 20: Area of impacted soil in F4 excavated, 4/7/22






Photo 21: Exporting of impacted material found in F4, 4/8/22



Photo 22: View of SSDS being installed in F3, 4/26/22






Photo 23: View of Slab being poured in F4, 5/5/22




Photo 24: View site facing southeast, 5/19/22






Photo 25: View of concrete pour in C-D1, facing northeast 5/31/22



Photo 26: View MW-1 being installed, 7/1/22





Photo 27: view grid A'3 being exported which represents the last of the native soil inside the SOE, excluding clean fill, 7/12/22



Photo 28: View of excavation to clean end points outside the sheeting line in F3, 7/21/22





Photo 29: View of site progression and stockpile of cleanfill pulled below clean endpoints across the site, facing west, 7/21/22




Photo 30: View excavation to clean endpoints outside the sheeting line A3 along Ferris Ave, 8/2/22