

PHASE I

ENVIRONMENTAL

SITE ASSESSMENT

June 29, 2018

Site Identification: 302, 304 and 306 Mill Street

City of Poughkeepsie

Dutchess County, New York

Tax Lot Identification: Section 6162, Block 77, Lots 112116, 116114 and

121116

0.39-acre mixed-use property containing three **Site Description:**

multi-family dwellings and a vacant manufacturing

building

WCD File: HP17096.10



PHASE I

ENVIRONMENTAL

SITE ASSESSMENT

June 29, 2018

WCD File: HP17096.10

Prepared By

WCD Group, LLC
24 Davis Avenue
Poughkeepsie, New York 12603

Prepared For

Hudson River Housing, Inc. 313 Mill Street Poughkeepsie, New York 12601

Phase I Environmental Site Assessment services performed by WCD Group, LLC were conducted in accordance with ASTM Method E 1527-13.

The undersigned has reviewed this Phase I Environmental Site Assessment and certifies to Hudson River Housing, Inc. that the information provided in this document is accurate as of the date of issuance by this office.

Paul H. Ciminello

Executive Vice President

Paul H Lit



TABLE OF CONTENTS

EXECU	ITIVE SU	JMMARY1					
1.0	INTRO	DUCTION					
	1.1	Purpose of the Investigation					
	1.2	Methodology					
	1.3	Limitations					
	1.4	Definitions					
2.0	SITE LO	OCATION AND PHYSICAL SETTING5					
	2.1	2.1 Description of Subject Property					
	2.2	Description of Adjoining and Surrounding Area Properties					
	2.3	Physical Setting					
		2.3.1 Topography					
		2.3.2 Local Geology and Hydrogeology					
		2.3.3 Surface Hydrology and Wetlands2.3.4 Sensitive Environmental Receptors					
3.0	INIVES:	TIGATION9					
5.0	3.1	Site History					
	5.1	3.1.1 User-Reported Information					
		3.1.2 Interviews					
		3.1.3 Ownership Records					
		3.1.4 Standard ASTM Historical Sources					
		3.1.5 Municipal and Regulatory Agency Records					
		3.1.6 Previous Environmental Reports					
	3.2	Review of Federal and State Agency Records					
		3.2.1 Methodology					
	2.2	3.2.2 Findings of Regulatory Records Review					
	3.3	Site Inspection					
		3.3.1 Protocol3.3.2 Physical Characteristics of the Subject Property					
		3.3.3 Specific On-Site Environmental Conditions					
		3.3.4 Environmental Concerns at Adjoining and Nearby Properties					
	3.4	On-Site Environmental Investigations					
4.0	FINDI	NGS, CONCLUSIONS AND RECOMMENDATIONS23					
	4.1	4.1 Recognized Environmental Conditions					
	4.2	Site History					
	4.3	Review of Regulatory Records					
	4.4.	Current Site Conditions and General Environmental Concerns					
	4.5	De Minimis Conditions					
5.0	SOUR	CES OF INFORMATION26					
	5.1	Maps and Documents					
	5.2	Local Agency Records					
	5.3	Communications					
6.0	ENVIR	ONMENTAL PROFESSIONAL STATEMENT27					



MAPS IN REPORT

Site Location Map	7
Selected Site Features Map	8

APPENDICES

Appendix A	Site Photographs
Appendix B	Physical-Setting Maps
Appendix C	Sanborn Fire Insurance Maps
Appendix D	City Directories
Appendix E	Previous Environmental Reports
Appendix F	Regulatory Review Database Report
Appendix G	Scope of Services
Appendix H	Qualifications of Environmental Professional(s)



EXECUTIVE SUMMARY

WCD Group, LLC (WCD) performed a Phase I Environmental Site Assessment (ESA) in conformance with the scope and limitations of ASTM Practice E 1527-13 of the property located at 302, 304 and 306 Mill Street, City of Poughkeepsie, Dutchess County, New York.

The goal of a Phase I ESA is to identify Recognized Environmental Conditions (RECs) in connection with a property. In addition to RECs, WCD has attempted to identify conditions that do not meet the threshold to be considered a REC but nonetheless represent a significant existing and/or likely environmental liability, and de minimis conditions that generally do not present a significant threat and would not be the subject of an enforcement action if brought to the attention of regulatory authorities.

WCD's findings, conclusions and recommendations are presented in Section 4.0 and are summarized below.

Subject Property Description and History

The subject property is an approximately 0.39-acre mixed-use (commercial and residential) parcel located in an urban setting. The earliest reasonably ascertainable historical records document that the property was in use for residential purposes as early as 1887, when it was developed with the current on-site residential buildings. The property was developed with the current on-site vacant commercial building sometime between 1913 and 1950. Historical uses of the building have included clothing manufacturing and automotive repair activities. The building has reportedly been vacant since circa 2016. The subject property is not likely to have been historically used for significant commercial purposes and has no other history of manufacturing or industrial use. Current residential use of the property is not likely to represent a significant environmental threat. No further investigation of historical records is recommended.

Identified Areas of Environmental Concern

Category	Specific Environmental Concerns	Recommendations
RECs	Former manufacturing and commercial uses at Building D	Perform a soil vapor survey to document potential impacts
	Potential presence of underground storage tank (UST) in northern vicinity of Building D	Perform ground penetrating radar survey to document presence or absence of UST
HRECs	Two closed NYSDEC spill events	No further investigation/action
General Environmental	Slight petroleum odors near manifolded AST at Building A basement	Extend soil borings around the AST to document the presence or absence of petroleum impacts
Concerns	Potential future releases from on-site fuel-oil aboveground storage tanks	Proper maintenance and periodic inspections
	Potential demolition debris in subsurface	Properly manage any materials encountered during site development/use

WCD FILE: HP17096.10 Page 1 of 27



Category	Specific Environmental Concerns	Recommendations	
De Minimis Conditions	Small quantities of petroleum, paints and chemicals	Properly store containers; maintain appropriate absorbent materials [only for serious situations]	
	Asbestos-containing materials (ACM) and lead-based paint (LBP)	Test suspect materials as needed; handle materials in accordance with regulations	
	On-site debris	Dispose off-site	

WCD FILE: HP17096.10 Page 2 of 27



1.0 INTRODUCTION

1.1 Purpose of the Investigation

This Phase I Environmental Site Assessment (Report) identifies recognized environmental conditions (RECs) and/or other significant environmental liabilities resulting from or associated with the storage, use, transport or disposal of hazardous or other regulated materials on the property described in Section 2.1.

1.2 Methodology

This Report has been prepared in conformance with the attached Scope of Services and with guidelines set by the American Society for Testing and Materials (ASTM) Method E1527-13 (no exceptions to or deletions from this practice have occurred). All work was performed under the direct supervision and responsible charge of a qualified environmental professional, following the requirements for "all appropriate inquiry" as defined in 40 CFR Part 312.

WCD Group, LLC (WCD) performed the following work:

- Investigation of the subject property's history and characteristics through the analysis of available
 physical settings maps, historical documents, local municipal records, and information provided by
 subject property representatives and/or other knowledgeable individuals.
- 2. Review of Federal, State, and/or Tribal regulatory-agency computer databases and printed records for documentation of potential environmental liabilities relevant to the property, consistent with (or exceeding) applicable ASTM requirements.
- 3. Inspection of the property by Victoria Panico of WCD on June 21, 2018. Roy Jacobs, the property manager, was present during portions of the site inspection.

1.3 Limitations

This Report is an evaluation of the property described in Section 2.1 below and is not valid for any other property or location. It is a representation of the property analyzed as of the dates that services were provided. This Report cannot be held accountable for activities or events resulting in environmental liability after the respective dates of the site inspection or historical and regulatory research.

This Report is based in part on certain information provided in writing or verbally by federal, state, and local officials (including public records) and other parties referenced herein. The accuracy or completeness of this information was not independently verified. Unless specifically noted, the findings and conclusions contained herein must be considered not as scientific certainties, but as probabilities based on professional judgment. Any limitations specific to the site inspection are detailed in Section 3.3.

WCD FILE: HP17096.10 Page 3 of 27



1.4 Definitions

Definitions of some common terms found in ASTM Standard 1527-13 are provided below.

Key Site Manager

The person identified by the owner or operator of a property as having good knowledge of the uses and physical characteristics of the property.

Recognized Environmental Condition (REC)

The presence or likely presence of any hazardous substances or petroleum products in, on, or at a property: (1) due to release to the environment; (2) under conditions indicative of a release to the environment; or (3) under conditions that pose a material threat of a future release to the environment. A material threat is a physically observable or obvious threat which is reasonably likely to lead to a release that is threatening and might result in impact to public health or the environment. The term includes hazardous substances or petroleum products even under conditions in compliance with laws.

De minimis conditions (i.e. conditions that generally do not present a threat to human health or the environment and would not be the subject of an enforcement action if brought to the attention of appropriate governmental agencies) are not RECs.

Controlled Recognized Environmental Condition (CREC)

A REC resulting from a past release that has been addressed to the satisfaction of the applicable regulatory authority, with hazardous substances or petroleum products allowed to remain in place subject to the implementation of required controls (legal or physical restrictions or limitations on the use of, or access to, a site or facility to reduce or eliminate potential exposure to remaining contaminants, or to prevent activities that could interfere with the effectiveness of a response action).

Historical Recognized Environmental Condition (HREC)

A past release of any hazardous substances or petroleum products that has occurred in connection with the property and has been addressed to the satisfaction of the applicable regulatory authority or meeting unrestricted use criteria established by a regulatory authority, without subjecting the property to any required controls (for example, property use restrictions, activity and use limitations, institutional controls, or engineering controls).

WCD FILE: HP17096.10 Page 4 of 27



2.0 SITE LOCATION AND PHYSICAL SETTING

The subject property as defined in this Report consists of the property located at 302, 304 and 306 Mill Street, City of Poughkeepsie, Dutchess County, New York (identified as City of Poughkeepsie tax lot parcels: Section 6162, Block 77, Lots 112116, 116114 and 121116). A Site Location Map is provided on Page 7, a Selected Site Features Map illustrating the layout of the property is provided on Page 8 and photographs are provided in Appendix A. Sources of information documenting physical-setting conditions are cited in Section 5.0 and site-specific topographic, geological, hydrological, wetlands and/or other maps are provided in Appendix B.

2.1 Description of Subject Property

The subject property is an irregularly-shaped 0.39-acre lot located on the southern side of Mill Street (aka Route 44/55). Three multi-family residential buildings (Buildings "A", "B" and "C") are located on the northern portion, positioned west to east, respectively. A 1-story vacant commercial building (Building "D") is located at the southwestern portion of the property. The remainder of the property is comprised of a paved parking area and an overgrown grassy area along the southern property border. Comprehensive observations from a physical inspection of the property are provided in Section 3.3.

2.2 Description of Adjoining and Surrounding Area Properties

The property is in an urban area comprised primarily of multi-family residential and commercial properties. Current uses of adjoining and surrounding area properties are summarized below:

Direction	Adjoining Use(s)	Vicinity Use(s)
North	Multi-family residential Commercial	Residential
East	Municipal Parking Lot	Mixed-use
South	Mixed-use	Mixed-use
West	Municipal parking lot	Mixed-use

2.3 Physical Setting

2.3.1 Topography

Local area topography is generally level, with overall gentle downward slopes to the west, towards the Hudson River. Surface relief in the immediate vicinity of the subject property is relatively uniform.

The USGS Topographic map providing coverage for the subject property indicates an approximate on-site surface elevation of 180 feet above mean sea level. No on-site structures are depicted on the map (the property is located in a developed area where only selected landmark buildings are depicted). The map did not indicate the presence of any soil/gravel mining operations or unusual topographic patterns indicative of landfilling activities on the property. Observations made during the site inspection are in general agreement with conditions depicted on the map.

WCD FILE: HP17096.10 Page 5 of 27



2.3.2 Local Geology and Hydrogeology

Soils and Bedrock

Soils in the vicinity of the subject property are likely to be derived from glacial till deposits, which overlie metamorphic bedrock. Soil survey maps indicate that Urban Land soils are likely to be located on the property. The Urban Land designation identifies areas where at least 90% of the surface is covered by buildings, parking areas or other impervious structures, and specific soil and bedrock characteristics are generally not well known. The presence of on-site structures suggests that soils located on the property may have been altered by cutting, regrading and/or filling activities.

Depth to bedrock is not reported for Urban Land soils. No bedrock was observed on the property.

Groundwater

Generalized groundwater depths are not reported for Urban Land soils. Shallow groundwater flow in the vicinity of the property is likely to generally follow surficial topography and be in an overall westerly direction, towards the Hudson River.

Site-Specific Information

WCD has not reviewed any reports or other information documenting site-specific subsurface conditions.

2.3.3 Surface Hydrology and Wetlands

No waterbodies or wet areas were observed on the subject property or in the immediate vicinity during the site inspection.

Regulated Wetlands

Federal and state mapping data do not identify any classified surface waterbodies, wet areas, or regulated wetlands on or in the immediate vicinity of the property.


2.3.4 Sensitive Environmental Receptors

Sensitive Environmental Receptors (SERs) are valued physical, biological and/or man-made features that may be adversely impacted by environmental contamination, and where a discharge or release could pose a greater threat than a discharge or release to other less valued areas. SERs include (but are not limited to) potable supply wells, wetlands, and protected wildlife habitat.

The review of maps and observations made during the site inspection indicate that no SERs are located on or in the immediate vicinity of the subject property.

WCD FILE: HP17096.10 Page 6 of 27





Site Location Map

302, 304 and 306 Mill Street City of Poughkeepsie Dutchess County, New York

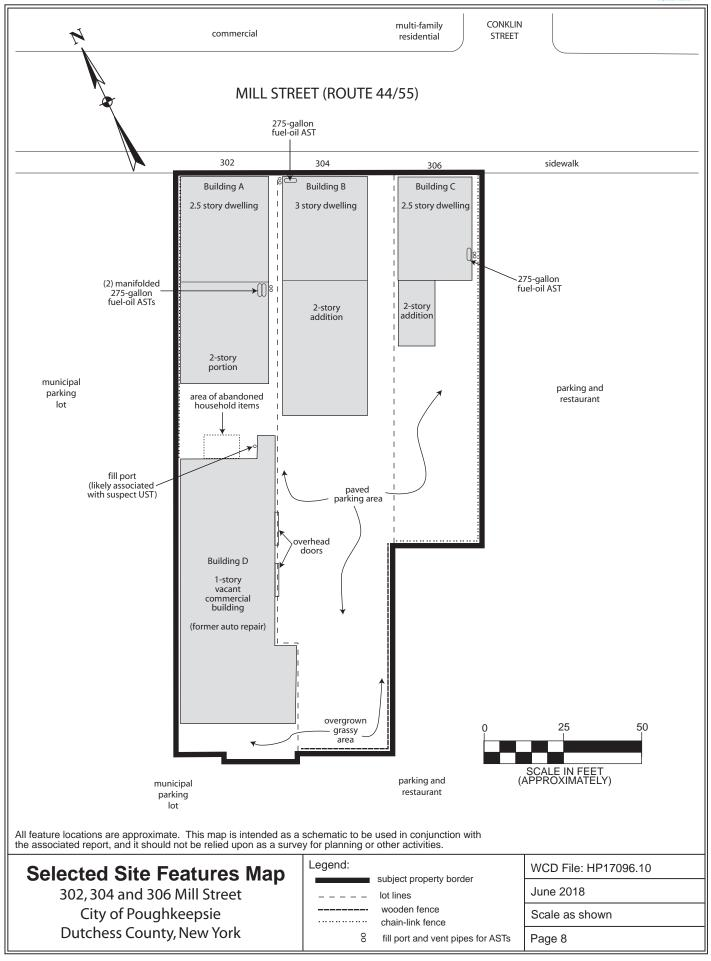


File No: HP17096.10

June 2018

Page 7







3.0 INVESTIGATION

3.1 Site History

The history of the subject property was researched by attempting to interview knowledgeable individuals and reviewing both standard ASTM historical sources (including local agency records and historical maps, aerial photographs and/or city directories) and additional sources (if such sources were judged to be reasonably ascertainable and sufficiently useful, accurate, and complete considering the objective of the records review).

3.1.1 User-Reported Information

ASTM Practice E 1527-13, Section 6, requires that the User (the party seeking to complete the environmental site assessment [ESA] of the property) provide specific information to the Environmental Professional to meet the requirements for "all appropriate inquiry".

Florence Hadshian, representing Hudson River Housing, Inc. (the User), has responded to a questionnaire provided by WCD, which requested information regarding the subject property as specified in Section 6. Ms. Hadshian stated that Building D was being used for automotive repair circa 2013. Ms. Hadshian had no other specialized knowledge or experience, actual knowledge, or knowledge of commonly known or reasonably ascertainable information regarding: 1) information material to recognized environmental conditions or other environmental liabilities in connection with the property; 2) the results of a review of title and/or judicial records for environmental liens/AULs; or, 3) reason(s) for a purchase price that does not reasonably reflect fair market value because of known or suspected contamination.

WCD assumes that Hudson River Housing, Inc. requested performance of the Phase I ESA to qualify for one or more Landowner Liability Protections (LLPs) to CERCLA liability and to document potential environmental liabilities on the subject property.

3.1.2 Interviews

Roy Jacobs (representing Colonial Property Management) was identified as a Key Site Manager for the subject property and was interviewed regarding specific site conditions and recent uses, as well as the topics detailed in the User Questionnaire (see Section 3.1.1, above). Mr. Jacobs stated that Building D was formerly used as an automotive repair facility and that it has been vacant since circa 2016. Mr. Jacobs had no other specialized knowledge or experience, actual knowledge, or knowledge of commonly known or reasonably ascertainable information regarding potential environmental conditions and/or liabilities in connection with the property.

Pertinent information from interviews is provided in relevant report sections, where appropriate.

3.1.3 Ownership Records

Property ownership information, based on City of Poughkeepsie Assessor's Office records, is summarized below. "Date of Ownership" indicates a time the property was owned by the specified entity (dates marked with ** indicate a date of conveyance).

WCD FILE: HP17096.10 Page 9 of 27



Street Address	Owner	Date of Ownership	
302 Mill Street	Mill St Properties, Inc.	2/25/2004**	
	Joseph Sanchez	10/19/2001**	
	Mix Construction Co. Inc.	1/23/1992**	
	Giriaco M. Serino	N/A	
	Joseph Sumski	1960	
304 Mill Street	Mill St Properties, Inc.	2/25/2004**	
	Joseph Sanchez	10/19/2001**	
	Mix Construction Co. Inc.	1/29/1992**	
	Giriaco M. Serino	1976	
	Claire Liguori	1976	
	William G. Miller	1946	
306 Mill Street	Mill St Properties, Inc.	2/25/2004**	
	Joseph Sanchez	10/19/2001**	
	Mix Construction Co. Inc.	1/23/1992**	
	Giriaco M. Serino	1976	
	Claire Liguori	1976	
	William G. Miller	1945	

3.1.4 Standard ASTM Historical Sources

A summary of environmentally significant information obtained from a review of standard historical sources is provided below. [Note: Any property outlines, as drawn by WCD on maps and/or photographs, are approximations.]

Sanborn Fire Insurance Maps

WCD reviewed historical Sanborn Fire Insurance Company Maps dated 1887, 1895, 1913, 1950, 1952, 1984 and 1990 (relevant copies of these maps are provided in Appendix C).

Municipal water is depicted as being available to the property. No petroleum or chemical bulk storage tanks are noted at the subject property or adjoining properties. The subject property is developed with three dwellings corresponding to present-day residential structures. A rectangular outbuilding is located at the central portion of the property and by 1913, small additions connect this structure with Building B. In the 1895 map a small shed, likely associated with a western adjoining property, is located at the southwestern corner of the property and by 1913, the structure has expanded and is labeled as a garage. The adjoining property to the southeast is developed with several small commercial buildings, sheds and outbuildings that sell agricultural implements including fertilizer. By 1913, the nearby surrounding area to the southeast has increased in commercial development and contains a

WCD FILE: HP17096.10 Page 10 of 27



large automotive repair facility. The adjoining properties to the north, east and west are developed with dwellings and the surrounding area is well developed with residential and small commercial buildings.

1950- The building at the southwest corner of the property now corresponds with Building D and is 1990: labeled a clothing factory. The adjoining property to the southeast now contains a parking lot and the automotive repair facility in the nearby surrounding area to the southeast is now noted to contain department stores and a taxi garage. By 1984, the properties adjoining to the northwest, west and the nearby surrounding area properties to the southwest are now a large parking lot. No other significant changes are noted at adjoining or surrounding area properties.

City Directories

WCD reviewed historical city directories dated 1942, 1948, 1963, 1965, 1970, 1975, 1977, 1982, 1987, 1992, 1995, 2000, 2005, 2010 and 2014 for the subject property and for several adjoining properties (data sources are provided in Appendix D). Occupants of the on-site residential buildings have included individual residential tenants. Occupants of Building D have included Pulver and Cramer Garage (possibly automotive repair) in 1942, clothing manufacturers (Surich Sportswear Corp., JK Dress Co.) from 1948 until 1982, and an automotive repair facility (J J's Auto Works) from 1992 until 1995. Chrome Enterprises Inc. (likely automotive repair facility) was an occupant of Building D in 2014. City directories were not provided for the subject property between 2000 and 2010. No uses of adjoining properties were identified that are likely to represent a significant environmental threat to the subject property.

3.1.5 Municipal and Regulatory Agency Records

Assessor's Office Records

City of Poughkeepsie Assessor's Office property card records for the subject property were reviewed on June 12, 2018. According to notations made on the property card, an addition at the rear of Building B was demolished in May 1977. No other information pertinent to the environmental integrity of the subject property was present in these records. Readily available property ownership information is summarized in Section 3.1.3.

Building Department Records

City of Poughkeepsie Building Department records for the subject property were reviewed on June 12, 2018. The following documents were present: certificates of occupancy (C.O.) for the residential usage (multi-family and rooming houses) of on-site buildings; notices of violations from 1986 indicating "Joe's Auto Service" was operating on the property and a notice of violation from 2013 indicating Building D was being used as an automotive repair facility. According to building department records, the subject property is listed on the National Register of Historic Places as part of the Upper Mill Street Historic District. No other information pertinent to the environmental integrity of the subject property was present in Building Department records provided for review.

WCD FILE: HP17096.10 Page 11 of 27



Local Agency Interviews

Health Department

A request was made on May 2, 2018 to search available Dutchess County Department of Health records for information regarding the subject property. According to the DCDOH, that agency does not maintain files identified with the subject property address.

NYSDEC

A request was made on May 2, 2018 to search available NYSDEC records for information regarding the subject property. NYSDEC provided two NYSDEC Spill Report Forms for spill numbers 0610390 and 0610444 (see Section 3.2.2, Findings of Regulatory Records Review, below).

3.1.6 Previous Environmental Reports

WCD was provided with a copy of a Limited Due Diligence: Transaction Screen Report, prepared for the subject property in July 2011 by LCS Inc. This report identified a 275-gallon aboveground storage tank (AST) in Building D. This tank was not observed by WCD personnel during the site inspection and has likely been removed from the property.

Excerpts from this report are provided in Appendix E.

3.2 Review of Federal and State Agency Records

Federal and state computer databases and printed records were reviewed for documentation of environmental conditions and/or liabilities relevant to the property.

3.2.1 Methodology

The following ASTM Standard Environmental Record Sources (as available for the subject property's locality) were reviewed (search distances are consistent with, or exceed, ASTM requirements).

Federal National Priority List (1.0 mile) and delisted National Priority List sites (0.5 mile)

Federal SEMS (formerly CERCLIS) list and SEMS NFRAP site list (0.5 mile)

Federal RCRA CORRACTS facilities list (1.0 mile)

Federal RCRA non-CORRACTS TSD facilities list (0.5 mile)

Federal RCRA generators list (subject/adjoining properties)

Federal ERNS list (subject property)

Federal, State, and Tribal Institutional Control / Engineering Control registries (subject property)

State- and Tribal-equivalent NPL (1.0 mile)

State- and Tribal-equivalent SEMS (0.5 mile)

State and Tribal Brownfield and voluntary cleanup sites (0.5 mile)

State and Tribal leaking storage tank lists (0.25 mile)*

State (including locally administered) and Tribal registered storage tank lists (subject/adjoining properties) State and Tribal landfill and/or solid waste disposal site lists (0.5 mile)

* The search distance for this ASTM database has been reduced due to the high level of development of the area in which the subject property is located.

WCD FILE: HP17096.10 Page 12 of 27



Additional Environmental Record Sources (as available for the subject property's locality) were reviewed to enhance and supplement the review of standard sources, including: state spill file records and MOSF lists, federal and state radon data (by local municipality as available) and wastewater discharge permits, and federal Toxic Release Information System (TRIS) and Facility Index System (FINDS) databases.

A copy of relevant portions of a database search conducted by Environmental Data Resources, Inc. (EDR) for WCD is provided in Appendix F. Not all sites contained in the attached database search may be referenced below; some sites may have been excluded based on either ASTM requirements, WCD's scope of services or professional opinion, and/or information obtained during the review of historical records and the site inspection. Some information may have been deemed to not be practically reviewable (e.g., records lack adequate address information). Sites or additional information not included in the database search may also be referenced based on WCD's knowledge of the subject property area.

WCD's opinion is presented for any sites identified within the specified approximate minimum search distances as to any possible impacts that might result in RECs in connection with the subject property, arising from the migration of contaminated soil, soil vapor and/or groundwater. Evaluation of potential impacts to the subject property is based on: distance and direction to the identified site; type of regulated materials and other relevant information found in available records; presence of intervening roadways and/or other physical conduits; local physical setting (topography, soil conditions, geology, hydrology, etc.); and other information known to WCD.

3.2.2 Findings of Regulatory Records Review

Federal Hazardous Waste-Contaminated Sites

The subject property is not identified on the United States Environmental Protection Agency's (USEPA): National Priority List (NPL) of uncontrolled or abandoned hazardous waste sites identified for priority remedial actions; Superfund Enterprise Management System (SEMS, formerly known as CERCLIS) list of sites that are proposed to the NPL or that are in the screening and assessment phase for possible proposal to the NPL; SEMS-Archive list (formerly known as CERCLIS NFRAP), which are former SEMS sites that were delisted because no significant hazardous waste contamination was found, or because the site has been remediated; or Federal Brownfields list of sites with known or potential contaminants receiving federal cleanup funding. The subject property is not identified on readily available USEPA Institutional Control/Engineering Control registries.

The following relevant sites have been identified:

Site Name	Site ID	<u>Distance/Direction</u>	<u>Database</u>
Mill Street Site	NYSFN0204215	0.51 mile, ESE	SEMS-Archive
Poughkeepsie City of Qual Krom	NYD071091292	0.49 mile, N	SEMS-Archive
Hudson River PCBs	NYD980763841	0.80 mile, W	SEMS

Based on WCD's review of reported information, these sites are not likely to impact the subject property.

No NPL sites are located within one mile of the property and no other SEMS sites or delisted NPL sites are located within a half mile of the property.

WCD FILE: HP17096.10 Page 13 of 27



State Sites

Inactive Hazardous Waste Disposal Sites

NYSDEC maintains a Registry of Inactive Hazardous Waste Disposal Sites (IHWDS), a state equivalent to the federal NPL, which are commonly referred to as "Registry" or "Superfund" sites. Sites are placed on the Registry if there is evidence that hazardous waste was disposed and NYSDEC and NYSDOH determine that a significant threat to public health is present. When a site has been remediated, it is reclassified or removed from the Registry (delisted) to indicate that the significant threat(s) has been addressed. Non-Registry sites may (but usually do not) also present significant threats.

The subject property is not identified as a NYSDEC IHWD site, and has not been listed as a site under investigation for inclusion in the IHWDS Registry (a state equivalent to the federal SEMS List).

The following relevant sites have been identified:

Site Name	Site ID	Distance/Direction	Classification Code
HRH Lead Abatement Site	314122	0.08 mile, N	A – active, work is ongoing
21 Academy Street	314126	0.14 mile, S	P – potential registry site
CHG&E Bayeaux Street	HS3009	0.36 mile, NW	NYSDEC MGP program
Qual Krom Poughkeepsie	314100	0.50 mile, N	N – no further action at this time
Berncolors Poughkeepsie, Inc.	314026	0.78 mile, NW	N – no further action at this time
A.C. Dutton Lumber Co.	314081	0.84 mile, NW	N – no further action at this time

Based on WCD's review of reported information, these sites are not likely to impact the subject property.

Voluntary Cleanup, Brownfields Cleanup, and Environmental Restoration Programs

Significantly contaminated properties that are not Registry sites may be listed in NYSDEC database records based on participation in the Voluntary Cleanup (VCP), Brownfields Cleanup (BCP) or Environmental Restoration (ERP) NYSDEC environmental remediation programs.

The subject property has not been identified as a NYSDEC remedial program site.

The following relevant sites have been identified:

Site Name (Program)	Site ID	<u>Distance/Direction</u>	Classification Code
Luckey Platt Building (ERP)	E314110	0.01 mile, S	N – No further action at this time
400 Block Restoration Area (ERP)	B00148	0.21 mile, SE	C – Completed, may need maintenance
Queen City Lofts (BCP)	C314125	0.31 mile, W	A – active site, work is ongoing
Qual Krom Poughkeepsie (ERP)	B00036	0.50 mile, N	C – completed, may need maintenance

Based on WCD's review of reported information, these sites are not likely to significantly impact the subject property.

New York Institutional and Engineering Controls

The subject property is not identified in NYSDEC Institutional and Engineering Control databases.

WCD FILE: HP17096.10 Page 14 of 27



Federal Hazardous Waste Handlers

The SEMS database details facilities that report treatment, storage or disposal of hazardous waste (TSD facilities) or generation or transportation of hazardous waste. Facilities that have been notified by the USEPA to take corrective action regarding their handling of hazardous waste are classified as CORRACTS facilities.

CORRACTS and/or TSD Facilities

The subject property is not registered with the USEPA as a CORRACTS and/or TSD facility for hazardous waste or materials.

The following relevant site has been identified:

Site Name	Site ID	<u>Distance/Direction</u>	<u>Database</u>
James Burn Intl Div of Standex Co	NYD089103840	0.71 mile, NE	CORRACTS

Based on WCD's review of reported information, this site is not likely to significantly impact the subject property.

Generators or Transporters (Non-CORRACTS)

The subject property is not registered with the USEPA as a generator or transporter of hazardous waste. No generators or transporters of hazardous waste are located on adjoining properties.

Landfills and Solid Waste Disposal Facilities

The NYSDEC's Facility Register does not list the subject property as an active or inactive landfill or solid waste disposal facility.

The following relevant site has been identified:

Site Name	<u>Status</u>	Distance/Direction	Classification
G.F Refuse T.S.	Inactive	0.13 mile, W	Transfer station

Based on WCD's review of reported information, this site is not likely to significantly impact the subject property.

Chemical Bulk Storage (CBS)

A review of NYSDEC records indicates that the subject property and adjoining properties are not registered as CBS facilities. Observations made during the site inspection did not indicate the presence of chemical bulk storage on the subject property or at adjoining properties.

Petroleum Bulk Storage (PBS)

Subject Property

The subject property is not identified in database records as either a regulated or unregulated PBS facility. Observations made during the site inspection indicated the presence of four ASTs located as follows: two manifolded, 275-gallon fuel-oil ASTs located at the eastern-central portion of the Building A basement; a 275-gallon fuel-oil AST located at the northwestern corner of the Building B basement; and, a 275-gallon fuel-oil AST located at the eastern-central portion of the Building C basement.

WCD FILE: HP17096.10 Page 15 of 27



An in-ground fill port (labeled for fuel oil) is located near the north-central exterior wall of Building D; no vent pipe was observed during the site inspection. This fill port is likely associated with an underground storage tank (UST). The capacity and status of this tank (abandoned, closed-in-place or removed) is unknown.

Two closed NYSDEC spills are reported for Building B (see the State Chemical and Petroleum Spill and Leaking Underground Storage Tank Events subsection, below).

State PBS Regulations

NYSDEC Petroleum Bulk Storage regulations (6 NYCRR Part 613) apply to facilities with a combined storage capacity greater than 1,100 gallons or properties with waste-oil storage tanks regardless of capacity (petroleum storage capacity excludes tanks of 1,100 gallons or less used to store oil or kerosene for onsite heating or motor fuel for non-commercial purposes (not for resale) at a farm or residence, and includes out-of-service regulated tanks that have not been permanently closed). Based on the known capacity and use of the on-site tank, the property is not subject to these PBS regulations.

Federal Regulations

Federal regulation 40 CFR Part 112 applies to facilities storing greater than 1,320 gallons of petroleum product aboveground (inclusive of all containers with a capacity of 55-gallons or more), where there is a reasonable potential for a discharge to reach navigable waters. Based on the known storage capacity of the subject property (275 gallons aboveground), the property is not subject to these regulations.

Adjoining Properties

No adjoining properties are identified in database records as regulated or unregulated PBS facilities.

Major Oil Storage Facilities

The subject property is not listed with the NYSDEC as a major oil storage facility (MOSF). No MOSFs are located within a half mile of the property.

Federal Chemical and Petroleum Spills

The USEPA Emergency Response Notification System (ERNS) database details initial reports of releases of oil and hazardous substances as reported to federal authorities. There are currently no chemical or petroleum spills on record for the subject property.

State Chemical and Petroleum Spill and Leaking Underground Storage Tank Events

NYSDEC database records were reviewed to determine possible impacts from leaking tanks and other reported releases within a quarter mile of the subject property. The following closed spill events are reported for Building B:

Spill File ID and Status	<u>Location</u>	Material Spilled	Spill Date (Closure Date)
0610390 – closed	Subject property	#2 fuel oil,	December 13, 2006
		100-gallons	(April 19, 2007)
0610444 – closed	Subject property	#2 fuel oil,	December 12, 2006
		30-gallons	(December 12, 2006)

WCD FILE: HP17096.10 Page 16 of 27



Spill number 0610390 was reported due to a release of fuel oil resulting from vandalized equipment. Database comments indicate a clean-up was completed and a report was submitted by "VazCo Comp". The spill file was closed approximately four months later meeting state cleanup standards. Database comments indicate spill number 0610444 was reported as a secondary spill resulting from an oil-delivery to an abandoned tank. The spill was reportedly contained in the basement and was closed the same day, meeting state cleanup standards. Based on WCDs review of reported information, these spill events are unlikely to have significantly impacted the subject property.

No other relevant spill events were identified in database records.

Air Discharges

No NYSDEC permits for air discharges from the subject property are known to exist. No operations likely to require a NYSDEC air discharge permit were noted on the subject property.

Wastewater Discharges

No USEPA National or NYSDEC State Pollutant Discharge Elimination System (NPDES or SPDES) permit was identified for the subject property. No operations likely to require a NPDES or SPDES permit were noted on the subject property. According to municipal records, the subject property is connected to the municipal wastewater system. No adjoining properties are registered as NPDES or SPDES facilities.

Radon

WCD personnel placed a total of six radon sampling canisters (2 per unit) within the on-site structures on November 8, 2017. The canisters were picked up on November 10, 2017. Upon pick-up, the radon canisters were sealed and sent directly to the laboratory (Radon Testing Corporation of America) for analysis. All canisters were placed in accordance with applicable radon sampling criteria. The sampling locations and resulting detected radon concentrations are depicted in the table, below. All results are provided in pico-Curies per liter or air (pCi/l).

Canister Location	Canister ID number	Detected Radon Level	Average Detected Radon Level Per Unit
#302, Apt 1	254487 2553631	0.7 0.6	0.7
#304, Apt 5	2553605 2553635	0.7 1.1	0.9
#306, Apt 1	2553597 2553615	0.8 0.8	0.8

The average detected radon concentration in the lowest livable space at each location is below the USEPA action level of 4.0 pCi/l, indicating that radon mitigation is not warranted at this time.

3.3 Site Inspection

Note: The physical inspection of the interior of the on-site structures was limited to two apartments in Buildings A, B and C.

WCD FILE: HP17096.10 Page 17 of 27



3.3.1 Protocol

The site inspection was conducted on June 21, 2018 to address any potential concerns raised during the investigation of the site's history (Section 3.1) and the regulatory agency records review (Section 3.2), and to identify any additional indications of contamination from the use, storage, or disposal of hazardous or regulated materials. To the extent possible, site structures, vegetation, topography, surface waters, and other relevant site features were examined for any obvious evidence of existing or previous contamination or unusual patterns (e.g., vegetative stress, soil staining, surface water sheen, or the physical presence of contaminants), which would indicate that the environmental integrity had been or could be impacted.

Section 3.3.2 describes the physical characteristics of the subject property. Section 3.3.3 is divided into topics on specific environmental conditions or concerns, actual or potential, noted on the subject property during the site inspection. Section 3.3.4 describes the physical characteristics of adjoining properties as they concern the potential or actual environmental condition of the subject property.

A Selected Site Features Map illustrating the general layout of the subject property and the locations of specific areas of concern (if any) is provided on Page 8, and photographs of the subject property are provided in Appendix A.

3.3.2 Physical Characteristics of the Subject Property

3.3.2.1 Property

The subject property is an irregularly-shaped 0.39-acre lot, which has approximately 125 feet of frontage on the southern side of Mill Street and extends approximately 225 feet to the south. Three multi-family residential buildings (Buildings A, B and C) are located on the northern portion, positioned west to east, respectively. A 1-story vacant commercial building (Building D) is located at the southwestern portion of the property. The remainder of the property is comprised of a paved parking area and an overgrown grassy area along the southern property border. Chain-link fences and wooden fences define portions of the eastern, western and southern property borders; remaining property lines are undefined.

3.3.2.2 Structures

Buildings A and C are 2.5-story wooden buildings with full basements and sloped roofs. Exterior walls are covered with vinyl siding and the roofs are covered with asphalt shingles. Building B is a 3-story masonry structure with a full basement and a flat roof. Exterior walls are brick and the roof is likely to be covered with asphaltic or rubber materials (note: the roof at Building B was inaccessible during the site inspection). All three buildings have 2-story additions at their southern portions, which have vinyl siding on exterior walls, and roofs covered with asphalt shingles and rubber materials. Historical Sanborn maps indicate the buildings were constructed as early as 1887 and have been used for residential purposes until the present day. Interior finishes include floors generally covered with wood and carpet, with some use of ceramic tiles in kitchen and bathroom areas (composite floor tiles were observed in a common hallway at Building C). Walls and ceilings are generally covered with plaster or wallboard.

Building D is a 1-story masonry building with a concrete slab foundation and an arched roof, likely to be covered with asphaltic or rubber materials (note: the roof was inaccessible during the site inspection). The building contains a small cellar at the northern portion. Exterior walls are painted concrete block and

WCD FILE: HP17096.10 Page 18 of 27



brick. Interior finishes include floors covered with concrete and ceilings covered with insulation panels. Walls are covered with wallboard or are concrete block. Historical Sanborn maps indicate the building was constructed sometime between 1913 and 1950 and was used as a clothing manufacturer until 1995 and an automotive repair facility from as early as 1986 until as recently as 2016.

Potable Water Supply

According to Assessor's Office records, potable water is obtained from the municipal water system. No water supply wells were noted on the subject property during the site inspection and no on-site uses of groundwater are known to exist for the subject property.

Sewage Disposal System

According to Assessor's Office records, the on-site structures are serviced by the municipal sewer system.

Heating/Cooling

The on-site residential structures are heated with hot water generated by oil-fired boilers, located in each of the basements. Cooling is provided by window-mounted air conditioning units. Oil-fired water heaters are located near the boilers.

Building D is not currently heated or cooled.

3.3.3 Specific On-Site Environmental Conditions

Debris Areas

Degraded building materials are present throughout the basements of Buildings B and C, and abandoned household items are present north of Building D and throughout the Building B basement. Degraded building materials are potential sources of materials containing lead and asbestos; no other materials observed are likely to represent a threat to the environmental integrity of the subject property.

Petroleum Storage

Four ASTs are located on the property as follows: two manifolded, 275-gallon fuel-oil ASTs at the eastern-central portion of the Building A basement; a 275-gallon fuel-oil AST at the northwestern corner of the Building B basement; and, a 275-gallon fuel-oil AST at the eastern-central portion of the Building C basement. These tanks appeared to be sound; however, slight surface corrosion was observed on all tanks and minor staining was observed on the ground beneath the AST at Building C. The AST at Building A was situated over an earth floor and a fuel line was observed going into the subsurface towards the onsite boiler. The fill ports and vent pipes servicing the ASTs are located at the eastern-central exterior wall of Building A, the northwestern exterior wall of Building B and the eastern-central exterior wall of Building C. No staining was noted on or near the fill port and vent pipe.

An in-ground fill port (labeled for fuel oil) is located near the north-central exterior wall of Building D; no vent pipe was observed during the site inspection. This fill port is likely associated with a UST. The capacity and status of this tank (abandoned, closed-in-place or removed) is unknown.

WCD FILE: HP17096.10 Page 19 of 27



Chemical Storage

Numerous small containers of paint products and a 5-gallon container of "automotive protective coating" were observed in Building D. The containers were stored above an impervious concrete ground surface and no evidence of a release (e.g. staining, odors, etc.) was noted during the site inspection. No other small quantities of chemical products, aboveground chemical storage tanks or indications of underground chemical storage tanks (e.g., fill ports or vent pipes) were observed on the subject property.

Asbestos-Containing Materials

Asbestos-containing materials (ACM) are those materials containing over 1% of any type of asbestos. Asbestos has been incorporated into a wide variety of building products based on its thermal and resilient qualities, including insulation, texture-finished ceiling and wall materials, sprayed- or troweled-on structural coverings, floor and ceiling tiles, wallboard systems, and siding and roofing materials. Although ACM are no longer used as extensively as they were prior to the 1970s (when the federal government began regulating and/or prohibiting the use of ACM in specific applications), asbestos may still be found in common building products used today. The presence or absence of asbestos within a material can only be determined through the physical analysis of material samples. According to available information, an asbestos survey of the subject property has not been conducted. A determination of potential ACM was limited to visual observations of readily accessible materials.

Suspect materials observed during the site inspection included: roofing, floor coverings, and wallboard systems. All materials appeared to be in good condition. Construction materials not readily observable during the site inspection (e.g., mastics, caulking, pipe insulation present within walls, etc.) could potentially contain asbestos.

Lead-Based Paint

Lead-based paint (LBP) is paint containing at least 0.5% lead by weight. The presence of LBP presents a risk of both environmental contamination and potential health impacts from inhalation and/or ingestion of paint dust or chips (lead in paint has been regulated since 1978). The presence or absence of lead in painted surfaces can only be determined through the physical analysis of material samples. According to Jacobs, a LBP survey of the subject property has not been conducted. The dates of construction of the onsite buildings indicate that LBP is likely to have been used during initial construction and/or subsequent maintenance work. Paint in poor condition was noted in portions of the basements and at portions of the exterior walls of Building D. All other painted surfaces observed during the site inspection were in good condition.

Wastewater Discharges

The term "wastewater" indicates water that: (1) is or has been used in an industrial or manufacturing process; (2) or is directly related to manufacturing, processing, or raw materials storage areas at an industrial plant; (3) or conveys or has conveyed sewage (water originating on or passing through or adjacent to a site, such as stormwater flows, is not generally considered to be wastewater). No evidence of wastewater discharges into drains, ditches, or streams on or adjacent to the property was observed during the site inspection.

WCD FILE: HP17096.10 Page 20 of 27



Interior Floor Drains/Sumps/Conduits

A floor drain and a trench drain that has been filled with concrete are located in Building D at the northern portion. No staining, odors, or other evidence of contamination was noted in or near any of the drains. Based on available information, this drain leads to the municipal sewer system. No other floor drains, sumps, or conduits to the subsurface were noted inside on-site structures.

Stormwater Management and Exterior Drains/Sumps/Conduits

No exterior stormwater catch basins, drains, sumps, or other potential significant conduits to the subsurface, or indications of liquid discharges into drains, ditches, or streams on or adjacent to the property, were observed on the subject property.

Staining/Corrosion/Leaks

No evidence of corrosion, leaks, or staining (indicative of an existing release, a past release, or a material threat of a release of any hazardous substances or petroleum products onto the subject property, including on-site structures and paved areas) was observed during the site inspection.

Topographic Irregularities

No overt topographic irregularities (e.g., sinkholes or berms) indicative of the presence of non-natural materials (including debris) in the subsurface were observed on the subject property.

Vegetative Features

No overt areas of stressed or dying vegetation indicative of the presence of contaminants in surface or subsurface soils were observed on the subject property.

Pits, Ponds, or Lagoons

No pits, ponds, or lagoons exhibiting evidence (e.g., discolored water, distressed vegetation, obvious wastewater discharge) of holding liquids or sludge containing hazardous substances or petroleum products were observed on the subject property.

Surface Waters

No surface water bodies are located on the subject property.

Odors

Slight petroleum odors were noted in the vicinity of the AST located in the basement of Building A and in the interior of Building D. No other unusual odors indicative of the presence of contamination were noted during the site inspection.

PCBs

Polychlorinated biphenyls (PCBs) were widely used in equipment such as transformers, capacitors, and hydraulic equipment until 1979 when the USEPA regulated their use in this capacity. No equipment likely to contain PCBs was noted on the subject property.

WCD FILE: HP17096.10 Page 21 of 27



3.3.4 Environmental Concerns at Adjoining and Nearby Properties

Adjoining and nearby properties were observed from the subject property and from public thoroughfares to identify any recognized environmental conditions or other potential environmental concerns. No conditions likely to significantly impact the subject property were observed during the site inspection.

3.4 On-Site Environmental Investigations

On-site environmental sampling was not conducted in conjunction with the Phase I ESA.

WCD FILE: HP17096.10 Page 22 of 27



4.0 FINDINGS, CONCLUSIONS AND RECOMMENDATIONS

WCD Group, LLC (WCD) has performed a Phase I Environmental Site Assessment in conformance with the scope and limitations of ASTM Practice E 1527-13 to identify recognized environmental conditions (RECs), historical RECs (HRECs) and/or other significant environmental liabilities resulting from or associated with the storage, use, transport, or disposal of hazardous or regulated materials at the property located at 302, 304 and 306 Mill Street, City of Poughkeepsie, Dutchess County, New York. Any exceptions to, or deletions from, this practice are described in Section 1.2 of this report.

Summary information regarding RECs is presented in Section 4.1. WCD's findings, conclusions and recommendations regarding RECs, other potential environmental liabilities associated with the property, and de minimis conditions are presented in Sections 4.2 through 4.5.

4.1 Recognized Environmental Conditions

Significant Data Gaps

The Environmental Professionals preparing this report have not identified any significant data gaps that affect their ability to identify RECs.

Overview of Identified RECs

This assessment has revealed evidence of the following RECs in connection with the property:

- Former manufacturing and commercial uses of Building D, including clothing manufacturing and automotive repair activities Sections 4.2 and 4.3
- Potential presence of an UST at Building D

 Section 4.4

Historical RECs

The following Historical RECs (HRECs) have been identified in connection with the property:

• Two closed NYSDEC spill events – Section 4.3

4.2 Site History

The subject property was developed with the current on-site residential buildings as early as 1887. The buildings have been used for residential purposes until the present day. Based on historical Sanborn maps and interviews with the property manager, Building D was constructed sometime between 1913 and 1950 and was used as a clothing manufacturer until 1995 and an automotive repair facility from as early as 1986 until as recently as 2016; the building has been vacant since that time.

No further investigation of historical records is recommended. It is recommended that a soil vapor survey be conducted at Building D to document any potential impacts that may have resulted from historical uses.

WCD FILE: HP17096.10 Page 23 of 27



Historical mapping information indicates the central portion of the property contained a structure that was part of Building B, and based on City of Poughkeepsie Assessor's office records, was likely demolished sometime in 1977. The potential exists that debris from the demolition of former on-site structures may be present in the subsurface (such debris could contain lead, asbestos, or other regulated materials).

Any future development activities at the property should be conducted with an awareness of the potential presence of subsurface debris and provision should be made for the proper management of any materials that warrant special handling.

4.3 Review of Regulatory Records

Two closed NYSDEC spill events are reported for Building B. Spill number 0610390 was reported for the subject property due to a release of fuel oil resulting from vandalized equipment. Database comments indicate a clean-up was completed and a report was submitted by "VazCo Comp". The spill file was closed approximately four months later meeting state cleanup standards. Database comments indicate spill number 0610444 was reported as a secondary spill resulting from an oil-delivery to an abandoned tank. The spill was reportedly contained in the basement and was closed the same day, meeting state cleanup standards. These spill events are unlikely to have significantly impacted the subject property. No adjoining or nearby properties were identified that are likely to impact the environmental integrity of the subject property.

No further investigation of regulatory records is recommended.

4.4. Current Site Conditions and General Environmental Concerns

An in-ground fill port (labeled for fuel oil) is located near the north-central exterior wall of Building D; no vent pipe was observed during the site inspection. This fill port is likely associated with an UST. The capacity and status of this tank (abandoned, closed-in-place or removed) is unknown.

It is recommended that a ground penetrating radar (GPR) survey be conducted around Building D to document the presence or absence of an UST.

Four ASTs are located on the property as follows: two manifolded, 275-gallon fuel-oil ASTs at the eastern-central portion of the Building A basement; a 275-gallon fuel-oil AST at the northwestern corner of the Building B basement; and, a 275-gallon fuel-oil AST at the eastern-central portion of the Building C basement. The tanks appeared to be sound and were noted to be free of signs of corrosion, staining or leakage.

It is recommended that all PBS tanks be periodically inspected and managed in accordance with applicable state and local regulations.

Slight petroleum odors were noted in the basement of Building A, which contained an earth floor and two manifolded ASTs with a partially buried fuel line.

It is recommended that soil borings be extended in the basement of Building A to document any potential petroleum impacts.

WCD FILE: HP17096.10 Page 24 of 27



4.5 De Minimis Conditions

An environmental condition is considered "de minimis" when that condition generally does not present a threat to human health or the environment and generally would not be the subject of an enforcement action if brought to the attention of appropriate government agencies. Conditions determined to be de minimis are not recognized environmental conditions. This assessment has revealed evidence of the following de minimis conditions in connection with the property:

Small quantities of paint products and common cleaning chemicals are stored on site; releases from these containers could potentially impact the property.

It is recommended that all chemical and paint products be properly stored within adequate secondary containment areas and that appropriate absorbent materials be maintained in all areas where releases could potentially occur.

Limited visual observations by WCD and the likely dates of building construction suggest that asbestos-containing materials (ACM) and lead-based paint (LBP) may be present. No surveys for ACM or LBP are known to have been conducted. Suspect ACM noted during the site inspection included roofing, siding, floor coverings and wallboard systems. Other building construction materials not readily observable during the site inspection (e.g., mastics, pipe insulation present within walls, etc.) could also contain asbestos. Paint in poor condition was noted in portions of all basements and on portions of the exterior walls of Building D.

No further investigation is recommended. Any suspect material encountered during maintenance, renovation, or demolition activities should be tested for asbestos or lead, or, in the absence of analytical data, be treated as though it contained asbestos or lead. All maintenance, renovation, or demolition activities should be conducted in accordance with applicable regulations.

Degraded building materials are present throughout the basements of Buildings B and C, and abandoned household items are present north of Building D and throughout the Building B basement. Degraded building materials are potential sources of materials containing lead and asbestos.

It is recommended that debris materials be segregated into appropriate waste streams (i.e., those which can be disposed of as non-regulated solid waste and those which require special handling) and be disposed of off-site, in accordance with any applicable local, state and federal regulations.

WCD FILE: HP17096.10 Page 25 of 27



5.0 SOURCES OF INFORMATION

5.1 Maps and Documents

Environmental Data Resources, Inc. (EDR), City Directory Abstract, 1942, 1948, 1963, 1965, 1970, 1975, 1977, 1982, 1987, 1992, 1995, 2000, 2005, 2010 and 2014

EDR, Regulatory Database Report, May 2, 2018

EDR, Sanborn Fire Insurance Company Maps dated 1887, 1895, 1913, 1950, 1952, 1984 and 1990

LCS, Inc., Limited Due Diligence: Transaction Screen Report, dated July 5, 2011

New York State Department of Environmental Conservation, Freshwater Wetlands Map of the Poughkeepsie, New York Quadrangle, accessed online April 13, 2018 via Environmental Resource Mapper at dec.ny.gov

United States Department of Agriculture, Natural Resources Conservation Service, Soil Survey for Dutchess County, New York, accessed online via websoilsurvey.sc.egov.usda.gov

United States Department of the Interior National Wetlands Inventory Map of the Poughkeepsie, New York, Quadrangle, accessed online April 13, 2018 via fws.gov/wetlands/Data/Mapper.html

United States Geological Survey (USGS) Topographic Map of the Poughkeepsie,, New York Quadrangle, dated 1995, digital image provided by MyTopo.com

University of the State of New York, Geologic Map of New York, Fisher, *et al.*, editors (dated 1970, reprinted 1995) and Surficial Geologic Map of New York, D. Cadwell, editor (dated 1989), Lower Hudson Sheets

5.2 Local Agency Records

City of Poughkeepsie Assessor's Office records, reviewed June 12, 2018

City of Poughkeepsie Building Department records, reviewed June 12, 2018

NYSDEC Region 3 records, requested May 2, 2018

Dutchess County Department of Health (DCDOH) records, requested May 2, 2018

5.3 Communications

Roy Jacobs, representing Colonial Property Management, June 21, 2018

NYSDEC Region 3 FOIL response officer, May 7, 2018

Peter Marlow, DCDOH Supervising Public Health Engineer, May 2, 2018

WCD FILE: HP17096.10 Page 26 of 27



6.0 ENVIRONMENTAL PROFESSIONAL STATEMENT

The following statements are required by 40 CFR 312.21(d) of the environmental professional(s) responsible for conducting and preparing the Phase I Environmental Site Assessment report.

I declare that, to the best of my professional knowledge and belief, I meet the definition of Environmental Professional as defined in §312.10 of 40 CFR 312.

and

I have the specific qualifications based on education, training, and experience to assess a property of the nature, history, and setting of the subject property. I have developed and performed the all appropriate inquiries in conformance with the standards and practices set forth in 40 CFR Part 312.

Paul H. Ciminello Executive Vice President WCD Group, LLC

Paul & Catto

OUALFIED ENVIRONMENTAL PROFESSIONAL DO SALES OF THE PROFESSIONAL DO SALES

Scott Spitzer
Director of Environmental Investigations
WCD Group, LLC

WCD FILE: HP17096.10 Page 27 of 27



APPENDIX A

Site Photographs





1. 302 Mill Street (Building A), looking south from Mill Street



2. 304 and 306 Mill Street (Buildings B and C, respectively), looking south from Mill Street





3. Vacant commercial building (Building D) with abandoned household items, looking south from Building A



4. Rear of property, looking north





5. Fill port and vent pipe at eastern-central exterior wall of Building A, servicing an interior aboveground storage tank (AST)




6. Two manifolded, 275-gallon fuel-oil ASTs, near eastern-central interior wall of Building A basement





7. Partially buried fuel lines, eastern-central portion of Building A basement



8. Typical bedroom, Building A





Fill port and vent pipe at northwestern exterior wall of Building B, servicing an interior AST



10. 275-gallon fuel-oil AST, northwestern corner of Building B basement





11. Typical degrading building materials, Building B basement



12. Typical apartment interior, Building B





13. Fill port and vent pipe at eastern-central exterior wall of Building C, servicing interior AST



14. 275-gallon fuel-oil AST, eastern-central portion of Building C basement





15. Typical degraded building materials, Building C basement



16. Typical apartment interior, Building C





17. Fill port servicing a likely underground storage tank, near northeastern exterior wall of Building D



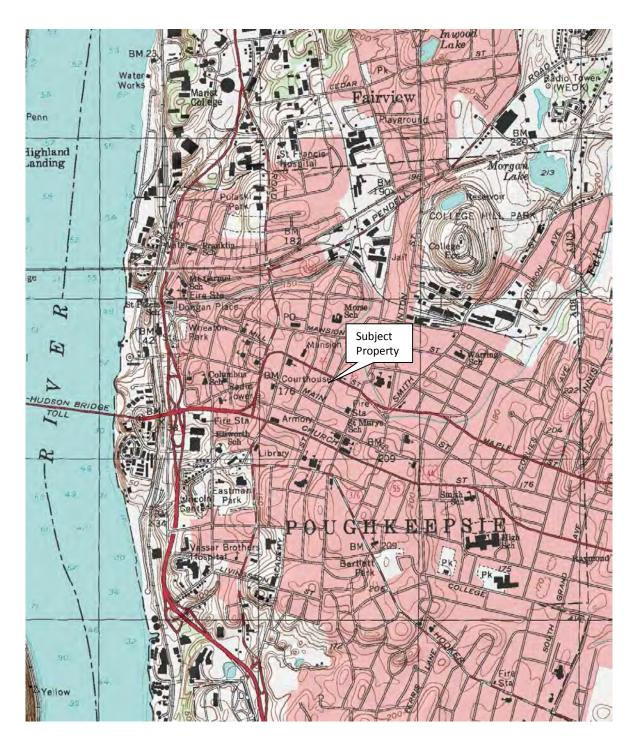
18. Interior of Building D, looking north



APPENDIX B

Physical-Setting Maps





Source: USGS Topographic Map of the Poughkeepsie, New York Quadrangle, dated 1995 digital image provided by MyTopo.com

U.S.G.S. Topographic Map

302, 304 and 306 Mill Street City of Poughkeepsie Dutchess County, New York



File No: HP17096.10

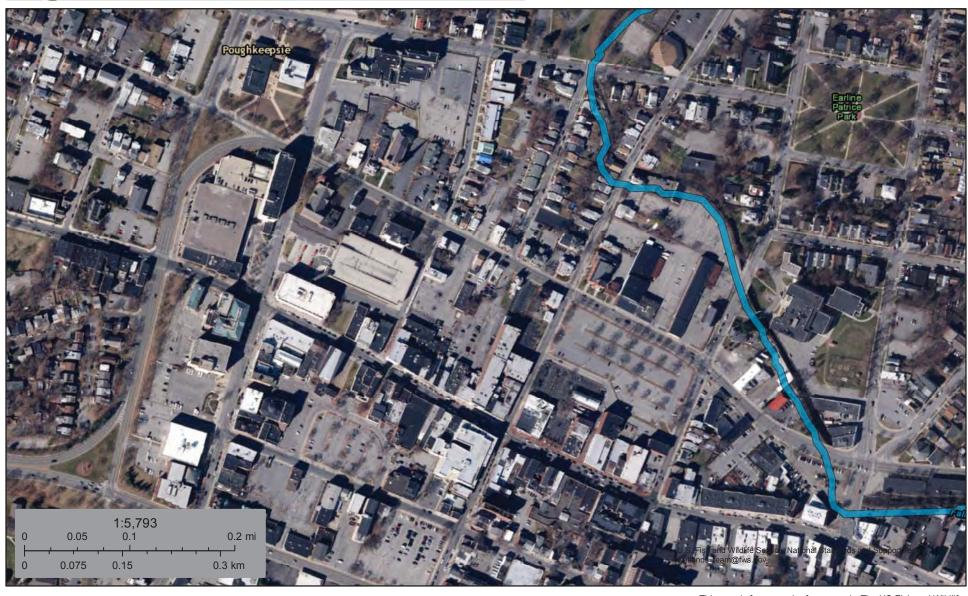
June 2018

Scale: 1:24000

U.S. Fish and Wildlife Service

National Wetlands Inventory

HP17096.10



April 13, 2018

Wetlands

Estuarine and Marine Deepwater

Estuarine and Marine Wetland

Freshwater Emergent Wetland

Freshwater Forested/Shrub Wetland

Freshwater Pond

Lake

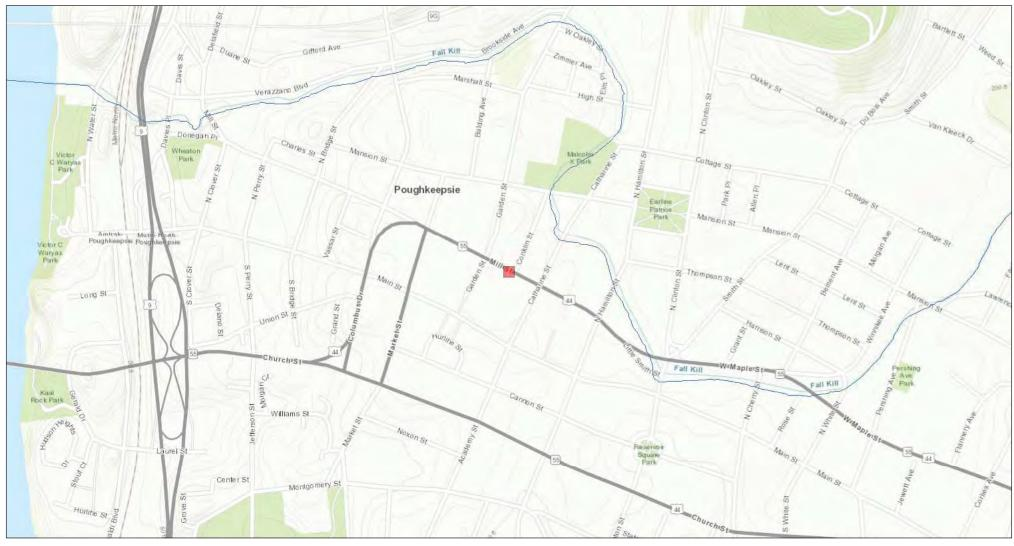
Other

Riverine

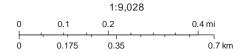
Othe

This map is for general reference only. The US Fish and Wildlife Service is not responsible for the accuracy or currentness of the base data shown on this map. All wetlands related data should be used in accordance with the layer metadata found on the Wetlands Mapper web site.

HP17096.10



April 13, 2018



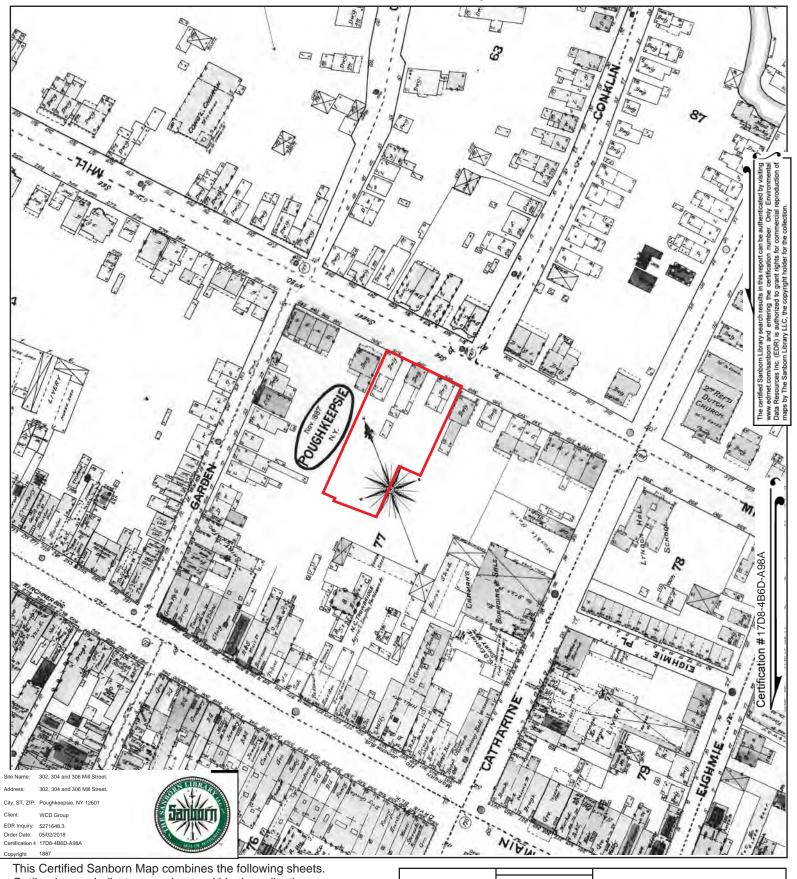
Sources: Esri, HERE, Garmin, Intermap, increment P Corp., GEBCO, USGS, FAO, NPS, NRCAN, GeoBase, IGN, Kadaster NL, Ordnance Survey, Esri Japan, METI, Esri China (Hong Kong), swisstopo, © OpenStreetMap contributors, and the GIS User Community



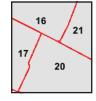
APPENDIX C

Sanborn Fire Insurance Maps

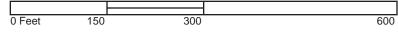








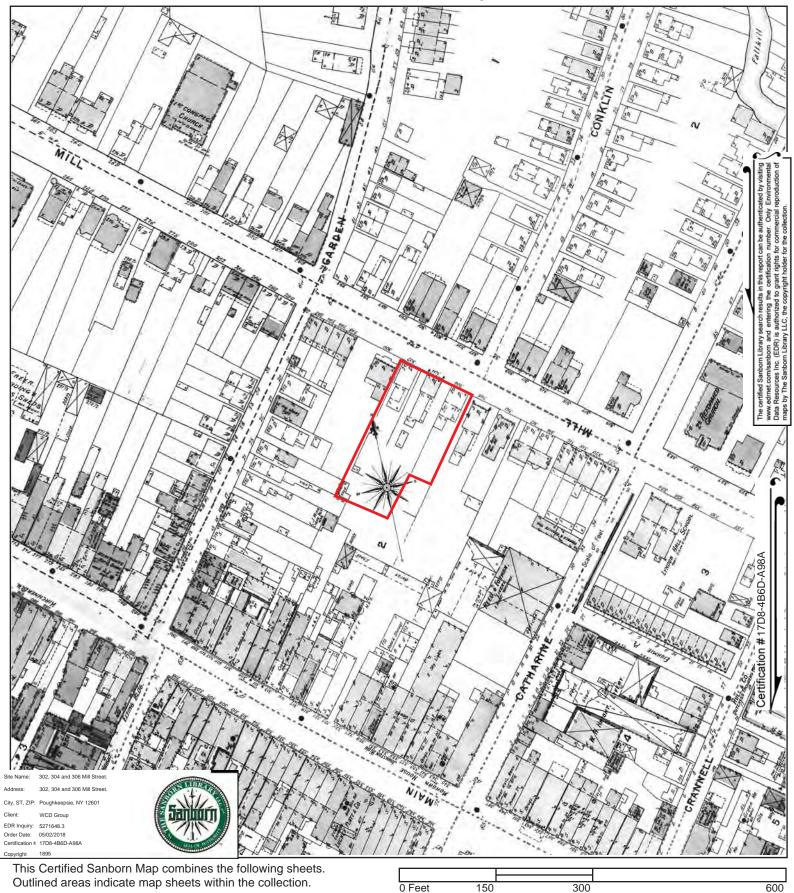
Volume 1, Sheet 16 Volume 1, Sheet 21 Volume 1, Sheet 20 Volume 1, Sheet 17











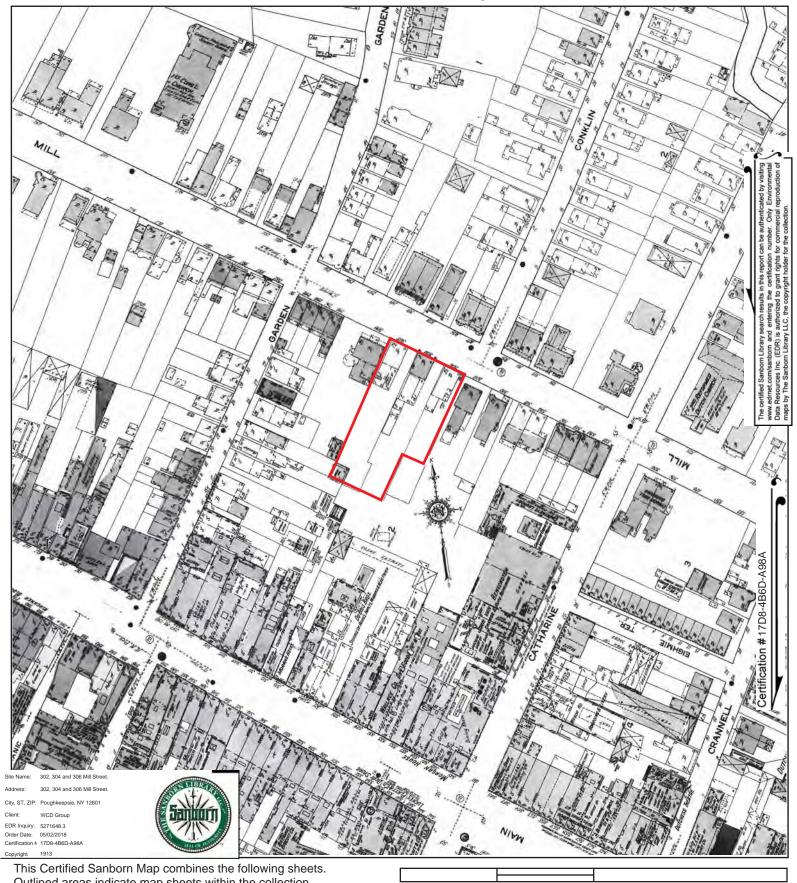




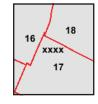
Volume 1, Sheet 20 Volume 1, Sheet 22 Volume 1, Sheet 21 Volume 1, Sheet 21



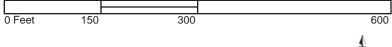








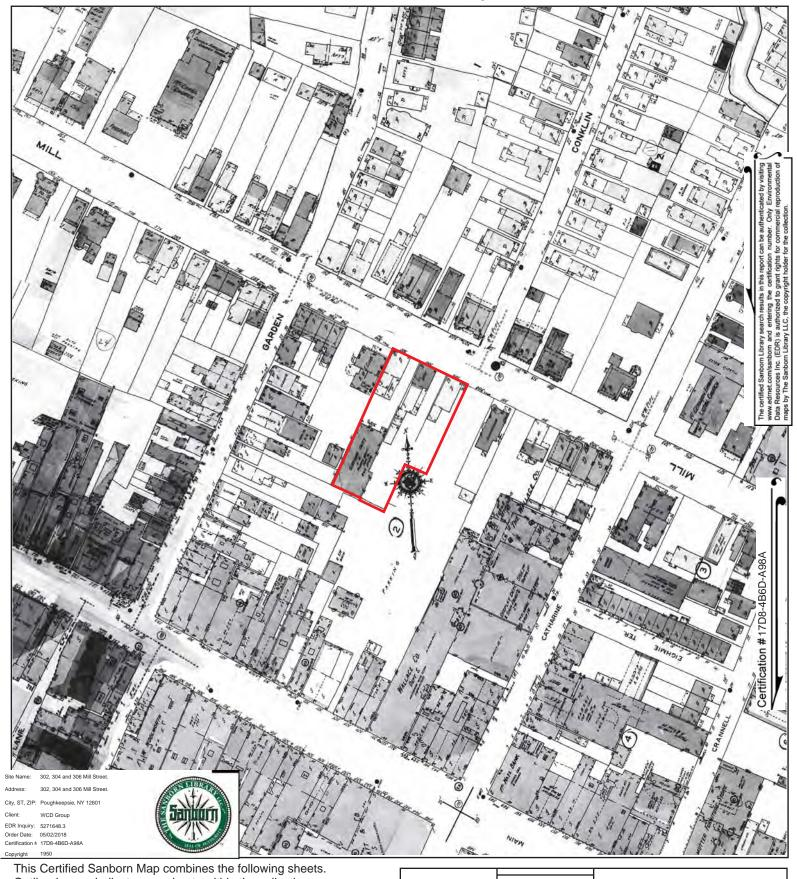
Volume 1, Sheet 18 Volume 1, Sheet 17 Volume 1, Sheet 16 Volume 1, Sheet xxxx



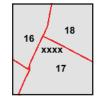


5271648 - 3

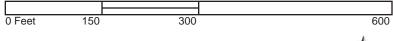








Volume 1, Sheet 18 Volume 1, Sheet 17 Volume 1, Sheet 16 Volume 1, Sheet xxxx

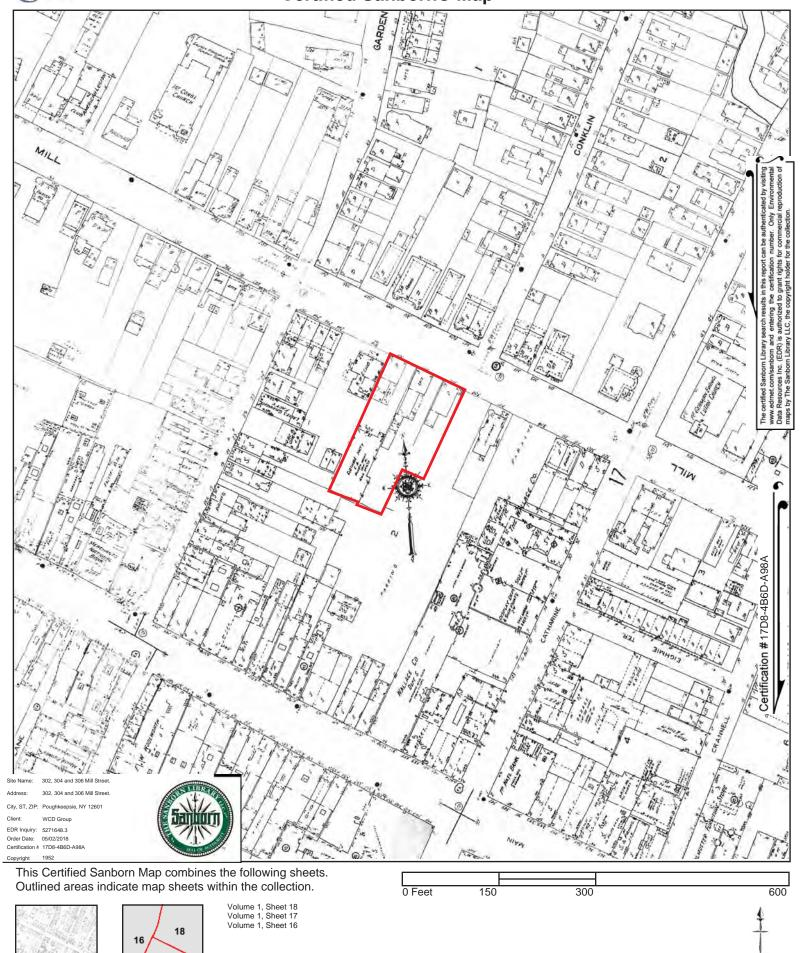




5271648 - 3

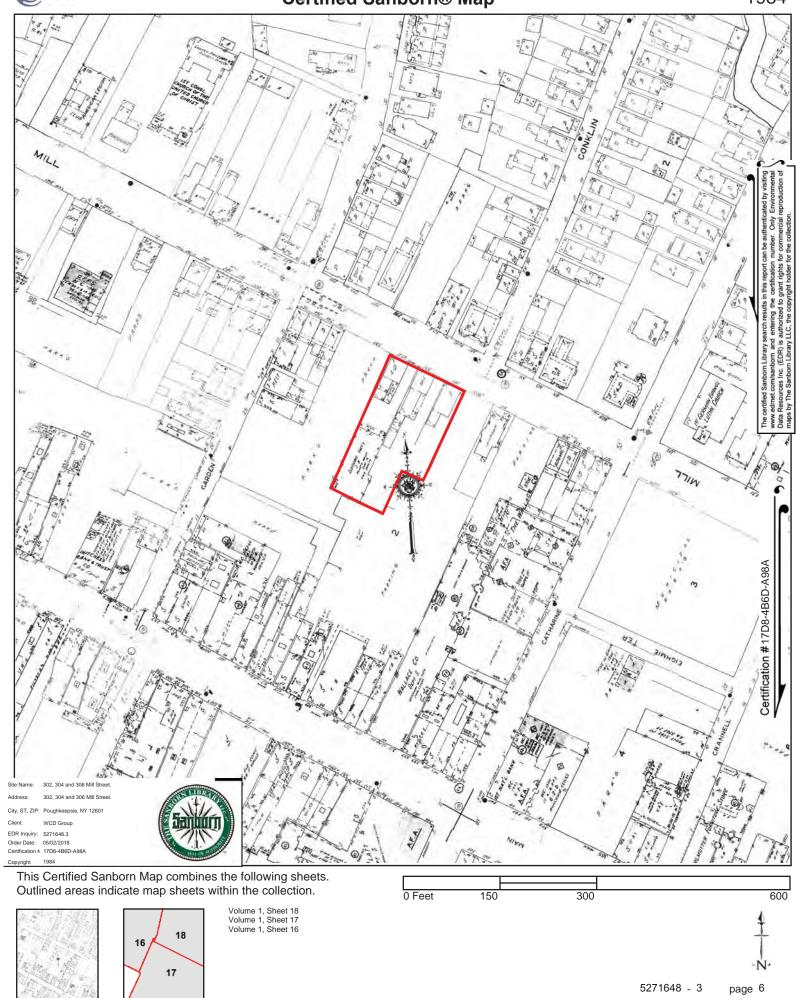


17

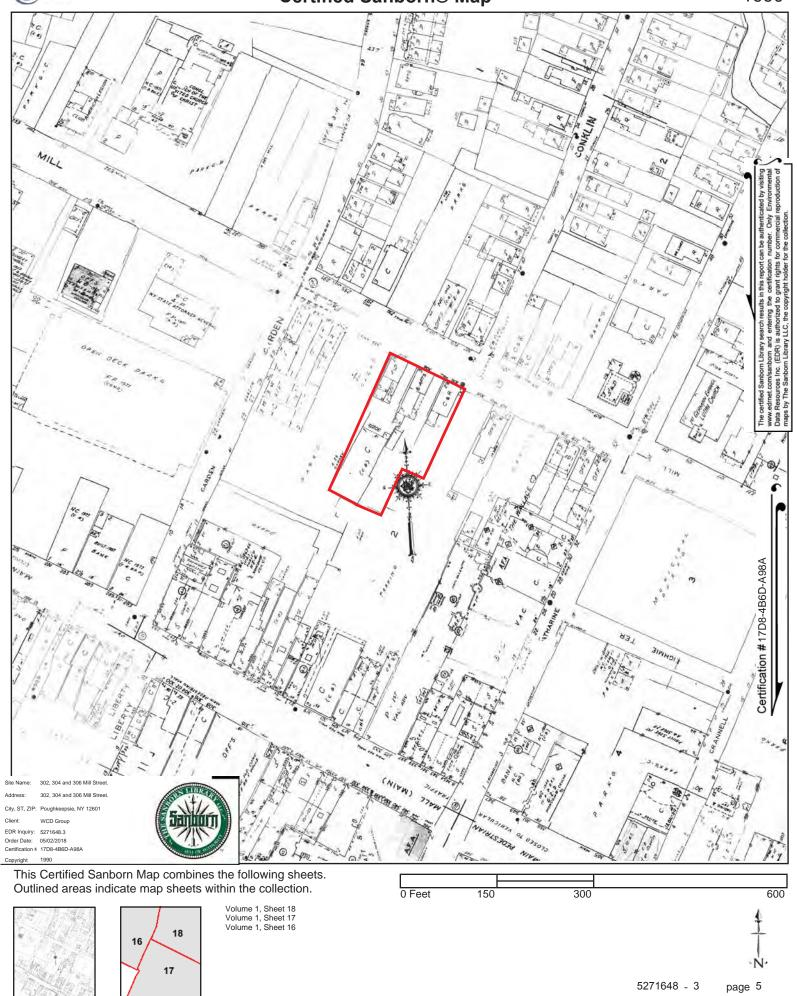


5271648 - 3 page 7











APPENDIX D

City Directories

302, 304 and 306 Mill Street. 302, 304 and 306 Mill Street. Poughkeepsie, NY 12601

Inquiry Number: 5271648.5

May 07, 2018

The EDR-City Directory Image Report



TABLE OF CONTENTS

SECTION

Executive Summary

Findings

City Directory Images

Thank you for your business.Please contact EDR at 1-800-352-0050 with any questions or comments.

Disclaimer - Copyright and Trademark Notice

This Report contains certain information obtained from a variety of public and other sources reasonably available to Environmental Data Resources, Inc. It cannot be concluded from this Report that coverage information for the target and surrounding properties does not exist from other sources. NO WARRANTY EXPRESSED OR IMPLIED, IS MADE WHATSOEVER IN CONNECTION WITH THIS REPORT. ENVIRONMENTAL DATA RESOURCES, INC. SPECIFICALLY DISCLAIMS THE MAKING OF ANY SUCH WARRANTIES, INCLUDING WITHOUT LIMITATION, MERCHANTABILITY OR FITNESS FOR A PARTICULAR USE OR PURPOSE. ALL RISK IS ASSUMED BY THE USER. IN NO EVENT SHALL ENVIRONMENTAL DATA RESOURCES, INC. BE LIABLE TO ANYONE, WHETHER ARISING OUT OF ERRORS OR OMISSIONS, NEGLIGENCE, ACCIDENT OR ANY OTHER CAUSE, FOR ANY LOSS OR DAMAGE, INCLUDING. WITHOUT LIMITATION, SPECIAL, INCIDENTAL, CONSEQUENTIAL, OR EXEMPLARY DAMAGES. ANY LIABILITY ON THE PART OF ENVIRONMENTAL DATA RESOURCES, INC. IS STRICTLY LIMITED TO A REFUND OF THE AMOUNT PAID FOR THIS REPORT. Purchaser accepts this Report "AS IS". Any analyses, estimates, ratings, environmental risk levels or risk codes provided in this Report are provided for illustrative purposes only, and are not intended to provide, nor should they be interpreted as providing any facts regarding, or prediction orforecast of, any environmental risk for any property. Only a Phase I Environmental Site Assessment performed by an environmental professional can provide information regarding the environmental risk for any property. Additionally, the information provided in this Report is not to be construed as legal advice.

Copyright 2017 by Environmental Data Resources, Inc. All rights reserved. Reproduction in any media or format, in whole or in part, of any report or map of Environmental Data Resources, Inc. or its affiliates is prohibited without prior written permission.

EDR and its logos (including Sanborn and Sanborn Map) are trademarks of Environmental Data Resources, Inc. or its affiliates. All other trademarks used herein are the property of their respective owners.

EXECUTIVE SUMMARY

DESCRIPTION

Environmental Data Resources, Inc.'s (EDR) City Directory Report is a screening tool designed to assist environmental professionals in evaluating potential liability on a target property resulting from past activities. EDR's City Directory Report includes a search of available city directory data at 5 year intervals.

RECORD SOURCES

EDR's Digital Archive combines historical directory listings from sources such as Cole Information and Dun & Bradstreet. These standard sources of property information complement and enhance each other to provide a more comprehensive report.

EDR is licensed to reproduce certain City Directory works by the copyright holders of those works. The purchaser of this EDR City Directory Report may include it in report(s) delivered to a customer. Reproduction of City Directories without permission of the publisher or licensed vendor may be a violation of copyright.



RESEARCH SUMMARY

The following research sources were consulted in the preparation of this report. A check mark indicates where information was identified in the source and provided in this report.

<u>Year</u>	Target Street	Cross Street	<u>Source</u>
2014	$\overline{\checkmark}$	$\overline{\checkmark}$	EDR Digital Archive
2010	$\overline{\checkmark}$	$\overline{\checkmark}$	EDR Digital Archive
2005	$\overline{\checkmark}$	$\overline{\checkmark}$	EDR Digital Archive
2000	$\overline{\checkmark}$	$\overline{\checkmark}$	EDR Digital Archive
1995	$\overline{\checkmark}$	$\overline{\checkmark}$	EDR Digital Archive
1992	$\overline{\checkmark}$	$\overline{\checkmark}$	EDR Digital Archive
1987	$\overline{\checkmark}$	$\overline{\checkmark}$	EDR Digital Archive
1982	$\overline{\checkmark}$	$\overline{\checkmark}$	EDR Digital Archive
1977	$\overline{\checkmark}$	$\overline{\checkmark}$	EDR Digital Archive
1975	$\overline{\checkmark}$	$\overline{\checkmark}$	Polk's City Directory
1970	$\overline{\checkmark}$	$\overline{\checkmark}$	Polk's City Directory
1965	$\overline{\checkmark}$	$\overline{\checkmark}$	Polk's City Directory
1963	$\overline{\mathbf{V}}$	$\overline{\checkmark}$	Polk's City Directory
1948	$\overline{\checkmark}$	$\overline{\checkmark}$	Polk's City Directory
1942	\square		Polk's City Directory

EXECUTIVE SUMMARY

Year Target Street Cross Street Source

FINDINGS

TARGET PROPERTY STREET

302, 304 and 306 Mill Street. Poughkeepsie, NY 12601

<u>Year</u>	<u>CD Image</u>	<u>Source</u>
MILL ST		
2014	pg A2	EDR Digital Archive
2010	pg A5	EDR Digital Archive
2005	pg A9	EDR Digital Archive
2000	pg A11	EDR Digital Archive
1995	pg A13	EDR Digital Archive
1992	pg A16	EDR Digital Archive
1987	pg A18	EDR Digital Archive
1982	pg A20	EDR Digital Archive
1977	pg A22	EDR Digital Archive
1975	pg A27	Polk's City Directory
1970	pg A30	Polk's City Directory
1970	pg A31	Polk's City Directory
1965	pg A34	Polk's City Directory
1965	pg A35	Polk's City Directory
1963	pg A38	Polk's City Directory
1948	pg A41	Polk's City Directory
1942	pg A44	Polk's City Directory

5271648-5 Page 3

FINDINGS

CROSS STREETS

<u>Year</u>	CD Image	Source
MAIN ST		
2014	pg. A1	EDR Digital Archive
2010	pg. A3	EDR Digital Archive
2005	pg. A7	EDR Digital Archive
2000	pg. A10	EDR Digital Archive
1995	pg. A12	EDR Digital Archive
1992	pg. A15	EDR Digital Archive
1987	pg. A17	EDR Digital Archive
1982	pg. A19	EDR Digital Archive
1977	pg. A21	EDR Digital Archive
1975	pg. A23	Polk's City Directory
1975	pg. A24	Polk's City Directory
1975	pg. A25	Polk's City Directory
1975	pg. A26	Polk's City Directory
1970	pg. A28	Polk's City Directory
1970	pg. A29	Polk's City Directory
1965	pg. A32	Polk's City Directory
1965	pg. A33	Polk's City Directory
1963	pg. A36	Polk's City Directory
1963	pg. A37	Polk's City Directory
1948	pg. A39	Polk's City Directory
1948	pg. A40	Polk's City Directory
1942	pg. A42	Polk's City Directory
1942	pg. A43	Polk's City Directory

5271648-5 Page 4



Target Street

Cross Street

<u>Source</u>

EDR Digital Archive

MAIN ST 2014

299	2 FAT CATS INC
	DEFAZIO & ZEIDAN LAW PC
	LIMOUSINE BY AJ INC
	ZEIDAN RAJI
300	911 UNIFORMS
302	CHROME ENTERPRISES INC
303	BRZ BOOGIEREZ LLC
304	QUAKER ABSTRACT INC
	QUAKER PREMIER
306	SPECTRUM EDU SOLUTIONS LLC
	SPECTRUM GRAPHICS & PRINT
307	ARTIST PALATE
309	GATEWAY TO ENTREPR TOMORR INC
	MCR BUSINESS SOLUTIONS
313	CHINA DOLL
315	PK DELI AND CONVENIENCE INC
316	FERRARO J P
	LEVINE HOFSTETTER & FRANGK
	NML AUSTIN E HODGKINS AGC
317	317 MAIN MALL CORP
	BUDNIK ROY T & ASSOCIATES
	MIDHUDSON HERITAGE CENTER
319	A4 INTERNATIONAL ENT LLC
	BARRETT CREEK ESTATES INC
	FORSONS REALTY CORP
	HANKIN HNIG STALL CAPLICKI LLP
	JEWISH LUBAVITCH OUTREACH CENT
	MICROCOMPUTER OFFICE CONNECTNS
	ROSE GARDENS CONDOMINIUM ASSOC
	TOWN & COUNTRY CONDO ASSN
320	SMART SATELLITE & MORE INC
322	MY PLACE RESTAURANT
324	SEJAL PHARMACY INCORPORATED
325	BROKEN BRANCH PROPERTIES INC
	LITERACY CONNECTIONS DC INC
	PROLITERACY WORLDWIDE
	QUEEN CITY ABSTRACT CORP
	WALNUT LANE MANAGEMENT CORP
327	EXPEDIENT MORTGAGE LLC
328	LA INTERNACIONAL
	SERVICE COMMUNICATION INTERNAT
329	CAVIGLIA MARCO ATTY
	KEY CONSTRUCTION SERVICES LLC

Target Street Cross Street Source

→ EDR Digital Archive

MILL ST 2014

272	OCONNOR MCGUINESS CNTE	
212	RIZZO AND KELLY	
	SPIEGEL BROWN FICHERA COTE LLP	
289	289 MILL STEET CORP	
200	D & G MILL HOUSE INC	
291	NEIGHBORWORKS HOMEOWNERSHIP OF	
295	ENDERLEY KELLEY M LAW OFFICES	
255	SERINO MARK	
296	RY ENTERPRISES	
297	ASSOCIA NEW YORK	
231	ASSOCIA ONCALL	
	BARCLAY MANOR CONDOMINUMS	
	COLONIAL SPRINGS CONDO AS	
	EAST FISHKILL REALTY INC	
	GEORGETOWN SQUARE OF POUGHKEEP	
	HYDE PARK CONDOMINIUM	
	JPMORGAN CHASE BANK NAT ASSN	
	PASHA REALTY INC	
	PATTERSON VILLAGE CONDOMINIUMS	
	RACQUET CLUB C O RIVER MG	
	RIVER MANAGEMENT DEV & RLTY	
	SINGH DBL INC	
	WISNER PROFESSIONAL BUILDING	
303	DON AND WALT SUTTON BLDRS INC	
303	LAW OFFICE OF GERALD SLATE	
	MAURI ASSOCIATES ARCHITECTS PC	
305	CORTLAND PARK ASSOCIATES	
303	HUDSON RIVER HOUSING INC	
309	RIVERA JULIUS	
309	SATZ & KIRSHON ATTYS AT LAW PC	
310	310 MILL ASSOCIATES	
310	BARRY KEVIN P ATTY	
311	COMPREHNSV DOC MGT SOLTNS LTD	
311	KIRSHON & COMPANY PC	
313	CANNON STREET GP INC	
313	HRH NEIGHBORHOOD HOUSING DEVEL	
	HUDSON RIVER HOUSING INC	
319	A&K ASSOCS	
313	SEDORE AND CO	
	SKA WEALTH MANAGEMENT INC	
320	ST LAWRENCE PROPERTIES LLC	
327	SHOLES & MILLER LLP	
JZ1	SHOLLO & MILLLIN LLI	

MAIN ST 2010

299	2 FAT CATS INC
299	BEP RESTAURANT CORPORATION
	JACK DKIN JR MEM GOLF FUND INC
	KATHLEEN SCHMAND FOUNDATION
	LILY INDUSTRIES INC
	LIMOUSINE BY AJ INC
	MCGAW RONALD J
	MOORE PATRICK F
	PEOPLES MORTGAGE CORP
	WALLACE & WALLACE LLP
	ZEIDAN RAJI
300	911 UNIFORMS
302	CHROME ENTERPRISES INC
302	TEMPTATIONS
304	QUAKER ABSTRACTINC
001	QUAKER PREMIER
305	CANVAS
000	THYME 4 FOOD INC
306	PRONTO PRINTER
	SPECTRUM GRAPHICS & PRINT
307	A AMERICAN HOME SECURITY SYS
	ALARM SYSTEMS
	ARTIST PALATE
	BURGLAR ALARM SYSTEMS
	DEBT ADJUSTERS
	FIRE ALARM SYSTEMS
	HOME ALARM SYSTEMS
	SECURITY SYSTEM INSTALLATION
309	GATEWAY TO ENTREPR TOMORR INC
	MCR BUSINESS SOLUTIONS
	NEW YORK DEVELOPMENT NETWORK
311	DUTCHESS CARD CO INC
313	POWERLINK INCORPORATED
	PROPERTY MANAGEMENT SOLUTIONS
	SONO TEK CORP
315	GINDER
	SMDS FOOD SERVICES LTD
316	BAIRD ROBERT W & CO INC
	BMC NORWICH INC
	D & L CRAFT ENTERPRISES INC
	FERRARO J P
	HODGKIN AUSTINS INSURANCE
	JOSEPH A SMALL
	LEVINE HOFSTETTER & FRANGK
	NML AUSTIN E HODGKINS AGC
0.4-	PSAC INC
317	317 MAIN MALL CORP
040	BUDNIK ROY T & ASSOCIATES
319	308 MILL CORPORATION
	ANN CLAIRE CONSTRUCTION CORP

Target Street Cross Street Source

- ✓ EDR Digital Archive

MAIN ST 2010 (Cont'd)

319	BARRETT CREEK ESTATES INC BOWER REALTY ASSOCIATES INC BULL & BUDDHA LLC FORSONS REALTY CORP HANKIN HNIG STALL CAPLICKI LLP JEWISH LUBAVITCH OUTREACH CENT MLR ENTERPRISES OF HUDSON VLY PABS CONSTRUCTION CONS INC
	ROSE GARDENS CONDOMINIUM ASSOC
	SUTTON NORTH CONDOMINIUM ASSOC
	TODD HILL ASSOC INC
	TOWN & COUNTRY CONDO ASSN
320	HUBBELL REALTY SERVICES INC
324	SEJAL PHARMACY INCORPORATED
325	BROKEN BRANCH PROPERTIES INC
	LITERACY CONNECTIONS DC INC
	MOLLICA PAUL L ESQ
	PROLITERACY WORLDWIDE
	SMOOKLER LYNN M ATTORNEY
327	EXPEDIENT MORTGAGE LLC
328	SERVICE COMMUNICATION INTERNAT
329	ALMA REALITY
	BECK ANTHONY I
	CAVIGLIA MARCO ATTY
	EMERY & WEBB INC
	VALVO RICHARD

Target Street	Cross Street	<u>Source</u>
✓	_	FDR Digital Archive

MILL ST 2010

	MILL OI	2010
272	EXURBAN ABSTRACT CORP	
	MID-HUDSON BICYCLE CLUB INC	
	RIZZO AND KELLY	
	SPIEGEL BROWN FICHERA COTE LLP	
	TRUE NORTH THEATRE PROJECT	
289	289 MILL STEET CORP	
	D & G MILL HOUSE INC	
295	MIX CONSTRUCTION CO INC	
	SERINO MARK	
296	RY ENTERPRISES	
297	A J SCACCIA REAL ESTATE INC	
	AMERICANS MBLZED TO END NRCOTC	
	BANK OF NEW YORK	
	EAST FISHKILL REALTY INC	
	ENVOY PLAZA CONDOMINIUM RIVER	
	JUDDS BRIDGE FARMS LTD	
	RACQUET CLUB C O RIVER MG	
	RIVER MANAGEMENT DEV & RLTY	
	SINGH DBL INC	
	VILLAS LAGRANGE OR DUTCHESS	
	WILDFLOWER HILLS HOMEOWNERS	
303	CRESTWOOD ENTERPRISES INC	
000	DON AND WALT SUTTON BLDRS INC	
	HOOKAH PALACE INC	
	LEO M RITTER ATTORNEY AT LAW	
	MAURI ASSOCIATES ARCHITECTS PC	
	SLATE JEROLD S	
	SURACI DENNIS A	
305	CORTLAND PARK ASSOCIATES	
309	BRIGHT BGINNINGS FMLY SVCS INC	
	BRITTNY CONSTRUCTION CO INC	
	RIVERA JULIUS ATTORNEY	
	SATZ & KIRSHON ATTYS AT LAW PC	
310	310 MILL ASSOCIATES	
	AB SETTLEMENT CORP	
	BARRY KEVIN P ATTY	
	NEW LIFE SHOWS INC	
	TOMLINS RONALD R	
311	COMPREHNSV DOC MGT SOLTNS LTD	
	DAVID R SHRON	
	ELENA C CHERNICK	
	FROST MEMORIAL FUND INC	
	KIRSHON & COMPANY PC	
	LINPHEN ASSOCIATES INC	
	STEPHEN A KIRSHON	
313	CANNON STREET GP INC	
	HRH NEIGHBORHOOD HOUSING DEVEL	
	HUDSON RIVER HOUSING INC	
319	A&K ASSOCS	
	SEDORE AND CO	

Target Street	Cross Street	<u>Source</u>
✓	-	EDR Digital Archive

	· -		EDR Digital Archive	
	MILL ST	2010	(Cont'd)	
319	SKA WEALTH MANAGEMENT INC			
320	ST LAWRENCE PROPERTIES LLC			
322	DUTCHES COUNTY BARR ASSN INC			
325	SENIOR CITIZENS MULTI SVCE CEN			
327	FIRST EVANGELICAL LUTHERAN CH			
	SHOLES & MILLER LLP			

Target Street Cross Street Source
- Source EDR Digital Archive

MAIN ST 2005

,	299	2 FAT CATS INC
-	299	AJD FORESTRY CORP
		KATHLEEN SCHMAND FOUNDATION
		LIMOUSINE BY AJ INC
		MOORE PATRICK F
		PEOPLES MORTGAGE CORP
	200	WALLACE & WALLACE LLP
	300	911 UNIFORMS
	302	CHROME RESTAURANT & NIGHT CLUB
		RED BAR
	304	M V FINANCIAL SERVICE INC
	306	SPECTRUM GRAPHICS & PRINT
	309	H&D PROPERTIES LTD
	311	DUTCHESS CARD CO INC
(313	HEATHER KITCHEN ESQ
		HOME FUNDING FINDERS
		PROPERTY MANAGEMENT SOLUTIONS
		SNEERINGER MONAHAN PROBOST
		SONO TEK CORP
	315	DAILY GRINDER
3	316	BAIRD ROBERT W & CO INC
		BEAT WEEKLY
		FERRARO J P
		HODGKIN AUSTINS INSURANCE
		INVESTORS DISCOUNT CORPORATION
		LEVINE HOFSTETTER & FRANGK
		NML AUSTIN E HODGKINS AGC
		RYAN BECK & CO
		TURNKEY PROPERTY MANAGEMENT
3	317	317 MAIN MALL CORP
		BUDNIK ROY T & ASSOCIATES
3	319	308 MILL CORPORATION
		ANN CLAIRE CONSTRUCTION CORP
		BARRETT CREEK ESTATES INC
		BOWER REALTY ASSOCIATES INC
		DAK DEVELOPERS INC
		DMK PROPERTIES LLC
		EXCESS BAGGAGE LLC
		FORSONS REALTY CORP
		HANKIN HNIG STALL CAPLICKI LLP
		HF EQUITIES INC
		JDW LLC
		KANKIN HANIG STALL KAPLICKI
		MLR ENTERPRISES OF HUDSON VLY
		P & D ELECTRIC OF HUDSON VLY
		REILLY HOMES CONSTRUCTION
		ROSE GARDENS CONDOMINIUM ASSOC
		SUTTON NORTH CONDOMINIUM ASSOC
		TODD HILL ASSOC INC
		TOWN & COUNTRY CONDO ASSN

Target Street Cross Street Source
- Source EDR Digital Archive

MAIN ST 2005 (Cont'd)

	MAIN ST	2005	(Cont'd)
320	HUBBELL REALTY SERVICES INC		
020	STRATEGIC ALLIANCE LLC		
322	PIRRAGLIA NICHOLAS		
325	BROKEN BRANCH PROPERTIES INC		
328	328 MAIN MALL INC		
	LA INTERNACIONAL SERVICE COMMUNICATION INTERNAT		
329	EMERY & WEBB INC		
	EMERY WEBB STEARNS INSUR AGCY		
	STEARNS AGENCY INC		

Target Street Cross Street Source

→ EDR Digital Archive

MILL ST 2005

272	ACARD BRIANT
	AMERICAN LEGAL SUPPORT SERVICE
	DUTCHESS COUNTY BAR ASSN
	RIZZO AND KELLY
000	SPIEGEL FCHERA BROWN ACARD LLP
289	D & G MILL HOUSE INC
290	BANK OF NEW YORK
293	SERINO REALTY INC
295	BRIAR PATCH REAL ESTATE
	ROSEN RICHARD T
000	SERINO MARK
296	REVILL ROY
297	RIVER MGT DEV & RLTY INC
303	BOPP BRYAN
	LEO M RITTER ATTORNEY AT LAW
	MAURI ASSOCIATES ARCHITECTS PC
005	SLATE JEROLD S
305	A & W GP CORP
	HUDSON RVER HSING PARENT CO
200	ROBINWOOD PARTNERS SATZ & KIRSHON ATTYS AT LAW PC
309 310	16 NORTH CHESTNUT CO LLC
310	
	AB SETTLEMENT CORP BARRY KEVIN P ATTY
	COLYER NAVIGATION LTD
	NEW LIFE SHOWS INC
	TOMLINS RONALD R
311	DAVID R SHRON
311	ELENA C CHERNICK
	KIRSHON AND COMPANY PC
	STEPHEN A KIRSHON
313	HUDSON RIVER HOUSING INC
313	STONE LEDGE DEVELOPMENT CORP
	TRENDSETTER REALTY GROUP
320	ST LAWRENCE PROPERTIES LLC
322	LAWYER REFERRAL SERVICE
327	FIRST EVANGELICAL LUTHERAN CH
<i>521</i>	THO EVANOLLIONE LOTTILIAN OFF

Target Street

Cross Street

<u>Source</u>

EDR Digital Archive

MAIN ST 2000

299	WALLACE & WALLACE
301	MOORE PATRICK F
302	CONQUORING LION OF JUDAH
306	SPECTRUM GRAPHICS & PRINT INC
308	HEAVENLY BODIESFASHION
	HUDSON VALLEY MAILING INC
309	HANSEN & ARNOLD CPA
311	DUTCHESS CARD CO INC
313	MONAHAN TITLE AGENCY INC
315	DAILY GRINDER
	TINAS PLACE
316	INVESTORS DISCOUNT CORP
	LEVINE HOFSTETTER & FRANGK
	TURNKEY PROPERTY MANAGEMENT
317	317 MAIN MALL CORP
	BUDNIK ROY T & ASSOCIATES
319	HANKIN HNIG STALL CAPLICKI LLP
	HANKIN JERARD S
320	BROOKE MORA & GEMMATI LLP
321	ANATECH CORP
	HAYWARD & PAKAN ASSOCIATES
322	PIRRAGLIA NICHOLAS
324	RITE AID OF NEW YORK INC
329	EMERY & WEBB INC
	EMERY WEBB STEARNS INSUR AGCY

Target Street Cross Street Source

→ EDR Digital Archive

MILL ST 2000

270	BRAIMAN ARTHUR WILLIAM
272	AMERICAN LEGAL SUPPORT SERVICE
	FORMATO ANTHONY J
	SPEIGEL FICHERA AND BROWN
289	1830 MILL HOUSE INC
	D & G MILL HOUSE INC
295	BRIAR PATCH REAL ESTATE
	ROSEN RICHARD T
303	COHEN SEYMOUR D
	MAURI ASSOCIATES ARCHITECTS PC
	RITTER LEO M ATTORNEY AT LAW
	STAMFORD SCIENTIFIC INTL
	SURACI DENNIS A
305	HUDSON RIVR HOUSING
309	SATZ KIRSHON ATTYS AT LAW PC
310	BARRY KEVIN P ATTY
311	KIRSHON SHRON & CHERNICK PC
313	HUDSON RIVER HOUSING INC
319	COMPRHENSIVE HABILITATION SVCS
	SKA WEALTH MANAGEMENT INC
322	DUTCHES COUNTY BARR ASSN INC
327	FIRST EVANG LUTHERAN CHCH INC

Target Street Cross Street Source
- Source EDR Digital Archive

201	APOSPOROS & SON
301	MARSHALL FREEMAN F III & ASSOC
	WALLACE HERBERT N
202	-
302	DE VAGNO ANGELO A
200	TWO RIVERS ABSTRACT LTD
306	WESTINGHOUSE & CLARK INC
308	VENDITTI VINCENT
309	HANSEN & DUN CPA
311	DUTCHESS CARD CO INC
313	CITY OF POUGHKEEPSIE PARTNR
	DURHAM KERAMIDAS KATHLEEN
315	TINAS PLACE
316	COPYFAX BUSINESS SYSTEMS INC
	DOGWOOD ASSOCIATES CO
	DUSOW FUNDING
	H&L ABSTRACT CO INC
	INVESTORS DISCOUNT
	LEVINE & HOFSTETTER
	NORTH RIVER ABSTRACT CORP
	NORTHWESTERN MUTL LF INSUR INC
	STERLING HOMES INC
	UNLIMITED CARE INC
	WARSHAW DAVID T
317	317 MAIN MALL CORP
319	HANKIN HNIG STALL CAPLICKI LLP
	SMOOKLER LYNN M
320	BROOKE SAMUEL P
	COHEN LEAH
	FRIEDMAN BARRY H
321	HAYWARD & PAKAN ASSOCIATES
322	PIRRAGLIA NICHOLAS
324	RITE AID OF NEW YORK INC
328	RUDIKOFF MATTHEW D ASSOCIATES
	US HYDROGEOLOGIE INC
329	STEARNS INSURANCE AGENCY INC

Target Street	Cross Street	<u>Source</u>
✓	-	FDR Digital Archive

MILL ST 1995

	WIILL OI	1333
270	BRAIMAN ARTHUR WILLIAM PC	
	KEBSCH NORMAN W	
272	AMERICAN LEGAL SUPPORT SERVICE	
	BIDWELL OPERATING CORP	
	FICHERA CYNTHIA K	
	FORMATO ANTHONY J	
	MEDINA & OBRIEN PC	
	SACKS RICHARD S	
	SPIEGEL PERGAMENT AND BROWN	
289	1830 MILL HOUSE INC	
	D & G MILL HOUSE INC	
291	COMPUTER SLUTIONS BY HAWKINSON	
	SCHIATTIN REALTY CORP	
295	BRIAR PATCH REAL ESTATE	
	ROSEN RICHARD T	
	SERINO GIRIACO M	
297	HALLEY THOMAS P	
	HOFF TRACY E PC	
	MCGINNIS PETER C	
	RIVER HAVEN	
302	J JS AUTO WORKS	
303	COHEN SEYMOUR D	
000	MAURI ASSOCIATES ARCHITECTS	
	RITTER LEO M ATTORNEY AT LAW	
	SLATE JEROLD S	
	STAMFORD SCIENTIFIC INTL	
	SURACI DENNIS A	
305	ANNAPOLIS WEST L P	
	CORTLAND PARK ASSOCIATES	
	LRP LAND GROUP L P	
	POSNER-VOLPER COMPANY INC	
	QUARK ONE INC	
309	SALAND STEPHEN M	
	SATZ KIRSHON AND ROSA PC	
310	BARRY KEVIN P ATTORNEY	
	COLYER NAVIGATION LTD	
	HAGGERTY MICHAEL P	
	KLEIN LEE DAVID ATTY AT LAW	
311	KIRSHON SHRON & CHERNICK PC	
313	BEECHWOOD OFFICE PARK ASSOC	
	BUTTS ROLAND	
	CRIMSWAL REALTY CORP	
	FINNCO DEVELOPMENT CORP	
	GARRITY JR JOHN B	
319	CATHOLIC CHARITYS	
	HARRISON JEFFREY F	
	JUST ABSTRACTS INC	
	SILVERMAN KAUFMAN ASSOCIATES	
320	MAHAR THOMAS ATTORNEY	
322	DUTCHES COUNTY BARR ASSN INC	

EDR Digital Archive (Cont'd) **MILL ST** 1995 322 LAW OFFICE OF HAROLD MANGOLD LAWYER REFERRAL SERVICE 327 FIRST EVANG LUTHERAN CHCH INC MEDIATION CENTER DUTCHESS CNTY

Cross Street

Source

Target Street

<u>Target Street</u> <u>Cro</u>

Cross Street

<u>Source</u> EDR Digital Archive

299	APOSPOROS & SON
	CHARWAT MARTIN A ESQUIRE
	J T ABSTRACT
	MARSHALL PAGONES INVESTIGATION
	ONEIL JAMES
	WALLACE & MOORE
302	TWO RIVERS ABSTRACT LTD
304	M & R ONE HOUR PHOTO INC
306	WESTINGHOUSE & CLARK INC
308	GOLD N GIFTS
309	HANSEN & DUN CPA
311	DUTCHESS CARD CO INC
313	SONO-TEK CORPORATION
315	M & H WEST DEVELOPMENT CORP
316	BRIDGEVIEW ASSOCIATES
	BRIDGEVIEW BLDRS OF HIGHLAND
	DOGWOOD ASSOCIATES CO
	DUSOW FUNDING
	LEVINE & HOFSTETTER
	NORTH RIVER ABSTRACT CORP
	SCOFIELD G C & ASSOCIATES
	STERLING HOMES INC
	UNLIMITED CARE INC
	WARSHAW DAVID T
317	MAIN MALL BOOKSTORE
319	HANKIN HANIG STALL & CAPLICKI
320	GOODMAN DAVID S
321	HAY-RITE
	HAYWARD & PAKAN ASSOCIATES
000	KOPSTEIN VAN ALEN & CO INC
322	CIOLLI PIZZA CORP
	ONE EXPERIENCE
	PIRRAGLIA NICHOLAS
204	RITE AID CORPORATION
324	RITE AID CORPORATION
325	HAIR STORE
328	RUDIKOFF MATTHEW D ASSOCIATES US HYDROGEOLOGIE INC
220	STEARNS INSURANCE AGENCY INC
329	STEARNS INSURANCE AGENCY INC

Target Street	Cross Street	<u>Source</u>
✓	-	FDR Digital Archive

MILL ST 1992

270	BRAIMAN ARTHUR
210	KEBSCH NORMAN W
272	AMERICAN LEGAL SUPPORT SERVICE
212	RIZZO AND KELLY
	SPIEGEL PERGAMENT AND BROWN
289	1830 MILL HOUSE INC
203	D & G MILL HOUSE INC
291	SCHIATTIN REALTY CORP
295	MASE CONSTRUCTION CORP
297	317 MAIN MALL CORP
201	MCGINNIS PETER
	ROY T BUDNIK & ASSOC
302	J JS AUTO WORKS
303	COHEN SEYMOUR D
	MAURI ASSOCIATES ARCHITECTS
	RITTER LEO M ATTORNEY AT LAW
305	OLD COURTHOUSE RD PARTNERSHIP
	POSNER-VOLPER COMPANY INC
309	SALAND STEPHEN M
	SATZ & KIRSHON PC
310	BRANDS JAMES V
	COLYER NAVIGATION LTD
	ECKELMAN PAUL J
	HAGGERTY MICHEL
	KLEIN LEE DAVID ATTY AT LAW
	PLEASANT VALLEY HOME
311	KIRSHON SHRON & CHERNICK PC
313	BEECHWOOD OFFICE PARK ASSOC
	CRIMSWAL REALTY CORP
	FINNCO DEVELOPMENT CORP
	FINNERMAN C CO INC
	GARRITY JOHN B
	MEDICAL LEGAL CONSULTING
319	CATHOLIC CHARITYS
	CITIZEN REFERRAL CENTER
	FORREST REALTY
	HARRISON JEFFREY F
	LANDAU L L
	RAYMOND E ALDRICH JR
	SILVERMAN KAUFMAN ASSOC
	VALLEY COMMUNICATIONS INC
320	MAHAR THOMAS ATTORNEY
322	DUTCHES COUNTY BARR ASSN
	LAND INVESTORS CORP
	LAW OFFICE OF HAROLD MANGOLD
	ROLISON JAY P JR

Target Street Cross Street Source
- Source EDR Digital Archive

302	OHARA PERSONNEL AGENCY
303	CON-MOR REALTY CORP
	GOLDRING
	SHWARTZ M & CO INC
306	WESTINGHOUSE & CLARK INC
308	NATIONAL SHOES INC
313	SONO-TEK CORPORATION
316	BRIDGEVIEW ASSOCIATES
	DAIRY COUNCIL INC
	DOGWOOD ASSOCIATES CO
	ENCORE TRAVEL INC
	HODGKINS GUSTIN E
	INTERIOR ROADNET INC
	LEVINE & HOFSTETTER
	MARCUS MARTIN
	NORTHWESTERN MUTUAL LIFE INS
	SCOFIELD G C & ASSOCS
	STERLING HOMES INC
	UNLIMITED NURSING CARE SERVICE
	WARSHAW DAVID T
319	HANKIN HANIG & STALL
320	GOODMAN DAVID S
321	HAY-RITE
	HAYWARD & PAKAN ASSOCIATES
	KOPSTEIN VAN ALEN & CO INC
	MABON NUGENT & CO
322	ONE EXPERIENCE
	PIRRAGLIA NICHOLAS
324	RITE AID PRESCR CTR POUGHKEPS*
325	THE HAIR STORE
328	RUDIKOFF MATTHEW D ASSOCIATES*

Target Street Cross Street Source

→ EDR Digital Archive

MILL ST 1987

270	BRAIMAN ARTHUR	
272	MACKENNAN COULTER & POLHEMUS	
	MORAN SPIEGEL PERGAMENT BROWN	
289	D & G MILL HOUSE INC	
291	SPIVAK MELVIN PAUL	
	TRI CITIES & HELPMATES INC	
295	MASE CONSTRUCTION CORP	
297	ALDRICH MCCLURE & ASSOCIATES	
	FELDMAN JACOBSON ABSTRACT CORP	
303	MAURI ASSOCIATES ARCHITECTS	
	NICOLATO EUGENE	
	TREZZA KANE & EFFRON	
305	CAPITOL HILL ASSOCIATES	
	POSNER-VOLPER CO INC	
309	SALAND STEPHEN M	
	SATZ & KIRSHON PC	
	SCHISLER RICHARD C	
310	BRANDS JAMES V	
	HAGGERTY MICHEL	
	PLEASENT VALLEY HOME	
311	KIRSHON SHRON CORNELL	
	KIRSHON STEPHEN A CPA	
	SILVERMAN EDWARD L	
313	BARCLAY-CROCKER	
	BEECHWOOD OFFICE PARK	
	CORBALLY RICHARD V	
	FINNCO DEVELOPMENT CORP	
	FINNERMAN C CO INC	
	GARRITY JOHN B	
319	CATHOLIC CHARITYS	
	CITIZEN REFERRAL CTR	
	LANDAU L L	
	TEL SEC SYSTEMS	
	WOLF RICHARD B	
322	LAND INVESTORS CORP	
	MANGOLD MHAR ATTORNEYS AT LAW	
	ROLISON JAY P JR	
	WALLACE HERBERT N	
327	MID HUDSON DIVORICE & FAMILY	

Target Street Cross Street Source
- Source EDR Digital Archive

ALBRECHTS RETAIL STORES IN
CON-MOR REALTY CORP
NEIMAN A L CO INC
SHWARTZ M & CO INC
MODEL CITY DINER INC
NATIONAL SHOES INC
PRONTO PRINTER OF POUGHKEEPSIE
BOURSTEIN YNG FLKS SHP
LIL EL SHOE CORP
POE SHOE CORP
SONO-TEK CORPORATION
ST JOHN STYLES INC
PIRRAGLIA NICHOLAS
RITE AID PRESCR CTR POUGHKEPS*
ZIMMER BROS INC

Target Street Cross Street Source

→ EDR Digital Archive

MILL ST 1982

272	MORAN SPIEGL PLMR PRGMNT BRWN
	OUIMETTE & GOLDSTEIN INC
286	TEL SEC SYSTEMS
288	HOLLYWOOD VENETIAN BLIND CO*
289	M & E MILL HOUSE INC
291	AVANTI MANAGEMENT CORP
	CACCOMO A V REAL ESTATE INC
295	MASE CONSTRUCTION CORP
	SERINO CONSTRUCTION CORP
297	FELDMAN JACOBSON ABSTRACT CORP
	O HARE WILLIAM J PC
302	J K DRESS
303	MAURI ASSOCIATES ARCHITECTS
305	L & D LEGAL PRCS SVC INC
309	SATZ PERRY PC
310	MC CLURE DENIS
313	FINNERMAN C CO
	KAHAN MEISELMAN PC
	MEISELMAN & FARBER
319	MOORE PAUL A
322	LAND INVESTORS CORP

Target Street Cross Street Source
- Source EDR Digital Archive

303	NEIMAN A L CO INC
	SHWARTZ M & CO INC
	SHWARTZ OF POUGHKEEPSIE INC
304	MODEL CITY DINER INC
313	LIL EL SHOE CORP
	M B C SHOE CORP
	MT KISCO SHOE CORP
	POE SHOE CORP
	SONO-TECK CORPORATION
315	DUFFY-REMER INC
319	BARRONS OF HUDSON VALLEY INC
320	OLIVE DRAB FASHIONS*
322	MY PLACE RESTAURANT & PIZZERIA
	SHAPIRO JACOB INC
324	RITE AID PRESCR CTR POUGHKEPS*
325	BOURSTEINS YOUNG FOLKS SH*
329	ZIMMER BROS INC

Target Street Cross Street Source

→ EDR Digital Archive

	MILL ST	1977
272	MILLER MORAN & SPIEGEL	
286	TEL SEC SYSTEMS	
288	HOLLYWOOD VENETIAN BLIND CO*	
289	M & E MILL HOUSE INC	
291	AVANTI MANAGEMENT CORP	
	CACCOMO A V REAL ESTATE INC	
295	MASE CONSTRUCTION CORP	
	SERINO CONSTRUCTION CORP	
297	FELDMAN JACOBSON ABSTRACT CORP	
	O HARE WILLIAM J PC	
302	J K DRESS	
305	L & D LEGAL PRCS SVC INC	
310	MILLER WILLIAM G & SON	
313	KAHAN MEISELMAN PC	
322	LAND INVESTORS CORP	

Source Polk's City Directory

MAIN ST 1975

L Griebsch Kath S M Moss Thelma Mrs N*La Boy D

216 Salvation Army Corps Com Center ch 471-1210

218 Cain H R & Son Inc plmb 454-1380 Cain Sewer Cleaning Service 454-3120 Vacant

220 Maroney Kathleen Mrs Payne Martha Mrs Joe's Barbecue House 452-8890 Apartments

3 Bethel Wm 4★Place Doreen

6★Vetty Robt Mrs

10 Vacant

11 Smith Gurlie Lee Mrs 454-3159

12★Dozier Ruby

WASHINGTON ST BEGINS

42

LITTLE WASHINGTON ST BEGINS

228 Vacant

236 County Court House Annex

1st Fl Jury Rooms

206 County Purchasing Dept 485-9734

309 Commissioner Of Jurors 485-9870 Rooms

311 Storage

4th Fl Dutchess County Furchasing Dept 485-9734

5th Fl Reproduction Dept Div Or Chry Purchasing Dept reproduction rms

5th Fl Dutchess County Office For The Aging 485-9920

5th Fl Vacant

MARKET ST BEGINS

MAIN MALL BEGINS

41

S HAMILTON ST BEGINS

POUGHKEEPSIE, NEW YORK 12603

MAIN ST—Contd	205
399 Bollinger's Inc paint & wallpaper dlrs	206
471-6700	207
3.5.5.5.5	208
51	301
S HAMILTON BEGINS	302
400 Quality Furniture Co 452-6130	303
401 Vacant	304
404 Vacant	305
407 Sherman's Furniture Inc 452-0340	306
411 Congress Restaurant 452-9195	307
412 New York Telephone Co business office	308
473-9951	457 Ur.
New York Telephone Co Plant Dept	458 Du
452-9995	Во
New York Telephone Co Traffic Dept	459 Ea
473-9646	Po
Western Electric Co	SMI
413 Sherman's Furn (Stge)	460 M
Vacant	V٤
415 Bob's Dog House	VE ACO M
Vacant	462 M
419 Bert's Wallpaper & Paint Store 471-2080	462½
Bert's Fine Carpets & Linoleum 471-2080	466 E1
420 Vacant Shared Educational Computer System Inc 485-8770	4
422 Davis Furniture Cntr 452-4530	CLI
424 Davis Furn(Overflow)	468 L
425 Cross Dick Inc paints & tile 454-5760	A
Vacant	1 5
427 Vacant	2 1
428 Davis Furn (Overflow)	2 1 3 1
429 Vacant	4 (
Vacant	5 *
Lybolt Mary Mrs 471-4331	6
Chamberas Pauline	7★
tos G · Ot.d Tdunmot	A.

Target Street

Cross Street

<u>Source</u>

Polk's City Directory

	004 77	-
	294 Vacant Chase Manhattan Bk Of The Mid-	- 11
	Hudson N A 452-8600	
	295 Mc An Thom Shoe Store mens shoes	
	452-9302	- 1
60	Leonora Beauty Shop 454-3790	
	Rinaldi Nicholas J dentist 454-2755	- 1
Co	Vacant	- 1
.0	Peters Andrew No Return	
	296 Elting Building	
	Rudolph's Jewelers 471-1720	- 1
	LIBERTY ST BEGINS	
	297 Book & Record The 471-8555	
	298 Capital Bakery Inc 452-7776	
	299 Concept One women's apparel 452-7230	
S	300 Vacant	
	302 Vincent's Restaurant 454-1560 303 Shwartz M & Co Inc 454-3300	
	306 Vacant	
)	308 National Shoe Stores 454-9277	- 1
	309 Vacant	
	Young Folks Shop clothes shop 471-0620	
	311 House Of Cards II cards gifts &	
	stationery 471-4771	
	Vacant	
	313 French Boot Shop shoe 471-1980 Vacant	- 1
	315 Country Casuals womens clo 454-3600	
	316 Kresge S S Co dept store 452-7555	
	317★Miller David	_
	Powers Audry M Mrs 471-6695	
	Teepee Dashery 471-7030	-
	319 Barron's Of Hudson Valley mens clo	
	452-7850	
	320 Flame Steak House	
	321 Poughkeepsie Urban Renewal Agency 471-7010	- 310
	322 Vacant	
	Collins John F income tax service	
	452-4831	
	Warren Harold F 452-7631	
	Vacant	
	324 Rite Aid Discount Center cosmetics &	- 1
	drugs 454-5520	
	325 Singer Co 471-2290 327 Vacant	
	Vacant	1 0
	328 Triller J Coleman optom 454-0550	
	Farmer Fanny Candy Shop Inc 471-6444	13
	Peltz Jerome dentist 452-8410	19
	Anderson Margt M Mrs 454-8782	177
	Pierce Bessie Mrs 452-4929	2
	329 Zimmer Brothers Inc jwlrs 454-6360	7
	Storage	HUME 297-039
	330 Ace Army & Navy Store clothing store 452-5166	9
	Miller Leonard J dentist 452-8070	
	Shay Anna Mrs	
	No Return	
	331 Vacant	
	332 Luckey Platt & Co dept store 454-3000	
1	Luckey Platt & Co Cafeteria 454-3000	
	Luckey Platt & Co Beauty Salon	
	454-3000	
	ACADEMY ST BEGINS 339 Town Shop The womens clo 452-7210	
	341 Tie City mens specialty shop 471-4227	
	343 Armadillo Of Poughkeensie Inc men &	
1	womens clo 452-7605	
	345 Kent Uniforms 452-7444	

Target Street

Cross Street

<u>Source</u>

Polk's City Directory

MAIN MALL—Contd	386 Serjan
MAIN MALL—Contd 345a Cedar's Luggage & Leather Goods Inc	387 Crispel
	Crispel
471-7444 CATHARINE BEGINS	388 Arax F
347 Marine Midland National Bank 485-6000	389 Danish
348 City Drug Of Poughkeepsie Inc 471-2320	390 Olive I
Duso World Travel Inc 471-5454	471-07
350 Warshaw's Shoes Inc 452-1515	Tempo
Vacant	Helmid
Mund Evelyn L Mrs 454-4867	392 Reick
Bittner Hilda E Mrs 454-1194	394 Pough
	471-0
Vacant 352 House Of Cards greeting cards 471-4750	395 Hamil
Daniels' Beauty Salon 454-1070	396 Seider
354 Friedman's Shoes 452-6440	Caribo
Vacant	
356 Plural Fashions Inc womens clo 452-6650	
Dade S R Realty Co Inc 471-1111	MAIN ST
Searvail Realty Corp 471-1111	EAST T
Searvan Realty Corp 471-1111	VALLE
Sylvanie Eliz M	(TP)
Kipp Clara L Mrs 452-9639	(11)
Vacant	ZIP CO
358 Rugman's Jewelers 471-1170	The second secon
Charles Luggage Inc 471-2830	FRONT
Gray Helen B 454-9408	17 Vacant 25 Mike's
Cook Robt M 473-9125	the state of the s
Vacant	Rear Clar
Caven Nan F Mrs 452-4609	N WAT
Vacant	S WAT
360 Edell's women's apparel 452-7740	35 Johnso
362 Roseville Corset Shop 452-6850	41 Amtra
364 Scotti's Inc mens & boys clo 452-2035	ticket
Storage	Penn
1★Adams Ella G	Penn (
4th Fl Vacant	Penn
366 Art Craft Yarn Shop Inc 471-0660	Penn
Fitterer Fannie E Mrs 452-4553	Van's
De Angeles Philip J	HARRI
367 Wood J Arnold Ltd jewelers 454-6870	DAVIE
Armed Forces Recruiting Center	85 Pippy'
U S Army	454-9
U S Navy	91 Squar
U S Air Force	94 Brown
U S Marine Corps 452-1960	96 Brown
368 Jimmy's Steak Ranch 454-9230	Starke
Storage Storage	Vacar
Decker Ruth L Mrs 454-0915	Bundy
Baker Helen L Mrs	Evans
3★Haskin Florence E 471-8399	S CLO
*Johnson Geraldine	97 Baron
CONTRACTOR CONTRACTOR	D. Duroi
*Johnson Dianna	
370 Ehmer Karl Super Meat Market Inc	N CLC
452-2835	99 Vacar
371 Dwelley & Bolger Inc adv pub relations	101 Page
& marketing 452-8080	Vac
372 Woolworth F W Co 452-4355	103 Bur
373 Main Mall Market Inc fruits & vegs	
471-8356	471 Bur
CRANNELL ST BEGINS	Bur
375 Perlmutter Furniture Co 471-1200	Bur 105 Post
379 Van Scov E jwlr 471-3450	105 But
380 Bob's Self Service Shoes Inc 454-0590	Zan
380a Daily Treat Luncheonette 454-7670	107 Mila
381 Marshall Henry S optom 471-3650	109 Zan
Mund Andrew L Jr podiatrist 454-2970	Vac
Mund Carl J podiatrist 454-1855	Var
382 De's Jewelers 471-3300	110 Vac
382a Moselle Phillip R optom 454-6350	111 Haj
383 Van Benschoten Hardware Co Inc	Mil
454-8333	Mil
384 Brothers Pizza 452-0492	Bal
Gumulsky Mary A 452-8088	112 Vac
Edwards Edw B 454-6832	113 Mil
205 Main Caill 459 0947	Pro
385 Main Grill 452-9347	Vac
Du Bois Cabs Co Inc 452-1300	115 Mil
Stein Frank dentist 471-4141	
Wynn's Driving School 452-6467	117 Sel
R T D Enterprises watch & jwlry rpng	- 45
A CONTRACT OF THE PARTY OF THE	Va
engraving	

MILL ST 1975

10 Vacant
11 Smith Gurlie Lee Mrs 454-3159
12★Dozier Ruby
WASHINGTON ST BEGINS

42

LITTLE WASHINGTON ST BEGINS

228 Vacant

236 County Court House Annex

1st Fl Jury Rooms

206 County Purchasing Dept 485-9734

309 Commissioner Of Jurors 485-9870 Rooms

311 Storage

4th Fl Dutchess County Furchasing Dept

5th Fl Reproduction Dept Div Or Caty Purchasing Dept reproduction rms

5th Fl Dutchess County Office For The Aging 485-9920

5th Fl Vacant

MARKET ST BEGINS

MAIN MALL BEGINS

41

FUUGINEEFSIE, NEW TURN 126US

S HAMILTON ST BEGINS

Polk's City Directory

Scarchilli Victor A real est &	ins	e Sh
454-6352		hop
		pir.
6 Mack Drug Co GL2-6880		9 -
77 Balco Furniture Inc 452-6320		Pla
2d Fl Vacant		20
471-0300		psie Shopping Plaza (12601
79 Mc Comb's Stationery Store	454-8420	0
84 Main News Room 471-1420	tto	_
Main News Room Luncheone	71-2200	à
86 Kouri's Inc rugs & carpets 4	52-2310	
WOOD LA REGINS	AND THE RESERVE AND ADDRESS OF THE PARTY OF	
88 Hollywood Venetian Blinds (lo Inc mirs	
GT.4-8900		1
Richard The First Beauty St	1001	
900 Slote's Inc men's clo GL2-58	58	
CARDEN REGINS	The state of the s	
900 Hanny House Shop gifts GR	1-7562	
292 Perlberg David optom GL4-0	680	
	41	
CAPDEN ST RECINS		Te d
204 Miles Shoes Inc	42.000	4
os Mc An Thom Shoe Store m	ens shoes	el. 471-5100
Loopora Resulty Shop 454-37	90	51
Rinaldi Nicholas J dentist 4	54-2755	88
Vacant		_
296 Elting Building		
Rudolph's Jewelers 471-1720)	
LIBERTY ST BEGINS		
297 Book & Record The 4/1-850	10	
298 Loft's Candy Shop 454-5515	arel 452-7230	1
300 Vacant		15
202 Vincent's Restaurant 454-15	660	
303 Shwartz M & Co Inc clo 48	54-3300	
306 Grant Building		
	pparer	1>
one National Shoe Stores 454-9	277	10
309 Mill End Store yard goods	GL2-7930	13
Shapiro Jacob Inc		ge
Tripp Emma R 454-9617		3
Mima Linda S		1 3
Chickery Carol		10
Hecker Julius T		1
Martin Wm D 452-7054		1 2
Fitterer Albert		8
211 Duce World Travel 471-546	471.9166	1 5
Trade Work Room curtain	8 411-9100	13
Payman's Hoslery 402-1450	194	1 3
Vocant		1-
212 Franch Boot Shop shoe dl	rs 471-1980	ntgomery St. & South Av. (1200
Pan-Arcadian Federation	Of America	1 8
social club 454-7230		15
Vacant 315 Country Casuals womens	clo 454-3600	
310 Country Casuais Womens	THE RESERVE OF THE PARTY OF THE	
Office		
Office		
	454-6352 2d Fl Vacant 3d Fl Vacant 76 Mack Drug Co GL2-6880 77 Balco Furniture Inc 452-6320 2d Fl Vacant 78 Up-To-Date Co Inc The clo re 471-0300 79 Mc Comb's Stationery Store 84 Main News Room 471-1420 Main News Room Luncheone 85 Dutchess Bank & Trust Co 4 86 Kouri's Inc rugs & carpets 4 WOOD LA BEGINS 88 Hollywood Venetian Blinds (GL4-8900 Richard The First Beauty Sc 471-2261 89 Slote's Inc men's clo GL2-58 GARDEN BEGINS 90 Happy House Shop gifts GR 92 Perlberg David optom GL4-0 GARDEN ST BEGINS 934 Miles Shoes Inc 935 Mc An Thom Shoe Store me Leonora Beauty Shop 454-37 Rinaldi Nicholas J dentist 4 Vacant Vacant Peters Andrew Vacant 296 Elting Building Rudolph's Jewelers 471-1720 LIBERTY ST BEGINS 297 Book & Record The 471-855 298 Loft's Candy Shop 454-9519 299 Albrecht's Inc women's app 300 Vacant 302 Vincent's Restaurant 454-15 303 Shwartz M & Co Inc clo 45 304 Shapiro Jacob Inc Tripp Emma R 454-9617 Mima Linda S Brophy James J Chickery Carol Uecker Julius T Martin Wm D 452-7054 Fitterer Albert 311 Duso World Travel 471-546 Trade Work Room curtain Payman's Hosiery 452-7490 Bittner Hilda E Mrs 454-1 313 French Boot Shop shoe dle Pan-Arcadian Federation (social club 454-7230 Gazulis Louis 454-7230 Gazulis Louis 454-7230	454-6352 2d Fl Vacant 3d Fl Vacant 26 Mack Drug Co GL2-6880 27 Balco Furniture Inc 452-6320 2d Fl Vacant 28 Up-To-Date Co Inc The clo ret 471-0300 9 Mc Comb's Stationery Store 454-8420 34 Main News Room 471-1420 Main News Room 471-1420 Main News Room 471-1420 Main News Room Luncheonette 85 Dutchess Bank & Trust Co 471-2200 86 Kouri's Inc rugs & carpets 452-2310 WOOD LA BEGINS 88 Hollywood Venetian Blinds Co Inc mfrs GL4-8900 Richard The First Beauty School 471-2261 89 Slote's Inc men's clo GL2-5858 GARDEN BEGINS 90 Happy House Shop gifts GR1-7562 92 Perlberg David optom GL4-0680 41 GARDEN ST BEGINS 294 Miles Shoes Inc 295 Mc An Thom Shoe Store mens shoes Leonora Beauty Shop 454-3790 Rinaldi Nicholas J dentist 454-2755 Vacant Vacant Peters Andrew Vacant 296 Elting Building Rudolph's Jewelers 471-1720 LIBERTY ST BEGINS 297 Book & Record The 471-8555 298 Loft's Candy Shop 454-9519 299 Albrecht's Inc women's apparel 452-7230 300 Vacant 302 Vincent's Restaurant 454-1560 303 Shwartz M & Co Inc clo 454-3300 306 Grant Building Mayflower Shops womens apparel 471-7620 308 National Shoe Stores 454-9277 309 Mill End Store yard goods GL2-7930 Shapiro Jacob Inc Tripp Emma R 454-9617 Mima Linda S Brophy James J Chickery Carol Uecker Julius T Martin Wm D 452-7054 Fitterer Albert 311 Duso World Travel 471-544 Trade Work Room curtains 471-3166 Payman's Hosiery 452-7430 Bittner Hilda E Mrs 454-1194 Vacant 313 Fench Boot Shop shoe dlrs 471-1980 Pan-Arcadian Federation Of America social club 454-7230 Gazulis Louis 454-7230

MAIN ST

ROUTE 9. Hyde Park. N.Y. Phone 229-9113-14 Located Between The Roosevelt & Vanderbilt Mansions

Your Genial Hosts - The Hefferon Family Open Every Day For Lunches, Dinners & Banquets All Major Credit Cords Honored

Rt. 9, Hyde Park, N.Y. 12538

Dutchess Duraclean Service

Carpets Upholstery Cleaned "In The Home"

No Scrubbing No Soaking No Shrinkage

FAST DRYING SAFE FOR ALL FABRICS

Phone 471-0769 P.O. Box 3052 Poughkeepsie N.Y. 12603

MAIN ST-Contd

316 Kresge S S Co dept store 452-7555 317 Hardy Shoe Stores Of New York Inc men's 454-9167

Moseley Ida J Mrs 454-7618 Yeomans Velva Y Mrs 452-8525 319 Barron's Of Hudson Valley mens clo

452-7850

320 Beck A S Shoe Store 452-7810
321 New York Life Insurance Co 452-7100
United States Dept Of Labor Wage &
Hour Divisions 452-3400
322 Rite Aid Discount Center druggist

454-9234 Collins John F income tax service 452-4831 Warren Harold F 452-7631

Hewson Maurice C 324 Nugent's women's clo 452-7630 Young Folks Shop childrens wear

471-0620 Singer Co 471-2290 Mary Lee's Beauty Salon & Supplies 452-8430 Howard Mary L Vacant Vacant

328 Triller J Coleman optom 454-0550 Farmer Fanny Candy Shop Inc 471-9518 Peltz Jerome dentist 452-8410 Anderson Margt M Mrs 454-8782 Pierce Bessie Mrs Mrs 452-4929

329 Zimmer Brothers Inc jwlrs 454-6360 Storage

330 Consumers Value Stores cosmetics & drugs 454-9788 Miller Leonard J dentist 452-8070 Shay Anna Mrs Veley Emma K Mrs 452-2421

331 Wallace's dept store 454-6000
332 Luckey Platt & Co dept store 454-3000
Luckey Platt Cafeteria 454-3000
Luckey Platt Beauty Salon 454-3000
ACADEMY ST BEGINS

339 Town Shop womens clo 452-7210 341 Hand Gallery The Inc gifts & clo

454-4160 343 Rupsis John J Store infants wear

471-1760

345 Harris Jill Inc women's clo 452-8480 345a Cedar's Luggage & Leather Goods Inc 471-7444 CATHARINE BEGINS

347 Marine Midland National Bank Of

Southeastern Ny 485-6000 348 City Drug Of Poughkeepsie Inc 471-2320 Mister John Hair Stylist 471-5325

350 Warshaw's Shoes Inc 452-1515 Hart Joseph Mund Evelyn L Mrs 454-4867 Miller Pearl E Mrs

Carberry
352 House Of Cards greeting cards 471-4750
Daniel's Beauty Salon 454-1070

354 Friedman's Shoes 452-6440 Vacant

356 Plural Fashions Inc womens clo 452-6650

126

1970

Sylvanie Eliz M Kipp Clara L Mrs 452-9639

Vacant

358 Rugman's Jewelers 471-1170 Charles Luggage Inc 471-2830 Gray Helen B 454-9408 Cook Robt M Vacant Caven Nan F Mrs

Vacant

360 Edell's women's apparel 452-7740 362 Roseville Corset Shop 452-6850 364 Scotti's Inc mens & boys clo 452-2035 Vacant

Adams Ella G Mrs 454-0747 4th Fl Vacant

366 Art Craft Yarn Shop Inc 471-0660 Fitterer Fannie E Mrs 452-4553 De Angeles Philip J 454-3021

Grube Joseph E 367 Wood J Arnold Co jewelers 454-6870 Marine Midland Natl Bk Of Southetrn Ny (Overflow)

368 Steak Ranch Restaurant The 454-9230 Vacant Vacant Andreakos Helen Mrs Bleimeister Willi H

Johnson Geraldine Mrs 452-6721 Baker Helen L Mrs 452-6675 370 Ehmer Karl Super Meat Market meats

ret 452-2835 371 Dwelley-Bolger Inc adv pub relations & marketing 452-8080
 372 Woolworth F W Co 452-4355

373 Poughkeepsie Prescription Center Inc 454-5520

CRANNELL ST BEGINS

375 Perimutter Furniture Co 471-1200 379 Van Scoy Elberon jwlr 471-3450 380 Bob's Self Service Shoes Inc 454-0590

380a Daily Treat Luncheonette GLA-7670
381 Marshall Henry S optom 471-3650
Mund Andrew L podiatrist 454-1780
Mund Andrew L Jr podiatrist 454-2970

Mund Carl J podiatrist 454-1855 382 De's Jewelers 471-3300 382a Moselle Phillip R optom 454-6350 383 Van Benschoten Hardware Co Inc

454-8333 384 Vacant Gumulsky Mary A 452-8088 Edwards Naomi Mrs 454-6832

385 Main Grill 452-9347 Du Bois Cabs Co Inc 452-1300 Stein Frank dentist 471-4141 Eighmie Dorland chiropractor 454-0480 Fraternal Order Of Eagles No 2687 454-9162

386 Serjan Edw photog 452-2241 387 Mitchell Furniture Co 454-5500 388 Arax Photographic Co Inc 452-2240

390 Shoe-Matic (br) womens shoes 452-9229
 Tempo Dance Studio 452-8910
 392 Reick Jewelers jwlrs 454-6080

393 Josef Antony beauty salon 471-4067

Who's Vhere! Such

questions can only be answered by the Directory and that is where people look when they want to buy.

Are you properly displayed therein to get the business?

HUDSON VALLEY ACOUSTICAL & PLASTERING CO., INC.

Telephone (914) 454-1720 (914) 454-2022

62 Gifford Ave.

Poughkeepsie, N.Y. 12601

Target Street

Cross Street

Source

Polk's City Directory

MILL ST 1970

Pezzo Raymond M lwyr 452-4880 D'Arcangelo Clark & Co accts 452-9470 Catholic Charities GL4-6970 273 First Congregational Church 454-2960 278 Murray Louis A 471-7623 Haas Edw K lwyr 454-2430 Walker Austin E lwyr 454-2430 Bertolozzi John D Jr acct 454-2630 Vacant Bailey Ronald E 452-1804 Vacant 280 Rialto Parking GL4-9211 282 Vacant 283 Burns Eleanor I Mrs @ 452-5451 284 Nicolato Eug C lwyr 454-3133 Serino Giriato M lwyr 454-4059 Pagones Geo L lwyr 452-5950 285 Two Eighty Five Mill Parking Inc 286 Campbell Margt F 452-2961 Sheridan Sarah Mrs 471-7041 Coon James E Jr Daken Terry G 288 Ryan John F 454-3312 Maguire Clara Mrs @ 452-2119 Jarosz Joanna Mrs Hill Lillian Mrs Sperbeck Cath Mrs Lippoli Anthony 289 Card Edw R Lyles Mattie Mrs Watkins John M James Wm Thompson Allen Sweeney Jo 290 Towill Grace A Mrs @ 454-4577 41 291 Lambo Nellie Mrs Berge Arnold S ⊚ GL2-7637 292 Fleur De Lis Beauty Salon GL2-8904 Psaltis John @ 294 Hover Esther S Mrs furn rm GL2-7309 295 Vacant Cooke John M @ GL2-0344 296 Ortung Wm J trucking @ GL4-5290 297 Vacant 298 Vacant Vacant 299 Municipal Parking Lot 302 Whalen James Benson Anna R Mrs GL2-9492 Niznik Frank Wagner Gerald D Szurek Thos Vacant Bella Fredk Nealis James Thoday Edw K 452-2984 Hanson Paul Rear J & K Dress Co mfrs GR1-3270 303 Effron Goldberg & Trezza lwyrs 452-4700 Turley Stievater Walker Mauri architects & engineers 452-1030 304 Kennedy Kath A GL4-7905 Taylor Etta M Mrs Hill Geo T 471-6496 Daniels Frank J Nugent Isabelle Mrs 452-4181

Target Street

Cross Street

<u>Source</u>

Polk's City Directory

MILL ST 1970

MILL :	ST—Contd	261 V
Mo	staccio Peter A	361 V
Roor C	hurchman Dorothy T Mrs 452-0339	364 P
305 Ga	rner Graeme M GL2-5941	365 E
Ma	uro Nunzio 471-7842	300 E
Da	vis Peter J GL2-5812	366 P
Fa	rley Angie M Mrs	370 C
306 Be	rg Arnold	V
Scl	nwartz Tillie Mrs GL4-8616	372 N
307 Bu	rger Wm E 454-3733	N
Va	lentine Mary L 471-9842	375 I
Ma	astroti Michl L	378 F
Er	mo Christine A Mrs	010 1
CON	KLIN ST BEGINS	380 7
308 Mi	d-Town Parking Lot	J
309 Ma	ac Kennan Mary E @ GL2-0570	
	ller Wm G & Son Funeral Home	387
4	52-1140	389
Mi	iller Wm G @ 452-1140	LI
311 Du	itchess County Alcoholic Beverage	393
C	ontrol Board 452-0890	-
M	artell Dorothy M Mrs	
313 M	ack Edw J lwyr 452-2800	MIL
H	aven Milton M lwyr 452-2800	PC
M	ack John E Sons Inc ins 454-4740	SF
Sr	pencer Trask & Co Incorporated (Br)	DI
S	tock brokers 454-0330	
La	ane M Donald Jr archt 471-4125	ZI
	unson Eleanor B Mrs	3 Ch
	acant	4 Pe
V	acant	5 H
318 L	eonard Carrie Mrs	7 Cl
D	orney Geo R GL4-8216	8 Cc
В	oykan Esther Mrs	9 Fe
Q	uane Mary R 471-9012	10 H
319 C	otter Mary A @ GR1-0275	12 (
320 C	lothes Closet The used clo 471-5110	14 5
W	Virhouski Emma E Mrs 471-2574	16
В	rown Norman C	18 5
G	rant Margt	
322 F	fill R G Agency Inc real est ins	
_	452-5151	MII
E	laxter Margt Mrs GL2-6892	V
CA	THARINE ST INTERSECTS	
324 N	Municipal Parking Lot	Z
327 F	First Evangelical Lutheran Church	5 N
	GL2-6050	6 T
(Catherine-Mill Day Care Center	7 N
22.	471-9149	8 C
331 I	Electra Supply Co Inc GL2-9000	9 A
CR	ANNELL ST ENDS	10
337 T	J S Internal Revenue Serv 452-3400	14
	U S District Court Bankruptcy Office &	
	Court Room 452-3400	
339	Women Of The Moose Chptr 428 Loyal	MI
	Order Of Moose	5
3	Poughkeepsie Lodge No 904 Loyal Order	Ì
	Of Moose GL4-9268	
-27.00	Moose Club	2
341	Dutchess Wholesalers Inc whol plmbg &	1 5
0.77	htg 471-7050	2 1
347	Vacant	3 5
349	Mill Garage Inc auto reprs 454-5512	4
350	Under Constn	5
	51	-
		,
359	Knapp Roy V Inc bus line GL2-1620	7 :
	Knapp Jeannie Mrs	

MAIN ST 1965

VINCE'S

Complete Collision Work

> Wrecks Rebuilt

Auto - Truck Damage Appraisals Locally or Outof-Town

TRIBLES!

and ment

BENIEN HEAT STATE

(Branes

E (SEED MAIN!

Economical I

I REPORTED

I DESCRIPTION OF

I (SUBJECTION

2

I BENT

B HUXIZIBI

- Mari

454-3220

185 Smith St. Poughkeepsie,

OLLIVETT'S FLOOR COVERING

ARMSTRONG LINOLEUM **ASPHALT** VINYL AND RUBBER TILE

838 MAIN ST.

TELEPHONE 471-6155

POUGHKEEPSIE

DUTCHESS BANK & TRUST COMPANY

285 MAIN STREET POUGHKEEPSIE PLAZA HUDSON PLAZA

TELEPHONE 471-6100 **TELEPHONE 471-6102**

MAIN ST-- CONTD

260 ABDOO MARY H FASHIONS WOMEN'S CLO GL2-2246

261 RAX TRU STYLE CLOTHES INC MEN'S CLOTHES GL2-7830 VACANT

264 ARAX PHOTOGRAPHIC CO INC (BR) GL4-6560

265 VACANT VACANT

267 CANTON RESTAURANT THE GR1-4911

268 CHURCH BUILDING THE

ROOMS 212 CANTER DOROTHY

ELECTROLYSIS GL4-3490 2124 HOFFMAN IRVING M DENTIST GL4-3520

STREET CONTINUED 269 LOWE'S OPTICAL CO GL4-2855 VACANT

JACOBSON CINDERELLA A MRS

270 SANIEL'S JEWEL BOX 454-1180 271 SHASKAN & CO INC (BR) STOCK BROKERS 454-6100

272 ADAMS ANIMAL FAIR PET SHOP 454-9906 273 COPPOLA®S RESTAURANT GL2-3040

COPPOLA ANTONIO 454-2155 COPPOLA VINCENT 274 RUDOLPH®S GR1-1720

1ST FL VACANT 2D FL VACANT

276 MACK DRUG CO GL 2-6880 2D FL VACANT GL4-6934

278 UP-TO-DATE CO INC THE CLO RET 471-0300

279 MC COMB'S STATIONERY GL4-8421 284 MAIN NEWS ROOM 471-1420
MAIN NEWS ROOM LUNCHEONETTE

285 DUTCHESS BANK & TRUST CO 471-2200

286 BARGAIN MART WOOD LA BEGINS

288 VACANT

289 SLOTE'S INC MEN'S CLO GL 2-5858 290 HAPPY HOUSE SHOP GIFTS

GR1-7562

291 MEL'S WATCH & JEWELRY REPAIR GL4-5355

292 PERLBERG DAVID OPTOM GL4-0680 293 FABRIC CENTER CURTAINS AND DRAPERIES 471-6230

-- GARDEN ST BEGINS 294 MILES SHOES INC

295 MC AN THOM SHOE STORE MENS SHOES

> LEDNORA BEAUTY SHOP 454-3790 RINALDI NICHOLAS J DENTIST 454-2755 TRIPP ELMER L COML ARTIST 471-1060

3D FL VACANT PETERS ANDREW

VACANT 296 ELTING BUILDING UNITED WHELAN'S CORP(BR) 452-4970

-LIBERTY ST BEGINS 297 ROSALYN SHOP WOMEN'S SPORTSWEAR 454-7111

298 LOFT'S CANDY SHOP 454-9519

299 ALBRECHT'S INC WOMEN'S APPAREL 452-7230

300 VACANT

303 SHWARTZ M & CO INC MENS CLO 454-3300

304 SPORTLAND DEPARTMENT STORE

DAY GOODS 306 GRANT BUILDING

MAYFLOWER SHOPS WOMENS APPAREL 471-7620

308 NATIONAL SHOE STORES GL4-9277 309 MILL END STORE(JACOB SHAPIRO

INC) 452-7930 SHAPIRD JACOB INC HARTIG ELIZ MRS 454-3758

TRIPP EMMA R 454-9617 BAHRET CHARLES H PSALTIS JOHN

ROETTGER ALEX R 452-7243 ASHDOWN FLOSSIE E MRS

454-2932

SMITH ANNA C MRS 454-3768 311 CLOTHES DEN WOMENS WEAR

452-6625 TRADE WORK SHOP CURTAINS 471-3166

ACOUNTICON OF POUGHKEEPSIE 471-5765 BITTNER HILDA E MRS 454-1194

DECKER JAMES A 454-6562 313 FRENCH BOOT SHOP SHOE DLRS 471-1980 PAN-ARCADIAN FEDERATION OF

AMERICA SOCIAL CLUB 454-7230 GAZULIS LOUIS 454-7230

315 COUNTRY CASUALS WOMENS CLO 454-3600 COLLINS JOHN F PUB ACCT 452-4831

316 KRESGE S S CO DEPT STORE 452-7555

317 HARDY SHOE STORES OF NEW YORK INC MENS SHOES MOSELEY IDA J MRS 454-7618

YEOMANS VELVA Y MRS 452-8525 319 HEIMAN'S OF POUGHKEEPSIE INC

MENS CLO 452-7850 1 320 BECK A S SHOE STORE 452-7810

321 NEW YORK LIFE INSURANCE CO 452-7100 322 WURTZEL'S CHILDREN'S WEAR 452-6310

FRENI STUDIOS INC PHOTOG 471-1520 WARREN HAROLD F 452-7631

DRAKE D HARRY 452-4465 324 NUGENT'S WOMEN'S CLD 452-7630

325 YOUNG FOLKS SHOP CHILDRENS WEAR 471-0620

327 SINGER CO 471-2290 VACANT VACANT

VACANT 4TH FL VACANT

328 TRILLER J COLEMAN OPTOM 454-0550

FARMER FANNY CANDY SHOP INC 454-7502 PELTZ JEROME DENTIST 452-8410

ANDERSON MARGT MRS 454-8782 PIERCE BESSIE MRS 452-4929 329 ZIMMER BROTHERS JWLRS

454-6360 HOFFMAN CHARLES DENTIST 454-2380

MAIN ST 1965

On Rt. 9 (South Rd.)



Telephone 454-8080

MAIN ST--CONTD 330 CONSUMERS VALUE SERVICE COSMETICS & DRUGS HENRY HELEN K MRS MILLER LEONARD L DENTIST 452-8070 VELEY FMMA K MRS

331 WALLACE'S DEPT STORE 454-6000 332 LUCKEY PLATT & CO DEPT STORE 454-3000

LUCKEY PLATT CAFETERIA 454-3000 LUCKEY PLATT BEAUTY SALON

339 TOWN SHOP WOMENS CLO 452-7210 341 BARRICINI CANDIES 454-9665

343 RUPSIS JOHN J STORE INFANTS WEAR 471-1760

345 HARRIS JILL INC WOMEN'S CLO 452-8480

345A CEDAR'S LUGGAGE & LEATHER GOODS 471-7444

CATHARINE CT BEGINS 347 MARINE MIDLAND NATIONAL BANK DF SOUTHEASTERN NY 452-5000

348 CITY DRUG OF POUGHKEEPSIE INC 471-2320

MISTER JOHN HAIR STYLIST 471-5325

--- ACADEMY ST BEGINS 350 WARSHAW'S SHOES INC 452-1515 EHLENBERG RICHD JR GR1-6852 MUND EVELYN L MRS 454-4867 MILLER WILBERT C 454-3531 FETTERER ALBERT A 452-6827 352 HOUSE OF CARDS GREETING CARDS

471-4750

DANIEL'S BEAUTY SALON 454-1070

354 FRIEDMAN'S SHDES 452-6440 MORGAN ROBT W DENTIST 452-7293

356 PLURAL FASHIONS INC WOMENS CLO 452-6650 HAT BOX MLNRS 471-5126 TOBIAS MADELINE H MRS 471-5126

SYLVANIE ELIZ M KIPP CLARA L MRS 452-9639 357 WOOD J ARNOLD CO JWLRS

454-6870 LE FEVRE IRENE V MRS 471-6688 MULLALY JOANNA E 454-9955 MC ELHENY SYLVIA C MRS

452-1859 PLASS RAYMOND JR 454-6540 VACANT

358 RUGMAN'S JEWELERS 471-1170 CHARLES LUGGAGE INC 471-2830 GRAY HELEN B 454-9408 KDERBER FRED P 471-6232 VACANT CAVEN NAN F MRS 471-7439

VACANT 359 BOLTON SURGICAL CO SURGICAL SUPPLIES 454-4700 BEVIER & YOAKAM INC DRUGS 454-4701

360 EDELL'S WOMEN'S APPAREL 452-7740

362 ROSEVILLE CORSET SHOP

452-6850 364 PAYMAN'S HOSIERY 452-7430 PAYMAN'S HOSIERY INC

2D FL VACANT ADAMS ELLA G MRS 454-0747

4TH FL VACANT 365 MAC DONALD E F STAMP 471-0690 366 ART CRAFT YARN SHOP INC

471-0660 JACKSON LAWRENCE 471-3689 FITTERER FANNIE E MRS 452-4553

GRUBE JOSEPH E 367 GARDEN WINE & LIQUOR 452-1940 CUMMINGS CONSULTANTS INC ENG

CONSULTANTS 452-4130 368 MICHIGAN HOTS RESTR 454-9230 VACANT KEHDE CATH MRS 452-8376 GRECO OTTO 454-0241

ERSKINE CONNIE L 452-5055 BAKER HELEN L MRS 452-6675

370 EHMER KARL SUPER MEAT MARKET MEATS RET 452-2835 FEIBEL ANTONIA MRS
371 CREDIT BUREAU OF POUGHKEEPSIE

454-3200 RETAILERS COMMERCIAL AGENCY 454-3200

372 WOOLWORTH F W CO 452-9353 373 POUGHKEEPSIE PRESCRIPTION

CENTER INC 454-5520 CRANNEL ST BEGINS 375 PERLMUTTER FURNITURE CO

471-1200 379 VAN SCOY ELBERON JWLRS

471-3450 380 BOB'S SELF SERVICE SHOES INC 454-0590

380A DAILY TREAT LUNCHEDNETTE 381 MARSHALL ATHERTON G OPTOM

471-3650 MARSHALL HENRY S OPTOM MUND ANDREW L PODIATRIST

MUND ANDREW L JR PODIATRIST 454-2970 MUND CARL J PODIATRIST

454-1855 382 ADRIAN'S SHOPS WOMENS APPAREL 471-6291

382A MOSELLE PHILLIP R OPTOM 454-6350 383 FLEISHMAN FURNITURE CO INC

452-1600 384 DE'S JEWELERS 471-3300 GUMULSKY MARY A 452-8188 FOWLKES GEO D 452-7139

385 MAIN GRILL 452-9347 VACANT STEIN FRANK DENTIST 471-4141 EIGHMIE DORLAND CIROPRACTOR 454-0480 CONSTANTINO H M ELECTROLYSIS

INTERNATIONAL PERSONNEL SERVICE

"Licensed Private Employment Agency"

2 Catharine, Poughkeepsie, N. Y.

Tel. 454-4900

Charles Rosenberg

"WHEN A FELLOW NEEDS A FRIEND"

GENERAL INSURANCE

AUTOMOBILE COMPENSATION DISABILITY ACCIDENT & HEALTH

1

7

1

1

1

A I

THE PARTY



454-3370

44 Cannon

PITTSBURGH PLATE GLASS CO.

> PAINT FOR **EVERY** SURFACE

GLASS FOR **EVERY PURPOSE**

T. N. SPENCER Manager

GLASS BLOCKS PAINT BRUSHES STORE FRONTS MIRRORS TABLE TOPS

107 NORTH HAMILTON ST. POUGHKEEPSIE N.Y.

TEL 454-9720 <u>Target Street</u> <u>Cross Street</u> <u>Source</u>

✓ - Polk's City Directory

MILL ST 1965

141 HILL LILLEAN MRS MERTINE BARBARA 452-1179 WICKS HENRY GASH ESTHER MRS LIPPOLI ANTHONY 289 PEETS EDITH L MRS FURN ROOMS GL2-7951 290 TOWILL GRACE A MRS . 454-4577 291 LAMBO NELLIE MRS BERGE ARNOLD S . GL2-7637 292 CHERNYS MAX GRO GL2-4370 HANABURGH AMBROSE C . 454-2935 STANTON ELEANOR M MRS 294 HOVER ESTHER S MRS FURN RM . GL2-7309 295 KAHN & CO ACCT GL4-5550 COOKE JOHN M . GL2-0344 296 DRTUNG WM J TRUCKING . GL4-5290 297 FRENCH BARBARA GL2-2930 298 ROBBINS JAMES GL4-5542 2D FL VACANT 299 MUNICIPAL PARKING LOT 302 WHELAN JAMES BENSON ANNA R MRS GL2-9492 NIZNIK FRANK WAGNER GERALD D 471-6761 SHEAMAN JOSEPH I 452-8726 SZUREK THOS GL2-8309 UNDERWOOD JOSEPH DE GARMO DAVID BELLA FREDK NEALIS JAMES OSTRANDER HARRY 452-3973 BIALKO STEVE A NOTT JOANNE 454-2297 TEL. REAR J & K DRESS CO MFRS GR1-3270 303 EFFRON & GOLDBERG LWYRS 452-2600 452-4700 NORTHERN INDUSTRIAL SERVICE INC ELEC ENG 454-4320 304 KENNEDY KATH A GL4-7905 MORSE HAZEL MRS 454-3972 HILL GEO T 471-6496 VIELE LOUIS DIETZ HARLEY CHURCHMAN DOROTHY MRS NURSE 452-0339 REAR WOJCIECHOSKI ANTHONY P 305 GARNER GRAEME M GL2-5941 GILDERSLEEVE VICTOR T 452-4607 DAVIS PETER J GL2-5812 LANG GARY H 452-6923 306 BERG ARNOLD GR1-6247 SCHWARTZ TILLIE MRS GL4-8616 ROSS VIRGINIA 307 MAIDLA PAUL 454-9657 ANDERSON TRESSA MRS 454-9795 VACANT 308 MID-TOWN PARKING LOT 41 -CONKLIN ST BEGINS 309 MAC KENNAN MARY E . GL2-0570 310 MILLER WM G & SON FUNERAL HOME GL2-1140 MILLER WM G @ GL2-1140 GA TADICILLE

MILL ST 1965

		142
	MILL STCONTD	37
	311 BOYKAN ESTHER MRS	RE
1	FRANCIAMORE ANDREW J GL2-19	927 37
	313 COTTER JOHN I PHYS GL2-474	-
	EAGEN MADELEINE U GR1-1144	37
	SCHMIDT EDW REV	
	BECKER RUBY GL4-8416	38
_	CASEMENT MICHL L 471-1079	
	316 RICHARDSON JOSEPHINE C MRS	- 11
	318 LEDNARD CARRIE MRS	38
3	DORNEY GED R GL4-8216	
/ 1	RAGAN MARY A MRS	38
	BDYD NANCY 452-0929	36
- 1	319 COTTER MARY A GR1-0275	
	320 CLOTHES CLOSET THE USED CL	0
	GR1-5110	39
e	VINBERG BLANCHE L MRS	
	GL2-9445	-
	PORTEOUS FREDK	
1	GOLDBERG MARC 471-1918	MI
, ,	322 HILL R G AGENCY INC REAL E	ST
	INS 452-5151	
	COUNTY ALCOHOLIC BEVERAGE	
9.	CONTROL BD GL2-0890	
1	BAXTER MARGT MRS GL2-6892	3
1	CATHARINE ST INTERSECTS	5
-	324 MUNICIPAL PARKING LOT 325 FIRST EVANGELICAL LUTHERAN	7
	CHURCH GL 2-6050	, ,
	327 SCHREIBER ADAM REV GL2-694	14
3	331 ELECTRA SUPPLY CD INC	1.0
	GL2-9000	18
	CRANNEL ST ENDS	
	336 ARVANETES JOHN W FURN ROOM	s
	337 U S INTERNAL REVENUE SERV	MI
	452-3400	,,,,
1	339 WOMEN OF THE MOOSE CHPTR 4	28
	LOYAL ORDER OF MODSE	5
	POUGHKEEPSIE LODGE NO 904	6
	LOYAL ORDER OF MOOSE	7
	GL4-9268	8
	MDOSE CLUB	9

Target Street

Cross Street

<u>Source</u>

Polk's City Directory

12	296	United Whelan's corp druggists
	Libe	GL2-4970 erty begins
1	297	Rosalyn Shop women's sportswear GL4-7111
	298	Loft's Candy Shop GL4-9519 Albrecht's women's apparel
13	300	GL2-7230 Bargain Mart mdse GL4-9338
		04 Vacant Schwartz M & Co Inc men's clo
		GL4-3300
13	306	Mayflower Shop women's apparel GR1-7620
- 12	808	National Shoe Store GL4-9277
1	309	Mill End Store GL2-7930 Hartig Eliz Mrs GL4-3758
		Tripp Emma R GL4-9617 Psaltis John
ı		Roettger Alex R GL2-7243
1		Ashdown Flossie E Mrs GL4-2933 Smith Anna C Mrs GL4-3768
1	311	Berry Judith M GR1-2781 Gartland Liquor Store GL2-5000
1	OII	Accousticon of Pkpsie hearing
1		aide GR1-5765 Peggy's Beauty Salon GL4-1910
		Peggy's Beauty Salon GL4-1910 Bittner Hilda E Mrs GL4-1194
1	313	Decker Jas A GL4-6562 Pan-Arcadian Federation of
1		America French Boot Shop ladies' shoes
1		GR1-1980
1	315	Gazulis Louis GL4-7230 Collins John F tax consultant
1		GL2-4831
1	316	Kresge S S Co dept store GL2-7555
	317	Grant E V Inc paints and wall paper GR1-0610
		Gladys Beauty Salon The
	319	GL4-1920 Heiman's Inc men's and boys
-		sportwear and furnishings GL2-7850
		Beck A S Shoe Store GL2-7810
	321 322	New York Life Ins Co GL2-7100 Freni Studios Inc photog
1	322	GR1-1520
1		Wurtzel's Dept Store dry gds GL2-6310
		Warren Harold F GL2-7631 Drake D Harry GL2-4465
	324	Nugent's clo GL2-7630
	325	Young Folks Shop GR1-0620
1	327	GR1-2290
1		Noble Chas A GL4-2305
		K's Kut & Kurl beauty salon GR1-3311
1	328	Tortarella Patsy Peltz Jerome dentist GL2-8410
1	320	Farmer Fanny Candy Shop
		Triller J Coleman optom GR4-0550
1		Relyea Eliz M GL2-6214 Pierce Bessie Mrs
	329	Hoffman Chas dentist GL4-2380
		Zimmer Bros jewelers © GL4-6360
	330	Miller Leonard J dentist
		GL2-8070 Lindley Edith M Mrs
	331	Fuller Patricia Mrs GR1-6885 -335 Wallace's dept store
1		GL4-6000
1	332	GI.4-3000
1		Luckey Platt Cafeteria GL4-3000
1		Luckey Platt Beauty Salon GL4-3000
		Town Shop clothing ret GL2-7210
	341 343	Rupsis John J Store infants wear
1		GR1-1760

MAIN ST 1963

MAIN-Contd 345 Harris Jill Inc sportswear and accessories GL2-8480 345a Cedar's Luggage and Leather Goods GR1-7444 Catharine begins
347-55 Marine Midland Natl Bank of
Southeastern NY GL2-5000
348 City Drug of Poughkeepsie Inc
John Mr Hair Stylist GR1-5325 Academy begins
350 Warshaw's Shoes Inc GL2-1515
Ehlenberg Richd C jr GL1-6852 Lowe Bernice C Mrs GL2-5629 Miller Wilbert C GL4-3531 Fitterer Alberta A GL2-6827 352 Daniel's Beauty Salon GL4-1070 House of Cards greeting cards and party goods GR1-4750
354 Friedman's Shoes GL2-6440
Morgan Robt W dentist GL2-7293 356 Hat Box minrs Tobias Madeline H Mrs Sylvanie Eliz M
Plural Fashions Inc clo women's
GL2-6650
Kipp Clara L Mrs GL2-9639
357 Wood J Arnold Co jwlrs GL4-6870
LeFevre Irene V Mrs GR1-6688 Usher Jack Armstrong Charlotte M GR1-6776 Mullaly Joanna E GL4-9955
Plass Raymond jr GL4-6540
358 Charles Luggage Inc GR1-2830
Veley Emma Mrs
Gray Helen B GL4-9408
Caven Nan F Mrs GR1-7439 Koerber Fred P Rugman's Jewlers GR1-1170 359-61 Bevier & Yoakman Inc drugs GL4-4701 Bolton Surgical Co GL4-4700 360 Edell's women's apparel GL2-7740 362 Roseville Corset Shop GL2-6850 364 Payman's ladies apparel GL2-7430 Payman's Hosiery Inc Farley Lavina L Mrs Adams Ella G Mrs GL4-0747 365 MacDonald E F Stamp Co 366 Art Craft Yarn Shop Inc GR1-0660
Jackson Laurence GR1-3689
Fitterer Fannie E Mrs GL2-4553 367 Vacant 368 Kehoe Cath Mrs GL2-8376 Greco Otto GL4-0241
Erskine Connie L GL2-5055
Baker Helen L Mrs GL2-6675
370 Ehmer Karl Super Meat Market GL2-2835 372 Woolworth F W Co dept store GR1-2181 GR1-2181
373 Pkpsie Prescription Center Inc
pharm GL4-5540
Crannell begins
375 Perlmutter Furniture Co @
GR1-1200
379 VanScoy Elberon jwlr GR1-3450
380 Bob's Self Service Shoes Inc
women's shoes GL4-0590
DRIVEN SELECTION GRI - 3450 380a McShea Florists GL4-5970 381 Marshall Henry S optom GR1-3650 Marshall Atherton G optom GR1-3650 Mund Andrew L podiatrist GL4-1780 Mund Andrew L jr podiatrist Mund Carl J podiatrist GL4-1855
Mund Carl J podiatrist GL4-1855
382 Adrian's Shops clo women's
GL2-6291 382a Moselle Phillip R optometrist GL4-6350

383 Fleishman Furniture Co Inc © GL2-1600
384 De'S Jewelers GR1-3300 Who Gumulsky Mary A GL2-8088 Fowlkes Geo D GL2-7039 385 Main Grill GL2-9347 Stein Frank dentist GR1-4141 Eighmie Dorland chiropractor GL4-0480 Costantino H M electrolysis GL4-5755 Carter Mary Paint Store GRI-6226 Autographic Business Forms Inc GL4-1390 386 Serjan Edw photog GR2-2241 387 Mitchell Furniture Co Inc GR4-5500 388 Arax Photographic Co Inc photog GL2-2240 390 Terpening Theo GL2-4881 Tempo Dance Studio GL2-8910 Hollywood Venetian Blinds Co Inc GL4-8900 391a DuBois Cab Co Inc GL2-1300 392 Reick's Jewelry Store GL4-6080 393 VanBenschoten Hardware Co Inc @ GL4-8333 Ark Industrial Supply Corp GL4-4411 394 Doty & Humphrey Drug Co Inc GL2-8100 395 Sun Wall Paper Co GR1-2880 396 Secidenfeld Joseph optom GL4-1955 Lejon Cigar & Luncheonette Inc GL4-9196 397 Marks Army & Navy Store GL4-9215 399 Bollinger's Decorating Center paint & wallpaper GR1-6700 N Hamilton crosses S Hamilton begins
400 Quality Furniture Co GL2-6130
401 Abbatiello Carmine T GR1-3017
Bostwick Minnie B Mrs GR1-6851
Robinson John LeRoy Ethel Mrs
403 Sherman's Domestic Appliances &
Furniture Inc GL2-0340 Mycek John Lee Chas S GL4-2839 Brannigan John D Lekatsas Spyridon GR1-7695 Cochinos Nicholas G GR1-1902 Roussos Paulos Vacant 406 Sherman's Sleep Shop beds and bedding GL2-0340 412 New York Telephone Co GL2-9950 New York Telephone Co Engineer-ing Dept GL2-9800 New York Telephone Co Plant Dept GL2-9800 New York Telephone Co Traffic Dept GL2-9920 New York Telephone Co Coml Dept
413 Lawler Gertrude A Mrs GR1-4429
Top Tile ceramic GR1-5665
415 Twan Thos S
Gohl John F GL2-3973 Wood Anna F Mrs GR1-2326 Wood Anna F Mrs GR1-2220
417 Way Henry N
419 Bert's Wallpaper & Paint Store
GR1-2080
422-428 IBM Engineering GL4-1000
425 DuPont Paint Service GL4-5760
Borchers Florence Mrs
GL4-6584
Bauman Alice A Bauman Alice A
Mackey Wm A GL4-7697
Tony's Swap Shop clo used
Carroll Olive Mrs GL4-1698 Scriber James H GL2-1746

Sells **Answered** by the Classified Business 3 Lists in this Directory PLANNING TO MOVE? Call ROE MOVERS North American **Van Lines** Agent HUDSON VALLEY'S LARGEST ANYWHERE IN THE U.S.A. COUNTRIES Phone **GRover** 1-4100 THE AREA'S ONLY SPRINKLERED STORAGE 131-137 N. Hamilton Street Poughkeepsie

MILL ST 1963

THOMAS R. LOWERY

Commercial

GENERAL CONTRACTOR

REPAIRS AND CONSTRUCTION - STORE FRONTS

P. O. BOX 856, POUGHKEEPSIE

PHONE Globe 4-2240

Residential

MILL-Contd 280 Lawrence Betty Mrs @ GL4-5267 281 Dunbar Geo jr GL2-0597 Burroughs Mabel K Mrs GL2-6733 Heller Arth 282 Calyer Gertrude C Mrs @ GL2-3119 283 Burns Eleanor I Mrs @ GL2-0544 284 Bonesteel Leslie Burton Thos
Waldron John H GL2-5946
Gyorky Maria Mrs GL4-8434

285 Mill St Parking Lot
286 Jenks Stanley W
Campbell Margt E GL2-2961
Sheridan Sarah Mrs GR1-7041
McCrohan Cath E Mrs
288 McGuire Clara Mrs @ GL2-2119
Jeffrey Florence Burton Thos Jeffrey Florence
Ryan John E
Finn Margt M Mrs GL4-2858
Peets Edith L Mrs furn rooms
GL2-7951 290 Towill Grace Mrs @ GL4-4577 Garden crosses 291 Berge Arnold S © GL2-7637 292 Chernys Max gro © GL2-4370 Hanaburgh Ambrose Santon Eleanor M Mrs Santon Eleanor M Mrs
294 Hover Esther S Mrs furn rms
GL2-7309
295 Kahn & Co accts GL4-5550
Cooke John M @ GL2-0344
296 Ortung Wm J @ GL4-5290
297 French Barbara @
298 Robbins Jas GL4-5542 Ortung Danl R Ortung Wm J jr 299-363 Municipal Parking Lot 302 Apartments Underwood Joseph Williams John Vacant Nealis James Neznik Frank 6 Keys Walter M 8 Hirsch John GL4-9485 10 Ostrander Harry 11 Bicklo Steven ® Scheltmeyer Everett R
rear J K Dress Co dress mfrs GR1-3270
303 Effron & Goldberg lwyrs GL2-4700
Ritter Leo M lwyr GR1-7171
304 Kennedy Kath A GL4-7905
Clark Francis A GL2-3132
O'Connor Marret M GL2-0545 O'Connor Margt M GL2-0545 Baker Constance Viele Louis Zarzkcki Vom A rear Wojciehoski Anthony P GL2-1408 305 Garner Graeme M GL2-5941 Starzyk Patricia M
Davis Peter J GL2-5812
306 Berg Arnold
Schwartz Tillie Mrs GL4-8616
307 Maidla Paul GL4-9657
Veach Chas E
Austine Edw J

Avotins Edw J

Miller Wm G © 311 Boykan Esther Mrs

Crossley Mori H GL2-4593 308 Mid-Town Parking Lot

Conklin begins
309 MacKennan Mary E @ GL2-0570
310 Miller William G & Son Funeral
Homes GL2-1140

Franciamore Andrew J GL2-1927 Franciamore Andrew J GL2-1927
American Cancer Society-Dutchess
County Unit GL2-2635
313 Cotter John I phys © GL2-4743
Eagen Madeline U GR1-1144
Becker Ruby GL4-8416
McCombs Bessie GL4-4454
Larsen Lawrence B in Boy McCombs Bessie GL4-4454
Larsen Lawrence B jr Rev
316 Richardson Josephine C Mrs © furn
rms GL2-2696
318 Sable Arnold P GL2-0255
Fernandez Joseph
Leonard Carrie Mrs
319 Cotter May A 6 COL 319 Cotter Mary A @ GR1-0275 320 Clothes Closet The Clo used GR1-5110 Titanic Robt A GR1-4176 Cioffi Lucia 322 Hill R G Agency Inc ins and real est GL2-5151 Dutchess County of Alcoholic Beverage Control Office GL2-0890 Baxter Margt Mrs GL2-6892 Catharine crosses 324 Municipal Parking Lot 325 First Evangelical Lutheran Church GL2-6050

327 Schreiber Adam Rev GL2-6943 331-37 Electra Supply Co Inc elec supplies GL2-9000 Crannell ends 336 Degenhardt Jos R © furn rms GR1-1276 GR1-1276
337 U S Internal Revenue Serv GL4-5600
339 Poughkeepsie Lodge No 904
Loyal Order of Moose GL4-9268
Moose Club GL4-9268
Women of the Moose Chapter No
425 Loyal Order of Moose
340 Plastic Heat Sealing Co (whee)

340 Plastic Heat Sealing Co (whse) 341 Traendly Buick Inc GR2-3500

343 Brannigan John T 347 McCann Jas J ©

Embassy Arms hotel GL4-9357 Weeks Pete Serv Center auto repr GR1-5290 Dutchess Auto Driving School GR1-0590

350 Wingdale Motors Inc GL4-8950 Rich Shell Service Station GL4-8950

Rich Trailer Rentals GL4-8950

N Hamilton crosses

N Hamilton crosses
357 Merchants Press Inc GR1-1380
359 Knapp Roy V Inc bus lines GL2-1620
Knapp Roy V ®
Jansen Ruth M Mrs

rear Doxey Bertha Mrs GL4-6625 361 Miller Herman GL2-8652 Wildman Rena E Mrs

363 Marden Harold A GL4-7191 364 Pruden W E Co Inc auto parts (br) GL2-3700

365 Electra Industrial Distrs Inc

GL4-3160
366 Pobon Inc men's clo mfrs GL2-4590
370 Wohlfarth Susie Mrs GL1-6582
Rifenburgh Wilbur J GR1-4792 371 Vacant

771 Vacant
772 Morey Irving F GL4-3563
775 Ideal Mills Inc © knit gds mfrs
GL2-2725

Rocket Stores Inc auto accessories GL4-1260





MAIN ST 1948

800

"If It's For Your Floor, We Have It"

POUGHKEEPSIE RUG CO.

Inlaid Linoleum • Felt Base • Carpets • Rugs • Accessories **TELEPHONE 4013** 413 MAIN STREET



MATHEWS

Mason Contractor and Builder

"HOMES FROM THE FOUNDATION

UP"

PHONE 4383

39 PARK AVE. Main St-Con 299 Albrechts women's apparel △4704-M Woolworth F W Co 42732-J 303 Shwartz M & Co Inc men's clo \$6070 306 Grant W T Co dept store \$\times 4952\$

308 Boffa Mary Mrs hatter △4756 309 Mill Ends Remnant Store △6793 Smith Ada Mae practical nurse Drew Leslie C 5 A6956-W Hartig Chas A 3 Tripp Emma R 1 Brooks Jos E 2 Psaltis John 4 Smith Anna Mrs 2 Stanton Chas E 2

310 N Y Beauty Parlor 46608-W Beach Eliza Mrs 1 Wells Lynda B corsetiere △3873-W Liggett L K Co druggists Eginger Geo Stoutenburgh John jr 2 △4618-J-1

311 Harris Bertram M liquors 43603 Am Optical Co A2477
Jessen Carl R 6 A6956-M
Marra Harry C 3
313 Kustas & Chamberas tobacco

42621 Kustas Louis G notary A2621 Modern Beauty Salon A49 Tripp Elmer L sign pntr A3620

314 Nugent's National Stores Inc

women's wear
315 Dixon's dresses 45166
Lewis Store The clothing **43190** Wishing Well greeting cards \$47075 Simmons Anna M Mrs 1 47075

316 Kresge S S Co dept store \$\Delta 2887 Greek Am Rep Club Inc 43995 Gazulis Louis 2

317 Grant E V Estate of paints 4615 Hector's Glamour Studio Δ5673-W

Dunn Edw L 6 42027 318 No return

319 Heiman's men's clo 44454 320 Beck A S Shoe Store 45952 321 Scott's Inc women's clo **△3566-J**

322 Freni Studios photog Drake D Harry 2 A4618-M Cusimano Albert C 3 A4618-W

Building-Con Wurtzel Isadore dry gds A3585

324 Kresge S S Co dept store \$\Delta_3627\$ Tinkelman Abr H dentist \$\Delta4018\$

Buckhout Frederic J dental laby 4317 Canter Dorothy R electrolysis △4283

Baird Geo J chiropodist △4690

325 Lillian's Tot & Teen Shop children's clo \$\Delta 3473\$ Cole Marian 1 \$\Delta 5588-W Feldman Sol dentist \$\Delta 6014\$ Kelley Walter 6 \$\Delta 7557-M Waldorf Edw L 2 \$\Delta 5588-J\$ 327 Heyer Frank 2

Leonora Beauty Shop 41939 Singer Sewing Machine Co **45480** Noble Chas A 2 47557-R Sherow Minnie Mrs 2

328 Triller A Wesley optom \$1480 Goblick Wm E optician \$4312-M Triller J Coleman optom \$1480 Fanny Farmer Candy Shop Monahan Gilbert M 2 Relyea Eliz M 1 44752 Peltz Jerome dentist 4237

329 Zimmer Bros jwlrs A417-W
Hoffman Chas dentist A6262
Olmstead Harold F 3 A7557-J
330 Peggy Lane Shop A175
Harsh Merle 2
Miller Leonard J dentist **4355** Upton Minnie Mrs 2

332 Luckey Platt & Co dept store **42500**

333 Wallace Co The dept store \$2760

Diesing Fred J notary

337 Vacant store
339 Rosen's M S Millinery A617
341 Sutton's Linen Shop A297-R
343 Millmark Hosiery
345 Rugman's jwlrs A1462-W
345aEdell's ladies' clothing A4447

Academy st begins Catharine st begins 347 First National Bank \$117 348 DiCosta Coats & Suits \$\Delta 7021-M\$

Panes Jewelry Inc retail jwlrs A3240 Bott Raymond M Mrs 1 A1053-J Lake Mary C Mrs 3

350 Gross Home Furnishing Co 43768 Melhado Harry 2 Perkins Chas H 1 Δ4385

MAIN ST 1948

ISABEL CRYSTAL SACHER

Insurance - Annuities - Mortgage Loans THE EQUITABLE LIFE ASSURANCE SOCIETY OF THE UNITED STATES **PHONE 7320** 259 MAIN STREET, Near Market

350 Main St-Con Building—Con
Schick Stella G Mrs 1
Thurston John E 2
351 Schertz Harry 3 44298
352 Perkins & Marshall optometrists 4934-J
Daniels' Beauty Salon 41196
353 Academy Fruit Market
46176

354 Raymond's Art Shop A690 Raymond's S W Inc art gds A690

355 N Y Delicatessen & Restr Inc \$2569 Style-Master Home Products \$\Delta 6967-J\$ Burns Thos J 11 Campbell Gilbert 1 Ingraham Hazel V Mrs 6

356 Hat Box minrs
Liberty Shoe Co A2908-M
Outlet Shops Specialty Corp
The A2908-M Sylvanie Eliz M 1 Burlingame Margt S Mrs 2 **△889-J** Lance Helen Mrs 2

Plass Chester 5 \$\(^4\)6698

357 Wood J Arnold jwir \$\(^4\)611

Lusito Ida J Mrs graduate

nurse \$\(^4\)7230-W

Hanrahan Gwen Mrs 1
LaForge Arth W 2 47230-J
Ehleider Mary Mrs 3 47230-M
Lusito Frank N 2 47230-W
358 Charles Luggage & Gift Shop
46317

Oliver John H 2 Cutler Jos A 2 \$889-M Davis Sally Mrs 3 Kupetz Anna A 1 \$3308-W Mortensen Hans 3 VanNostrand Delia S Mrs 3

358½Warshaw Saml T shoes \$\Delta 2101\$

42101
359 Bevier & Yoakam drugs 426
Speedling Wm 3 47230-R
360 Town Shop dresses 46116-J
361 Mohican Co The gros 44010
364 Edward's Stores 46273
Douglas Warren 5
Herman Myrtle S Mrs 2
O'Rourks Wm 4 41619-R
Valk Anna Mrs 1 Valk Anna Mrs 1

366 Art Craft Yarn Shop \$2560 Grube Jos E 3 Reynolds May Mrs 3 Wager Ezra E 5 41619-W

367 Satz Penny Store Edmonds Wm H 4 Near Lewis 8 \$47915-J Terpening Mary E Mrs 3 \$2345-W

368 Friedman's shoes 42416 Mund Andrew L chiropodist 4448-W Mund Carl J chiropodist △448-J

Henschel Henry A 2 \$\triangle\$1838 Hughes Leonard C 2 French Beauty Studio \$\triangle\$580 Keonke Herman 2 Kirschner Roger W 3

43174-М 369 Irv's Book Shop △2441-W Ostrom Susie Mrs 1 Abbatiello Carmine T 4 Swartz Jas 4

370 French Pastry Shop Δ2624
371 Astor Theatre Δ3040
372 Windsor Dress Shop Δ3068
Charles DeParis beauty shop

△4233 O'Brien Thos E chiropodist 4623

rear Vacant

373 Bollinger's paints \$\textit{4620}\$
374 Mid Town Pharmacy Inc △2706

Crannell st begins 375 Perlmutter Furniture Co \$2700

376 Reick's Jewelry Store 4515
Nassar Edw C 2 47418-J
378 Goodman Ruth Mrs liquors

△756 Herbster Esther Mrs 1 Costello Stanley W 1 4479-R Moore Chas W 2 Ayau Alex E Leber Emilie 1 Engels Betty G 1 41822 Lucas -

379 VanScov Elberon jwlr 41215-J

380 Millman's Luncheonette 42175

381 Haggerty Floral Co 42078 382 Scheib L Co coffee roaster 4165

Chickland poultry dirs-retail **△6933-W**

382aMoselle Philip R optometrist 2841

383 Fleishman Furniture Co 41258

J. E. **ANDREWS** HARDWARE CO., INC.

Ru-Ber-Oid Roofing

> Wire Fencing

Blacksmiths' Supplies

Contractors' & Mill Supplies

Builders' Hardware

Farm Machinery

279 MAIN ST.

PHONES 3140 3141

McLEAN

REAL ESTATE

City and Suburban

58 N. HAMILTON STREET

PHONE 2550



MILL ST 1948

Home Owned and Home Operated

uckey, Platt & Company

283 Burns Eleanor I Mrs @ 1

4314

- 285 Titus Alice C © 16 \$\text{\$\Delta\$1080}\$
 286 Marks Lewis H phys 3 \$\text{\$\Delta\$705}\$
 287 Titus Alice C boarding hse ©
 12 \$\text{\$\Delta\$1080}\$
- 288 Watts Eva E Mrs 1 Δ3020 289 Lasher Ida E Mrs 1 Δ108 290 Persons Leonard © 4 Δ2042-J

Garden st intersects

291 King Edw © 2 292 Chernys Max gro 43537 Rauscher Alvin F 2 43628-R McWeeney Raymond P 2 43628-W

298 Pochman Henry 2 O'Grady Margt A 2 Teller Mary Mrs 2

- 299 Simon Harry C furn rms 5 300 Knights of Columbus, Floren-tine Council No 304 4941 Keefe John J 3 45997-W
- 301 Ringwood Mary T Mrs © 6 45023
- 302 Titus Fredk W 41782 Peterson Clara Mrs 1 △3586-M

rear Surich Sportwear Corp

- 303 Elsworth Mary J © 2 A610
 304 Schmieler Carl G 3
 Sauber Julius C H 2 A1656-R
 Druehl Fredk H 2
 Galvin Margt C 1
 Reynolds Florence Mrs 1
 Fraleigh Arth 2
 Moore Violet D Mrs 1
 Schmieler Carl G 3 A3346-J
 305 Garner Graeme M 3
 A4521
 Davis Peter J 2 A4459

Davis Peter J 2 A4459 Kahn Leonard M piano tchr

2 43346-M Phillips Chas 4 47931-W

306 Vacant 307 Kimlin J Carl 4 42152-J Butler John 4 41122-W Ciancio Jos 3 42152-R Tatar Otto J 3 43346-R

Conklin st begins

Vacant

- 309 MacKennan Mary E © 3 450 310 Miller Funeral Home 42786 Miller Wm G © 5 42786
- 311 VanKleeck Jerry 3
 Tarkos Jean furn rms A4609
 313 Cotter John I phys © 2 A3750
 Stewart Lida 1 A1999
 Flint Agnes F 2 A1656-J
 Brookes Gladys E 1 A2747
 Hawley Wm A 2

314 Storage 316 Richardson Josephine Mrs furn rms © 8 46249-W

- 318 Curtis Helen K Mrs furn rms @ 8
- 319 Cotter Mary F Mrs 4 \$1767-J Boyce Richd J phys © \$271 320 Stever Samantha C drsmkr © 4 \$41352-J
- 322 Sweet Herbert L 2 McCann Anna Mrs 1 43787 Catharine st intersects
- 324 Hendrick Hudson Hotel ₽3860
- 325 First German Evangelical Lutheran Church 45210
- 327 Post J Christian Rev 6 \$5210
- 330 Samuels Paul S © 2 △2664 331 Electra Supply Co Inc elec supplies △5203
- rear Vacant 332 Mill Street Garage 46350 332aRuss Gilmore Music Studio **△3395-R**

Crannell st ends 334 Barbiere Frank furn rms [⊚] 2 \$\Delta_{5455}\$

- 336 Degenhardt Jos R furn rms
- 11 42154-J rear Degenhardt Jos R roofer 42154-J
- 337 IOOF Fallkill Lodge No 297 44858
- 339 Moose Club 43268
- 340 Stardust Inc 341 Poughkeepsie Buick Co Inc autos \$46000
- 342 Hurley John J © 8 rear Tim's Garage auto reprs
- **△862-M** 347 Loew Clifford G serv sta © \$\Delta 5100
 - McCann Jas J @ 4

WOMEN'S AND MISSES' CLOTHING

825

MEN'S FURNISHINGS

GIFTS

YOUTH CENTER

FURNITURE

APPLIANCES

HOUSE **FURNISHINGS**

LINENS

FUR SALON

BEAUTY SALON

CAFETERIA

PHOTOGRAPHER

MAIN and ACADEMY

PHONE POUGHKEEPSIE 2500

uckey, Platt & Company

<u>Target Street</u> <u>Cross Street</u>

<u>Source</u> Polk's City Directory

220	Langer Dorothy H Mrs 3 Calyer Gertrude C Mrs 4	A5509M
202	Burns Eleanor I Mrs 💿 2	Д6441M
284	Scisco Jean 1	Д314
201	Reddy Cyril 3	
	Rabinowitz Benj 1	
285	Titus Alice C 17	△1080
286	Gordon Levi 7	∆5976
287	Sonotone of Poughkeepsie hearing	g aids
		Δ5506
287	Titus Alice C boarding house ©	18 ▲1080
000	Ackert Margt Mrs nurse	₫1080
288	Simonds Sara B W Mrs @ 3	Д3027
200	Lane Chas E phys © 4 Miller Herman 9	∆108
230		∆6417
004		intersects
291	Scott Emily 1	\$5445
292	Chernys Max gro	\$3537
	Bates Olive K Mrs 2 Deyo Olin C 3	
294	Hover Esther S Mrs 8	
295	Thompson Arch W phys	Δ632
	Sadlier Harriet M Mrs 3	∆144
296	Padworski Chas T 8	4111
297	Wilkinson Edith @ 2	△2338
	French Barbara nurse	A2338
298	Miller Lillian Mrs furn rms 8	
299	Ean Susan E boarding house	⊚ 5
200	December West & D.M. O. O.	△1656R1
201	Beardsley Harriet D Mrs © 3	Д906
90T	Ringwood Mary T Mrs © 5 Mahar Geo V	₫5023
302	Pulver Norman A @ 2	∆ 5023
002	Peterson Clara Mrs 1	Д3867 Д3586M
rear	Pulver & Cramer garage O	Д3867
303	Elsworth Mary J @ 2	Δ610
304	Schmieler Carlo G 1 Iler Grace N Mrs 1	2010
	Iler Grace N Mrs 1	
	Sauber Julius C H 2	Д921W
	Druehl Fredk H 2	
	Hibbert Lillian H Mrs 1 LaFiura Jos H 2	
205	Vacant	
309	Garner Graeme M 3 Davis Peter J 3	
	Eisner Milford W dentist 2	Д4459
	Phillips Chas 2	
306	Whited Frank L 7	△1656M
	Landmark Henrietta nurse	A 1656M
307	Ferguson Harold T chiropract	tor A446
	Haun Elinor A 1	△1544J
	Anderson Gustaf 2	△446
308	Trowheiden Phochs D	lin begins
000	Trowbridge Phoebe D © 3 DeGroat Maaike nurse	∆ 3357
309	MacKennan Belle Mrs © 5	△ 3357
310	Miller Funeral Home	Д50 Д2786
	Miller Wm G 5	A 2786
311	Daley Viola Mrs furnished rooms	10
313	Cotter John I phys © 2	Δ3750
	Stewart Lida 1	∆1999
214	Bartley Carrie Mrs 3	640,000
214	Storage	
010	Richardson Josephine Mrs furn r	ms @ 10
318	Curtis Helen K Mrs furn rms 6	△6249W
	out to the fell it with the 6	

Target Street

Cross Street

<u>Source</u> Polk's City Directory

3	87 Mill St. Phon	ne 1265 H	un
392	French Cleaners & Dyers	Д1136	1
393	VanBenschoten Hardware	Co A393	
399	Doty & Humphrey Drug (Sun Wall Paper Co	O Inc A634	,
000	Stout Fredk J 2	2,2010	- 4
	Stout Fredk J 2 Tsolovicos Nicholas 4		
	Bishop Geo C 4		0)
396	Lisko Christina Mrs 5 Spross Philip E jwlr	Д968Ј	
	Adams Robt L cigars	∆1185	
397	Brad Inc bakers	Hamilton begins	4
		Hamilton begins	
399	Pressman Stores Inc men's	The state of the s	
400	Friedman Irving cigars	∆1276W	
401	Malena Jennie A Mrs 2 Ford Allen 6		-
	Jones Howard J 2		
	LeRoy Ethel M Mrs 2		re
	Good Luck Tea Room		
402	Conklin Mary E Mrs 2 Quality Furniture Co	∆721	
403	Ace Auto Stores	∆2114	
	Ace Auto Stores New Yo k Apts	20000	
	Mycek John 2		3
	Eastwood Jennie 1 Britecliffe Arth F 3		
	Greene Wm H 2		
	Duncan Mazie A Mrs 1		- 3
404	Beverly Outfitting Co cur		- 12
406	draperies Cape Cod Fish Market &	A1376	4
100	Cape Cou Pish Market &	∆5322	
407	Porter Wm E second hand	The second secon	4
408	Porter Wm E second hand Mid Hudson Elec Sup C	orp △4780	
410	New York Fruit Market	△717	
411	Famous Shoe Store a Little Dutch Grill The	△6140	-
412	Lass Furniture Co	∆672	
413	Lass Furniture Co Weiss Edw 5	△1697W	
415	Stein's men's clo Richardson Thos B plmbrs	4 A190	18
	Richardson Florence D nu	4 A130	
	Richardson Florence D nu Williams Jennie M Mrs	3	- 3
410	VanVlack Howard 5	Д4900	
410	Detroit Supply Co Inc Soper Arthur J 2	Д3480	-
	Thystrup Anton 3	∆5213	
417	Thystrup Anton 3 Economy Drug Co Domestic Appliance Co	Д3829	
418	Boligani Catherine 1	₾6688	-
	rear Vacant		
419	Hamilton Cleaners & Dyer	rs A1574	
	Dakin Eliz Mrs 2		4
	Pierson Alonzo W 3		
	Skinner Cath C 3 Briggs Richd 3		4
	Taguer John J 3 Goebel Oliver 5		
410	Goebel Oliver 5	A 2200	4
113	2 Star Taxi Co Ross Taxi Co Lefkof Alf meats	Д3800 Д4000	
420	Lefkof Alf meats	△4860	4
420	Porter Wm E 3 Porter Royal 3	∆1859W	114
421	Peluse Chas barber		
	Russell Gilbert A pntr Mackey Wm A 1		
	Mackey Wm A 1	Appras	4
	Velie Percy L 4 Churchill Ralph A 6	Д325M	4
	Teator Bertha Mrs 1		4
100	Veach Jos E 5		4
*44	Vassar Novelty Shop Hagadorn Mary E Mrs	3	
1	Hagadorn Mary E Mrs : Sherow Edith M Mrs 4		A
423	County Meat Market	△4736	
424	Yeaple Virgil E paints Meddaugh Richd G 4	△ 578	
	Sherow Loretta Mrs 4		2
425	Berts paints	△ 5096	
	Bauman Alice A 2	45050	
	Goes Frances 4		3
426	Edmonds Wm H 6 Silver Lake Dairy	01400	3
	Cramer Cora Mrs 2	Д1406	
	Sherow Harold W 4		1

Target Street

Cross Street

<u>Source</u>

Polk's City Directory

MILL ST 1942

Turner Clare R Mrs 1 ∆5509W1 Langer Dorothy H Mrs 3 282 Calyer Gertrude C Mrs 4 **△**5509M **△6441M** 283 Burns Eleanor I Mrs @ 2 △314 284 Scisco Jean 1 Reddy Cyril 3 Rabinowitz Benj 1 285 Titus Alice C 17 △1080 286 Gordon Levi 7 **△5976** 287 Sonotone of Poughkeepsie hearing aids 287 Titus Alice C boarding house ⊚ 18 Å1080
Ackert Margt Mrs purse Д1080 288 Simonds Sara B W Mrs @ 3 △3027 289 Lane Chas E phys @ 4 **△108** 290 Miller Herman 9 △6417 Garden intersects 291 Scott Emily 1 **△5445** 292 Chernys Max gro **△**3537 Bates Olive K Mrs 2 Deyo Olin C 3 294 Hover Esther S Mrs 8 295 Thompson Arch W phys **△632** Sadlier Harriet M Mrs 3 296 Padworski Chas T 8 △144 297 Wilkinson Edith @ 2 **△2338** French Barbara nurse △2338 298 Miller Lillian Mrs furn rms 8 299 Ean Susan E boarding house © △1656R1 300 Beardsley Harriet D Mrs ⊚ 3 Д906 Д5023 301 Ringwood Mary T Mrs @ 5 Mahar Geo V **△**5023 302 Pulver Norman A @ 2 **△**3867 Peterson Clara Mrs 1
rear Pulver & Cramer garage
303 Elsworth Mary J
2
304 Schmieler Carlo G 1
Her Grace N Mrs 1 △3586M △3867 △610 Sauber Julius C H 2 Druehl Fredk H 2 Hibbert Lillian H Mrs 1 LaFiura Jos H 2 Д921W rear Vacant 305 Garner Graeme M 3
Davis Peter J 3
Eisner Milford W dentist 2 **△4459** Phillips Chas 2 306 Whited Frank L 7 △1656M Landmark Henrietta nurse A1656M 307 Ferguson Harold T chiropractor A446 Haun Elinor A 1 A1544J **△1544**J Anderson Gustaf 2 Conklin begins 308 Trowbridge Phoebe D ⊚ 3 DeGroat Maaike nurse 309 MacKennan Belle Mrs ⊚ 5 Д3357 Д3357 ∆50 ∆2786 310 Miller Funeral Home Miller Wm G 5 **△2786** 311 Daley Viola Mrs furnished rooms 10 313 Cotter John I phys ⊚ 2 Stewart Lida 1 △3750 **\$1999** Bartley Carrie Mrs 3 314 Storage 316 Richardson Josephine Mrs furn rms @ 10 △6249W 318 Curtis Helen K Mrs furn rms 6



APPENDIX E

Previous Environmental Reports



CORPORATE OFFICES
WATERFRONT VILLAGE
40 LA RIVIERE DRIVE, SUTTE 120
BUFFALO, NEW YORK 14202

Tel: 800.474.6802 716.845.6145 Fax: 716.845.6164 www.lenderconsulting.com

OFFICES

BUFFALO NEW YORK

LIMITED ENVIRONMENTAL DUE DILIGENCE: TRANSACTION SCREEN REPORT

THREE APARTMENT BUILDINGS AND VACANT GARAGE (MILL STREET PROPERTIES INCORPORATED)

ROCHESTER NEW YORK 302, 304 AND 306 MILL STREET POUGHKEEPSIE, NEW YORK

SYRACUSE NEW YORK LCS Project No. 11H1644.24

ALBANY New York

PREPARED FOR:

New York City New York Ms. Audrey Keller Hudson Valley Federal Credit Union 159 Barnegat Road Poughkeepsie, New York 12601

VALLEY COTTAGE New York

PREPARED BY:

HARRISBURG PENNSYLVANIA

LCS, INC.

40 La Riviere Drive, Suite 120 Buffalo, New York 14202 (716) 845-6145, (800) 474-6802

PITTSBURGH PENNSYLVANIA

ALLENTOWN PENNSYLVANIA

July 5, 2011

BALTIMORE MARYLAND

SALISBURY MARYLAND

CLEVELAND OHIO

1.0 EXECUTIVE SUMMARY

The following details specific findings presented in LCS' assessment. This section is provided for convenience to the reader. The reader is encouraged to read the entire report.

1.1 CONCLUSIONS/RECOMMENDATIONS:

Based on the information contained in this report, LCS reports the following about the subject property:

- 1) Further investigation that would discover or characterize contamination of the subject property by hazardous or toxic substances is not warranted. However, as a best management practice, the staining noted on-site should be properly cleaned.
- 2) A full asbestos inspection was not completed. Based on LCS' limited observations, as suspected ACMs were not friable or greatly damaged, the materials can remain in-place. However, should significant renovations or demolition be anticipated, state and federal regulations require an asbestos survey and proper handling and disposal of ACMs. If such renovations or demolition is anticipated, costs for addressing ACMs should be provided in any project estimates.
- 3) A full lead-based paint inspection was not completed. Based on LCS' limited observations, suspect lead-based paint surfaces were not considered to be peeling or chipping at the time of the site investigation. However, caution is recommended if renovations and/or remodeling of this facility are to take place. Prior to renovations, remodeling, or demolition of this facility, a detailed lead-based paint inspection may be warranted. Additionally, federal regulations may require that the property owner disclose to potential tenants the possibility of suspect lead-based paint materials being present within the facility.
- 4) A cursory visual assessment for suspect mold was undertaken as a part of this environmental screen. A full mold inspection was not requested nor completed as part of this assessment. Based on LCS' limited observations, standing water and wet concrete were noted in the vacant garage at the time of the site inspection. It should be noted that molds can grow in hidden areas not observed during LCS' site reconnaissance. Of particular concern would be areas that experience water damage and areas of high humidity. Caution should be taken following any future water releases within the subject structure. Such water releases should be addressed immediately to help prevent the formation of the mold spores. Visual evidence of mold should be addressed immediately. It is recommended that professional remediation contractors be hired to properly address such issues.
- 5) As elevated radon levels are present in the area of the subject property, radon screens within the subject structure should be conducted to assess if elevated radon concentrations are present. If periodic sampling over an extended period of time indicates elevated radon concentrations, a radon evacuation system may be warranted.

1.2 LIMITATIONS

Due to a lack of lighting in the basements and areas of thick vegetation on-site at the time of the site reconnaissance, observations on the subject property were limited. Additionally, the roofs of the subject structures were not inspected as they were not readily accessible. Review of historical operations was limited to the historical use sources identified within this report. It should be noted that at the time of the site reconnaissance, LCS was only granted access to select apartment units within the subject structures. Lastly, LCS has yet to receive all responses from regulatory information requests.

To the best of LCS' knowledge, the information contained in this report is true and accurate. LCS personnel have exercised due diligence in the compilation of the information contained herein appropriate to environmental professionals engaged in investigations of this sort. LCS makes no guarantees regarding the accuracy of information gained from other sources.

The subject property location and boundaries as understood by LCS are depicted in the maps appended to this report. It is the responsibility of the reader to verify that the location and boundaries depicted herein are correct.

Refer to the appendices for additional limitations.

1.3 RELIANCE/SIGNATURES

LCS authorizes Hudson Valley Federal Credit Union to use the above-referenced LCS report in order to determine its interest in refinancing of the said subject property.

We appreciate the opportunity to be of service to you and look forward to servicing your environmental needs in the future. If you have any questions regarding the enclosed report, or wish to discuss it further, please do not hesitate to contact Ms. Julie Daly, the LCS General Manager associated with this project. We will make ourselves available at your convenience.

This report constitutes the findings and recommendations of LCS' investigation conducted for the referenced subject property as inspected and reviewed by the following:

Julie A. Daly

General Manager

Ryan Welch

Environmental Analyst

2.0 PURPOSE

The primary purpose of this Transaction Screen was to identify potential environmental concerns (PECs) on the subject property. A *potential environmental concern* is defined by the ASTM standard as "the possible presence of any hazardous substances or petroleum products on a property under conditions that indicate an existing release, a past release, or a material threat of a release of any hazardous substance or petroleum products into structures or into the ground, ground water, or surface water of the property. The term includes hazardous substances or petroleum products even under conditions in compliance with laws. (Note that "threat of release" is generally understood to be present when hazardous substances or petroleum products are poorly managed (for example in corroded tanks or damaged containers) but the release of the contaminants has not yet occurred, and there is an opportunity to take response action to prevent a release of the contaminants.)"

ASTM states that this practice is intended to provide the user with a limited level of environmental due diligence and evaluation of business environmental risk associated with the subject property. This study should not be considered a Phase I environmental site assessment and should not be misconstrued as being completed to meet either the USEPA AAI or the ASTM 1527-05 Standard. If the user of this report desires to qualify for one of the CERCLA Landowner Liability Protections, this practice should not be applied. Rather, the ASTM E 1527-05 (Phase I Environmental Site Assessment Process) should be used.

3.0 SCOPE OF WORK

The scope of this Limited Environmental Due Diligence: Transaction Screen Process included the following sources of information. (For a list of references see the appendix.)

- A) Historical fire insurance maps, historic topographic maps, city directories and limited local municipal information to assess historic site uses.
- B) Reasonably ascertainable federal and state Standard Environmental Record Sources to approximate minimum search distances as defined by ASTM 1528-06 as provided by FirstSearch Technology Corporation and purchased by LCS.
- C) Interviews with the site owner/representative (see enclosed Questionnaire) and local regulators.
- D) A visual site reconnaissance of the subject property and facilities and improvements on the subject property, including: review of on-site topography; assessment of chemical use, hazardous waste handling/disposal practices on the subject property; assessment of the presence or likely presence of a release or threatened release of hazardous substances and/or non-hazardous waste; review of suspect PCBs; review of bulk storage tanks including ASTs and USTs; and a visual review of immediately adjacent properties from the subject property. See enclosed Questionnaire.
- E) While not included in the ASTM standard, LCS' site reconnaissance also included a cursory visual inspection of the subject property, facilities and improvements for suspect mold, ACMs and lead-based painted surfaces. Such should not be considered a complete inspection for these items.

4.0 SITE RECONNAISSANCE

The subject property, identified as three apartment buildings and a vacant garage, located at 302, 304 and 306 Mill Street, is approximately 0.39 acres in size, includes 12 apartment units and a vacant garage, and is developed with the following four structures:

- 302 Mill Street: Three-story structure with a basement built in at least 1887 and utilized as apartments.
- 304 Mill Street: Three story structure with a basement built in at least 1887 and utilized as apartments.
- 306 Mill Street: Three-story structure with a basement built at least 1887 and utilized as apartments.
- Vacant garage: Single story structure built in at least 1952 and is currently vacant.

Exterior portions of the property included asphalt parking areas, concrete sidewalks, greens areas, trees and overgrown vegetation.

The site investigation was conducted on June 20, 2011, by Ms. Julie Daly, General Manager for LCS. LCS was accompanied by Mr. Jason Palomino, maintenance personnel at the subject property for seven years, who identified property boundaries and provided access to the subject property. A copy of our Site Condition Report is attached.

The following summarizes LCS' observations.

Item	Identified	Comments
	on-site	
HS/PP ¹ with Identified Uses	Y	Refer to "Storage Tanks" below for Hazardous Substances/Petroleum Products.
Storage Tanks	Y	Two manifolded active 275-gallon fuel oil ASTs were noted in the basement of the 302 Mill Street property.
		One active 275-gallon fuel oil AST was noted in each of the 304 and 306 Mill Street properties and the vacant garage.
		Vent and fill pipes associated with the above reference ASTs were noted in all of the apartment buildings. [The fill port and vent pipe associated with the vacant garage AST could not be located due to overgrown vegetation.]
Odors	N	None
Pools of Liquid	Y	Standing water and areas of wet concrete were noted in the vacant garage.
Drums	N	None
HS/PP without Identified Uses	N	None
Unidentified Substance Containers	N	None
Suspect PCBs	Y	Fluorescent lights were noted in the apartments and common areas of the subject structures.
Heating/Cooling	Υ	Fuel oil in all subject structures
Interior Stains/Corrosion	Y	Staining was noted near the hot water heater in the basement of the 304 Mill Street building.
Drains and Sumps	N	None
Pits, Ponds and Lagoons	N	None
Stained Soil or Pavement	N	None
Stressed Vegetation	N	None
Solid Waste	Y	General refuse generated on-site was noted stored in a dumpster and transported off-site by Royal.

_

¹ HS/PP – Hazardous substances/petroleum products

4.0 SITE RECONNAISSANCE (continued):

Hazardous/Regulated Waste	N	None
Waste Water (not sanitary)	N	None
Wells	N	None
Septic Systems	N	None
Suspect ACMs	Y	No friable or significant damage noted.
Suspect lead-based paint	Y	No significant damage noted.
Suspect mold	N	None
Other issues	N	None

Photographs of the subject property were taken by LCS with the objective of documenting the physical condition of the subject property and any improvements thereon. Photographs are included in the appendix of this report.

5.0 OWNER/OPERATOR INTERVIEW

LCS provided the ASTM Transaction Screen Questionnaire to Mr. Ashok Kumar of Mill Street Properties, representing the owner/operator of the subject property. This document requests information regarding historic and current site and adjacent site uses. It also requests information on environmental liens, litigation and other issues that may pose a concern to the subject property.

No significant environmental concerns were identified by Mr. Kumar. A copy of the questionnaire is attached.

6.0 SUBJECT PROPERTY HISTORY AND USE

The historical use of the subject property has been researched through review of historic maps, city directories, historic topographic maps, and/or other reasonably obtainable municipal information. The following summarizes LCS' historical research.

Sanborn Maps

FirstSearch provided, and LCS reviewed, historical maps dating 1887, 1895, 1913, 1950, 1952, 1984 and 1990 (see attached). Based on those maps, the subject property has been identified as being developed with the existing subject structures since at least 1887 (apartment buildings) and at least 1952 (vacant garage). The apartment buildings have historically been utilized residentially and the vacant garage was historically utilized commercially (including a clothing factory from at least 1952 until at least 1984) from at least 1952 to at least 1990. The subject property historically included private garages and sheds. No adjacent sites of potential environmental concern were identified on those maps.

City Directories

As the historical use of the subject property was adequately determined based on Sanborn maps, directories were not reviewed.

6.0 SUBJECT PROPERTY HISTORY AND USE (continued):

Municipal Information

As required by the local regulator, a FOIA request was forwarded to the City of Poughkeepsie Building Department on June 22, 2011 and the NYSDEC on July 1, 2011. **As of the date on this report, LCS has not received a response.** Any response information that would alter or affect the findings and conclusions of this report will be forwarded as an addendum to this report when it is received by LCS.

According to information obtained through the Dutchess County Parcel Access website (http://geoaccess.co.dutchess.ny.us/parcelaccess/) and real-info.com, the subject property was identified as the following:

Parcel No.	6162-77-112116-0000	6162-77-116114-0000	6162-77-121116-0000
Acreage	0.10	0.19	0.10
Current owner	Mill Street Properties,	Mill Street Properties,	Mill Street Properties,
	Incorporated	Incorporated	Incorporated
Past owner(s)	Mix Construction Company	None Listed	None Listed
	Incorporated (sold 2001) and		
	Joseph Sanchez (sold 2004)		
Utilities provided	Municipal water and sewer;	Municipal water and sewer;	Municipal water and sewer;
	public electric and natural	public electric and natural	public electric and natural
	gas	gas	gas
Building square footage	7,056 (realinfo.com) and	4,264 (realinfo.com) and	2,990 (realinfo.com) and
	4,424 (Dutchess County	5,520 (Dutchess County	2,724 (Dutchess County
	Parcel Access)	Parcel Access)	Parcel Access)
Building construction date	1951 (realinfo.com) and	1967 (realinfo.com) and	Not listed (realinfo.com) and
	1921 (Dutchess County	1920 (Dutchess County	1900 (Dutchess County
	Parcel Access)	Parcel Access)	Parcel Access)

There was no indication of historic heating systems or previous site development.

Owner/Operator Interview

According to the site contact, the existing subject structures were constructed in early 1900's. The site contact was unaware of the prior operations on the subject property.

Historic Topographic Maps

The subject property is included on the Poughkeepsie Quadrangle Topographic Map dated 1957 (photorevised 1982). Due to the extensive development in the area of the subject property, individual structures are not indicated on this map.

Previous Study

No previous studies were supplied to LCS for review relative to the subject property

7.0 PHYSICAL AND HYDROGEOLOGIC SETTING

The subject property is included on the Poughkeepsie Quadrangle Topographic Map dated 1957 (photorevised 1982). This map indicates that the elevation of the subject property is approximately 190 feet above mean sea level.

The subject property does not have any open water bodies or surficial water bodies located on-site. Surface drainage appears to flow in a direction toward the lowest elevated points on-site and/or toward the closest storm drains on-site. Groundwater flow direction would be presumed to flow down the local topographic gradient.

8.0 REGULATORY DATABASE INFORMATION

Regulatory information involving the subject property was obtained through a commercial database search company. The following summarizes LCS' regulatory research.

Federal and state environmental regulatory information was provided by FirstSearch and is attached. [While ASTM-defined radii were used where appropriate, the radii may have been modified due to the size of the site or the nature of the area, as permitted under the ASTM standard. Databases not included in the standard ASTM standard required databases were searched to radii based on LCS' experience.]

Any sites unplottable by FirstSearch were also reviewed, to the extent practical based on site name and address, to assess whether they are also present within their appropriate radii. Any listings for the subject property or any adjacent sites are included in the details below.

To augment the information provided by FirstSearch, a FOIA request was forwarded to the appropriate regulatory agency for information concerning the subject property. To date, a complete response has not been received by this agency.

No sites were identified within the appropriate radii, except for the following:

SUBJECT PROPERTY:

According to the FirstSearch report, the subject property was not identified.

ADJACENT SITES:

According to the FirstSearch report, no adjacent properties were identified.

OTHER LISTINGS:

The following sites were also identified in the FirstSearch report:

There is one CERCLIS-NFRAP listed hazardous waste site located within a one-quarter mile radius of the subject property. This site (Mill Street Site addressed at 368 Mill Street) is located over one-eighth mile from the subject property. There do not appear to be potential environmental conditions at the subject property based on the listed site due to the distance to the subject property and/or the status of the listed site.

8.0 REGULATORY DATABASE INFORMATION

OTHER LISTINGS (continued):

There is one RCRA CORRACTS listed facility located within a one-mile radius of the subject property. This site (James Burn International Division of Standex Company addresses at 205 Cottage Street) is located over one-half mile from the subject property. This information is not considered a potential environmental condition at the subject property based on the listed site due to the distance to the subject property.

There is one RCRA non-CORRACTS TSD facility located within a one mile radius of the subject property. This site (Naval Reserve Center addressed at 75 Oakley Street) is located over one-half mile from the subject property. There do not appear to be potential environmental conditions at the subject property based on the listed site due to the lack of reasonably ascertainable or practically reviewable records indicating a significant release at the listed facility and/or the distance to the subject property.

There are seven State/Tribal sites located within a one mile radius of the subject property. The closest such site (IBM B991 addressed at High Street) is located over one-quarter mile from the subject property; soil sampling has identified both lead and methylene chloride at this site. However, this information is not considered a potential environmental condition at the subject property based on the listed sites due to the distance to the subject property.

There are 39 NYSDEC listed spill sites attributed to LUSTs and 162 additional spill sites located within a one-half mile radius of the subject property. Of these 201 spill sites, several are still considered "active" or "historic active" by the NYSDEC, while the remaining sites are classified as either "inactive" or "closed." [A status of "closed" indicates the spill was remediated and the NYSDEC file closed with no further remediation required. A status of "inactive" indicates the contamination may remain but no further remediation is required. A status of "active" indicates further remediation or investigation is necessary.] The closest "active" site is located over approximately 500 feet from the subject property and involved #2 fuel oil contamination discovered during a tank removal. Based on this limited information, this spill is not likely to pose a significant concern to the subject property. In addition, LCS' experience suggests the property owner would not be liable for on-site contamination that resulted from such an off-site release. This information is not a potential environmental condition at the subject property based on the listed spill sites due to the "closed" or "inactive" status of many the listed spills and/or the distance to the subject property.

There is one State Brownfield site located within a one-quarter mile radius of the subject property. This site (400 Block Restoration Area addressed at 366, 372, 413 and 466 Main Street) is located over one-eighth mile from the subject property. The main contaminants of concern at this site are PCBs, VOCs, and PAHs; the scope of the remediation included removal of six USTs and demolition of all structures on site. Soil contaminated with elevated levels of petroleum, metals and PCBs has been excavated and removed from the site. This information is not considered a potential environmental condition at the subject property based on the listed site due to the distance to the subject property.

The discussion included above regarding adjacent and/or nearby properties is based on information supplied to LCS as well as LCS' observations of nearby properties at the time of the site reconnaissance. It should be noted that any property can be affected by various sources of point and non-point source pollution. The number of reported spills and complaints in the vicinity of the subject property may be an indicator of point source pollution in the area of the subject property. Non-point sources are common in rural areas (e.g., runoff from agricultural fields). Further study would be required to positively confirm whether the subject property has been impacted by nearby properties.

9.0 RADON

Radon is a radioactive gas that occurs naturally from the breakdown of uranium in rock. Radon can be found in high concentrations in soils and rock containing uranium, shale, granite, phosphate and pitchblende. Radon may also be found in soils contaminated with certain types of industrial wastes such as the byproducts from uranium or phosphate mining. Radon gas can move through small fractures in soil and rock and can seep into a structure through dirt floors, cracks in the floors and walls, drains, sumps pipes and pores. Radon has been associated with increased risks of developing lung cancer.

The apartment subject buildings are constructed with full basements. The NYSDOH Radon Detector Distribution Program report for October 2009 suggests an average basement radon reading of 5.50 pCi/L for Poughkeepsie. The NYSDOH recommends taking measures to reduce basement radon concentration to below 4.0 pCi/L. Elevated radon levels are present in the area of the subject property. Radon screens within the subject structure should be conducted to assess if elevated radon concentrations are present. If periodic sampling over an extended period of time indicates elevated radon concentrations, a radon evacuation system may be warranted.



APPENDIX F

Regulatory Review Database Report

302, 304 and 306 Mill Street 302, 304 and 306 Mill Street Poughkeepsie, NY 12601

Inquiry Number: 05271648.2r

May 02, 2018

EDR Summary Radius Map Report



6 Armstrong Road, 4th floor Shelton, CT 06484 Toll Free: 800.352.0050 www.edrnet.com

TABLE OF CONTENTS

SECTION	PAGE
Executive Summary	ES1
Overview Map.	2
Detail Map.	. 3
Map Findings Summary.	4
Map Findings.	8
Orphan Summary.	248
Government Records Searched/Data Currency Tracking.	GR-1
GEOCHECK ADDENDUM	
Physical Setting Source Addendum	A-1
Physical Setting Source Summary	A-2
Physical Setting SSURGO Soil Map.	A-5
Physical Setting Source Map	A-9
Physical Setting Source Map Findings.	A-11
Physical Setting Source Records Searched	PSGR-1

Thank you for your business.Please contact EDR at 1-800-352-0050 with any questions or comments.

Disclaimer - Copyright and Trademark Notice

This Report contains certain information obtained from a variety of public and other sources reasonably available to Environmental Data Resources, Inc. It cannot be concluded from this Report that coverage information for the target and surrounding properties does not exist from other sources. NO WARRANTY EXPRESSED OR IMPLIED, IS MADE WHATSOEVER IN CONNECTION WITH THIS REPORT. ENVIRONMENTAL DATA RESOURCES, INC. SPECIFICALLY DISCLAIMS THE MAKING OF ANY SUCH WARRANTIES, INCLUDING WITHOUT LIMITATION, MERCHANTABILITY OR FITNESS FOR A PARTICULAR USE OR PURPOSE. ALL RISK IS ASSUMED BY THE USER. IN NO EVENT SHALL ENVIRONMENTAL DATA RESOURCES, INC. BE LIABLE TO ANYONE, WHETHER ARISING OUT OF ERRORS OR OMISSIONS, NEGLIGENCE, ACCIDENT OR ANY OTHER CAUSE, FOR ANY LOSS OF DAMAGE, INCLUDING, WITHOUT LIMITATION, SPECIAL, INCIDENTAL, CONSEQUENTIAL, OR EXEMPLARY DAMAGES. ANY LIABILITY ON THE PART OF ENVIRONMENTAL DATA RESOURCES, INC. IS STRICTLY LIMITED TO A REFUND OF THE AMOUNT PAID FOR THIS REPORT. Purchaser accepts this Report "AS IS". Any analyses, estimates, ratings, environmental risk levels or risk codes provided in this Report are provided for illustrative purposes only, and are not intended to provide, nor should they be interpreted as providing any facts regarding, or prediction or forecast of, any environmental risk for any property. Only a Phase I Environmental Site Assessment performed by an environmental professional can provide information regarding the environmental risk for any property. Additionally, the information provided in this Report is not to be construed as legal advice.

Copyright 2018 by Environmental Data Resources, Inc. All rights reserved. Reproduction in any media or format, in whole or in part, of any report or map of Environmental Data Resources, Inc., or its affiliates, is prohibited without prior written permission.

EDR and its logos (including Sanborn and Sanborn Map) are trademarks of Environmental Data Resources, Inc. or its affiliates. All other trademarks used herein are the property of their respective owners.

A search of available environmental records was conducted by Environmental Data Resources, Inc (EDR). The report was designed to assist parties seeking to meet the search requirements of EPA's Standards and Practices for All Appropriate Inquiries (40 CFR Part 312), the ASTM Standard Practice for Environmental Site Assessments (E 1527-13), the ASTM Standard Practice for Environmental Site Assessments for Forestland or Rural Property (E 2247-16), the ASTM Standard Practice for Limited Environmental Due Diligence: Transaction Screen Process (E 1528-14) or custom requirements developed for the evaluation of environmental risk associated with a parcel of real estate.

TARGET PROPERTY INFORMATION

ADDRESS

302, 304 AND 306 MILL STREET POUGHKEEPSIE, NY 12601

COORDINATES

Latitude (North): 41.7043480 - 41° 42' 15.65" Longitude (West): 73.9258690 - 73° 55' 33.12"

Universal Tranverse Mercator: Zone 18 UTM X (Meters): 589370.6 UTM Y (Meters): 4617295.5

Elevation: 179 ft. above sea level

USGS TOPOGRAPHIC MAP ASSOCIATED WITH TARGET PROPERTY

Target Property: TI

Source: U.S. Geological Survey

AERIAL PHOTOGRAPHY IN THIS REPORT

Portions of Photo from: 20150522 Source: USDA

Target Property Address: 302, 304 AND 306 MILL STREET POUGHKEEPSIE, NY 12601

MAP ID	SITE NAME	ADDRESS	DATABASE ACRONYMS	RELATIVE ELEVATION	DIST (ft. & mi.) DIRECTION
A1	KUMAR / EFFRON PROPE	304 MILL STREET	NY Spills		TP
Reg	HUDSON RIVER PCBS	NO STREET APPLICABLE	NPL, SEMS, RCRA-SQG, US ENG CONTROLS, US INST	Same	4006, 0.759, West
A2	STEINBERG : ELEVATOR	27 GARDEN STREET	NY Spills	Higher	107, 0.020, West
A3	RESIDENCE	295 MILL STREET	NY Spills	Higher	140, 0.027, NNW
B4	WCZX RADIO	319 MILL STREET	NY Spills	Lower	208, 0.039, ENE
C5	SONO TEK INC	313 MAIN MALL	RCRA NonGen / NLR, FINDS, ECHO, NY MANIFEST	Higher	248, 0.047, SSW
C6	RIDLEY-LOWELL INSTIT	289-291 MAIN MALL	NY UST	Higher	285, 0.054, WSW
B7	FALLKILL CREEK	57 CATHRINE ST	NY Spills	Lower	297, 0.056, NE
D8	THE BANK OF NEW YORK	285 MAIN MALL	NY UST	Higher	326, 0.062, WSW
D9	CITY OF POUGHKEEPSIE	41 CIVIC CENTER PLAZ	NY UST	Lower	376, 0.071, West
E10	HRH LEAD ABATEMENT S	55 GARDEN STREET	NY SHWS	Higher	391, 0.074, North
E11	H R H NEIGHBORHOOD H	55 GARDEN ST	RCRA-LQG, NY MANIFEST, NJ MANIFEST	Higher	391, 0.074, North
F12	CHG&E FIRE	ACADEMY & MAIN STREE	NY Spills	Higher	440, 0.083, South
F13	HSBC BANK	347 MAIN STREET	NY LTANKS	Higher	452, 0.086, South
F14	HSBC	347 MAIN MALL	NY UST	Higher	452, 0.086, South
G15	ELECTRA SUPPLY COMPA	331-337 MILL STREET	NY UST	Lower	495, 0.094, East
G16	ELECTRA SUPPLY CO.	331 MILL STREET	NY Spills	Lower	495, 0.094, East
G17	ELECTRA SUPPLY COMPA	331-337 MILL STREET	NY AST	Lower	495, 0.094, East
F18	LUCKEY PLATT BUILDIN	332 - 346 MAIN STREE	NY ERP	Higher	509, 0.096, South
F19	LUCKEY PLATT EQUITIE	332 MAIN STREET	NY AST	Higher	509, 0.096, South
H20	FIRST CONGREGATIONAL	269 MILL ST	NY LTANKS, NY Spills	Lower	520, 0.098, NNW
E21	RESIDENCE	69 GARDEN STREET	NY Spills	Higher	556, 0.105, North
F22	BASEMENT	354 MAIN STREET	NY LTANKS	Higher	565, 0.107, SSE
123	FIRST BAPTIST CHURCH	260 MILL STREET	NY AST	Lower	616, 0.117, WNW
124	FIRST BAPTIST CHURCH	260 MILL STREET	NY UST	Lower	616, 0.117, WNW
F25	COMMERCIAL	360 MAIN ST	NY Spills	Higher	624, 0.118, SSE
J26	ROADWAY	IN FRONT 1 CIVIC CEN	NY Spills	Lower	650, 0.123, West
K27	MICHAELS GARAGE	57 CATHERINE ST	EDR Hist Auto	Lower	662, 0.125, ENE
H28	POUGHKEEPSIE JOURNAL	MANSION STREET	NY Spills	Higher	679, 0.129, NNW
J29	G. F. REFUSE T.S.	240 MAIN STREET	NY SWF/LF	Lower	699, 0.132, West
J30	G. F. REFUSE T.S.	240 MAIN STREET	NY RGA LF	Lower	699, 0.132, West
L31	CORDARO RESIDENCE	63 CANNON STREET	NY Spills	Higher	702, 0.133, South
32	WOOLWORTH	374 MAIN STREET	NY Spills	Higher	716, 0.136, SSE
33	POUGHKEEPSIE JOURNAL	85 CIVIC CENTER PLZ	NY AST, NY Spills, RCRA NonGen / NLR, FINDS, ECHO,.	Higher	724, 0.137, NNW
L34	CITY CLEANERS & DYER	21 ACADEMY ST	EDR Hist Cleaner	Higher	730, 0.138, South
L35	21 ACADEMY STREET	21 ACADEMY STREET	NY SHWS	Higher	730, 0.138, South
L36	CITY CLEANERS OF POU	21 ACADEMY ST.	NY DRYCLEANERS	Higher	730, 0.138, South
M37	STORM DRAIN:FALLKILL	116 MANSION STREET	NY Spills	Lower	738, 0.140, NNE
M38	VACANT HOUSE	102 MANSION ST	NY Spills	Lower	738, 0.140, North

Target Property Address: 302, 304 AND 306 MILL STREET POUGHKEEPSIE, NY 12601

MAP ID	SITE NAME	ADDRESS	DATABASE ACRONYMS	RELATIVE ELEVATION	DIST (ft. & mi.) DIRECTION
N39	DUTCHESS WHOLESALERS	341 MILL ST	NY LTANKS	Lower	739, 0.140, ESE
H40	SUPER SUDS	49 CIVIC CENTER PLAZ	NY Spills	Lower	750, 0.142, NW
H41	SUPER SUDS LAUNDROMA	49 CIVIC CENTER PLZ	EDR Hist Cleaner	Lower	750, 0.142, NW
O42	ACADIA HUDSON LLC	21 MARKET STREET	NY LTANKS, NY TANKS	Lower	760, 0.144, WSW
P43	#2 FUEL OIL / WEED K	42 CANNON STREET	NY Spills	Lower	764, 0.145, SSW
O44	BARDAVON THEATER	35 MARKET ST	NY Spills	Higher	770, 0.146, WSW
K45	CATHERINE ST COMM CT	69 CATHERINE ST	NY LTANKS, NY Spills	Lower	773, 0.146, NE
Q46	JOHNNY ON THE SPOT C	51 CIVIC CENTER PLAZ	NY DRYCLEANERS	Lower	775, 0.147, NW
L47	COMMUNITY ACTION DUT	77 CANNON STREET	NY Spills	Higher	784, 0.148, South
M48	CURTIOUS CAR WASH	AND CONKLIN STS	NY Spills	Lower	784, 0.148, NNE
M49	MANSION ST BRIDGE	MANSION STREET	NY Spills	Lower	784, 0.148, NNE
N50	S & J SERVICE STATIO	349 MILL ST	EDR Hist Auto	Lower	791, 0.150, ESE
L51	C/POK. PARKING LOT;	58 CANNON ST	NY Spills	Lower	808, 0.153, SSW
L52	SLANZI : RENTAL	81 CANNON ST	NY Spills	Higher	810, 0.153, South
M53	FALL KILL CREEK	CONKLIN ST & MANSION	NY Spills	Lower	815, 0.154, NNE
J54	D.C.DEPT.OF SOC.SER.	16 MARKET ST	NY LTANKS	Lower	824, 0.156, WSW
N55	CAR CARRIER	MILL STREET/HAMILTON	NY Spills	Lower	835, 0.158, ESE
K56	ADAMS/CHURCH	73 CATHARINE ST	NY Spills	Lower	844, 0.160, NE
P57	#2 FUEL OIL / WEED K	46 CANNON ST	NY Spills	Lower	850, 0.161, SSW
Q58	CITY OF POK.PARKING	61 CIVIC CENTER PLAZ	NY LTANKS	Lower	858, 0.162, NW
O59	MARIST COLLEGE	ROUTE 9	NY Spills	Lower	861, 0.163, WSW
O60	IBM	ROUTE 9	NY Spills	Lower	861, 0.163, WSW
O61	CENTRAL HUDSON	SOUTH AVE	NY Spills	Lower	861, 0.163, WSW
O62	HUDSON RIVER	BET. IBM & MIDHUDSON	NY Spills	Lower	861, 0.163, WSW
O63	WARAYAS PARK	MAIN ST	NY Spills	Lower	861, 0.163, WSW
O64	M B M COMP./TRI.CO.P	39 MARKET ST	NY LTANKS	Lower	871, 0.165, WSW
R65	CHG&E: POLE # 18696	ACTUAL SITE LOC. MAN	NY Spills	Lower	875, 0.166, NE
66	FALLKILL CREEK	N HAMILTON ST & RT 4	NY Spills	Lower	908, 0.172, East
S67	COURTHOUSE ANNEX	235 MAIN ST	NY LTANKS, NY Spills	Lower	911, 0.173, West
O68	DUTCHESS CTY. OFFICE	22 MARKET STREET	NY LTANKS, NY Spills	Lower	928, 0.176, WSW
R69	D'SOUZA RES.: 1K UST	144 MANSION ST	NY Spills	Lower	947, 0.179, NE
R70	PRIVATE RESIDENCE	140 MANSION STREET	NY Spills	Lower	949, 0.180, NE
S71	228 MAIN STREET	228 MAIN STREET	NY Spills	Lower	963, 0.182, West
S72	SOIL	228 MAIN ST	NY Spills	Lower	963, 0.182, West
T73	IN THE SOIL	45 MARKET STREET	NY Spills	Lower	973, 0.184, SW
R74	G I CLEANERS & DYERS	139 MANSION ST	EDR Hist Cleaner	Lower	974, 0.184, NE
U75	ZAFFAR SERVICE STATI	355 MILL ST	EDR Hist Auto	Lower	1008, 0.191, ESE
U76	GETTY #00179	355 MILL STREET	NY LTANKS, NY UST, NY AST, NY Spills	Lower	1008, 0.191, ESE
V77	LOUSSEDES LAUNDRY IN	15 S HAMILTON ST	EDR Hist Cleaner	Higher	1026, 0.194, SSE

Target Property Address: 302, 304 AND 306 MILL STREET POUGHKEEPSIE, NY 12601

MAP	SITE NAME	ADDRESS		LATIVE	DIST (ft. & mi.)
ID T78	AA TRUCKING CORP.: H	ADDRESS 51 MARKET ST	DATABASE ACRONYMS ELINY Spills	EVATION Lower	DIRECTION 1042, 0.197, SW
V79	FAITH APOSTOLIC MINI	109 CANNON ST	NY Spills	Higher	1052, 0.199, SSE
W80	PAYLESS / TUSCONA RE	37-39 ACADEMY ST	NY Spills	Lower	1053, 0.199, South
U81	EQUIPMENT FAILURE	364 MILL ST	NY Spills	Lower	1071, 0.203, ESE
X82	"400 BLOCK" RESTORAT	413-441 MAIN ST	NY ENG CONTROLS, NY INST CONTROL, NY ERP, NY	Higher	1091, 0.207, SE
S 83	UNKVEH/POK	MAIN ST & COLUMBUS A	NY Spills	Lower	1100, 0.208, West
U84	MILL STREET SITE	368 MILL STREET	SEMS-ARCHIVE	Lower	1103, 0.209, ESE
W85	INTERSECTION	CHURCH @ ACADEMY STS	NY Spills	Lower	1108, 0.210, South
W86	VAN LEUVENS SUPER SE	44 ACADEMY ST	EDR Hist Auto	Lower	1140, 0.216, South
X87	NY TEL	412 MAIN ST	NY Spills	Higher	1145, 0.217, SE
V88	CHG&E: TRANSFORMER O	HAMILTON AVE AND CAN	NY Spills	Higher	1155, 0.219, SSE
T89	NYSDMNA - NEW YORK S	61 MARKET ST	NY LTANKS, RCRA NonGen / NLR, NY MANIFEST	Lower	1155, 0.219, SW
V90	CHG&E: MANHOLE #110	SOUTH HAMILITON& CAN	NY Spills	Higher	1155, 0.219, SSE
Y91	BARRY SCOTT INSURANC	220 MAIN ST	NY Spills	Lower	1168, 0.221, West
92	OUR LADY OF LORDS	29 NORTH HAMILTON ST	NY LTANKS, NY Spills	Lower	1196, 0.227, East
T93	60 MARKET ST OFFICE	60 MARKET ST	NY UST, NY Spills	Lower	1198, 0.227, SW
Z 94	MOBIL	55 WASHINGTON STREET	NY LTANKS, NY UST, NY AST, NY Spills	Lower	1204, 0.228, NNW
Z 95	A & M SERVICE CENTER	55 WASHINGTON ST	EDR Hist Auto	Lower	1204, 0.228, NNW
96	FALLKILL: SEPTIC	HAMILTON ST/MANSION	NY Spills	Lower	1215, 0.230, ENE
Y97	BROFMAN RESIDENCE	214 MAIN STREET	NY Spills	Lower	1215, 0.230, West
AA98	CHURCH STREET AUTO C	178 CHURCH ST	EDR Hist Auto	Lower	1216, 0.230, SW
AB99	S & B AUTO REPAIR	380 MILL ST	EDR Hist Auto	Lower	1243, 0.235, ESE
AB100	J & L RADIATOR	380 MILL ST	NY LTANKS	Lower	1243, 0.235, ESE
AA101	ROADWAY	MARKET ST AND CHURCH	NY Spills	Lower	1255, 0.238, SW
102	D.C.MENTAL HEALTH CE	WASHINGTON STREET	NY Spills	Lower	1268, 0.240, WSW
Z103	MACABE & MACK OFFICE	63 WASHINGTON	NY Spills	Higher	1302, 0.247, NNW
AC104	GALGANO: RENTAL	33 SOUTH HAMILTON ST	NY Spills	Higher	1304, 0.247, SSE
AC105	ST MARYS II	26 S HAMILTON ST	NY LTANKS	Higher	1305, 0.247, SSE
106	QUEEN CITY LOFTS	178-182 MAIN STREET	NY BROWNFIELDS	Lower	1630, 0.309, West
107	CHG&E, BAYEAUX STREE	N PERRY STREET	NY HSWDS	Lower	1836, 0.348, WNW
108	POUGHKEEPSIE MGP	NORTH PERRY STREET	EDR MGP	Lower	2108, 0.399, WNW
109	CH - BAYEAUX STREET	MAIN STREET AND NORT	NY RGA HWS	Lower	2210, 0.419, West
AD110	POUGHKEEPSIE CITY OF	28 ORCHARD PL	SEMS-ARCHIVE, RCRA NonGen / NLR, NY MANIFEST	Higher	2589, 0.490, North
AD111	QUAL KROM POUGHKEEPS	28 ORCHARD PLACE	NY SHWS, NY ERP, NY Spills	Higher	2589, 0.490, North
112	POUGHKEEPSIE GAS WOR	LAUREL STREET	EDR MGP	Lower	3063, 0.580, WSW
113	JAMES BURN INTL DIV	205 COTTAGE ST	SEMS-ARCHIVE, CORRACTS, RCRA-CESQG, NY MANIFES	T Higher	3740, 0.708, East
114	BERNCOLORS POUGHKEEP	75 NORTH WATER STREE	NY HSWDS	Lower	4048, 0.767, WNW
115	POUGHKEEPSIE GAS WOR	NORTH WATER STREET	EDR MGP	Lower	4320, 0.818, NW
AE116	A. C. DUTTON LUMBER	1 HOFFMAN STREET	NY SHWS, NY CBS AST	Lower	4383, 0.830, NW

Target Property Address: 302, 304 AND 306 MILL STREET POUGHKEEPSIE, NY 12601

	MAP				RELATIVE	DIST (ft. & mi.)
	ID	SITE NAME	ADDRESS	DATABASE ACRONYMS	ELEVATION	DIRECTION
1	AE117	A.C. DUTTON LUMBER C	1 HOFFMAN STREET	NY RGA HWS	Lower	4383, 0.830, NW
	AE118	A. C. DUTTON LUMBER		NY DEL SHWS	Lower	4389, 0.831, NW

TARGET PROPERTY SEARCH RESULTS

The target property was identified in the following records. For more information on this property see page 8 of the attached EDR Radius Map report:

 Site
 Database(s)
 EPA ID

 KUMAR / EFFRON PROPE
 NY Spills
 N/A

 304 MILL STREET
 Date Closed: 2006-12-14

 POUGHKEEPSIE, NY
 Date Closed: 2007-04-19

 Spill Number: 0610444
 Spill Number: 0610390

 Site ID: 374887
 Site ID: 374819

SURROUNDING SITES: SEARCH RESULTS

Surrounding sites were identified in the following databases.

Elevations have been determined from the USGS Digital Elevation Model and should be evaluated on a relative (not an absolute) basis. Relative elevation information between sites of close proximity should be field verified. Sites with an elevation equal to or higher than the target property have been differentiated below from sites with an elevation lower than the target property.

Page numbers and map identification numbers refer to the EDR Radius Map report where detailed data on individual sites can be reviewed.

Sites listed in **bold italics** are in multiple databases.

Unmappable (orphan) sites are not considered in the foregoing analysis.

STANDARD ENVIRONMENTAL RECORDS

Federal NPL site list

NPL: A review of the NPL list, as provided by EDR, and dated 12/11/2017 has revealed that there is 1 NPL site within approximately 1 mile of the target property.

Equal/Higher Elevation	Address	Direction / Distance	Map ID	Page
HUDSON RIVER PCBS	NO STREET APPLICABLE	W 1/2 - 1 (0.759 mi.)	0	8

Federal CERCLIS NFRAP site list

SEMS-ARCHIVE: A review of the SEMS-ARCHIVE list, as provided by EDR, and dated 01/09/2018 has revealed that there are 2 SEMS-ARCHIVE sites within approximately 0.5 miles of the target property.

Equal/Higher Elevation	Address	Direction / Distance	Map ID	Page
POUGHKEEPSIE CITY OF	28 ORCHARD PL	N 1/4 - 1/2 (0.490 mi.)	AD110	35

Lower Elevation	Address	Direction / Distance	Map ID	Page
MILL STREET SITE	368 MILL STREET	ESE 1/8 - 1/4 (0.209 mi.)	U84	29

Federal RCRA CORRACTS facilities list

CORRACTS: A review of the CORRACTS list, as provided by EDR, and dated 12/11/2017 has revealed that there is 1 CORRACTS site within approximately 1 mile of the target property.

Equal/Higher Elevation	Address	Direction / Distance	Map ID	Page
JAMES BURN INTL DIV	205 COTTAGE ST	E 1/2 - 1 (0.708 mi.)	113	36

Federal RCRA generators list

RCRA-LQG: A review of the RCRA-LQG list, as provided by EDR, and dated 12/11/2017 has revealed that there is 1 RCRA-LQG site within approximately 0.125 miles of the target property.

Equal/Higher Elevation	Address	Direction / Distance	Map ID	Page
H R H NEIGHBORHOOD H	55 GARDEN ST	N 0 - 1/8 (0.074 mi.)	E11	11

State- and tribal - equivalent CERCLIS

NY SHWS: A review of the NY SHWS list, as provided by EDR, and dated 02/12/2018 has revealed that there are 4 NY SHWS sites within approximately 1 mile of the target property.

Equal/Higher Elevation	Address	Direction / Distance	Map ID	Page
HRH LEAD ABATEMENT S Site Code: 502049	55 GARDEN STREET	N 0 - 1/8 (0.074 mi.)	E10	10
21 ACADEMY STREET Site Code: 535046	21 ACADEMY STREET	S 1/8 - 1/4 (0.138 mi.)	L35	16
QUAL KROM POUGHKEEPS Site Code: 335223	28 ORCHARD PLACE	N 1/4 - 1/2 (0.490 mi.)	AD111	35
Lower Elevation	Address	Direction / Distance	Map ID	Page
A. C. DUTTON LUMBER Site Code: 55989	1 HOFFMAN STREET	NW 1/2 - 1 (0.830 mi.)	AE116	37

State and tribal landfill and/or solid waste disposal site lists

NY SWF/LF: A review of the NY SWF/LF list, as provided by EDR, and dated 12/08/2017 has revealed that there is 1 NY SWF/LF site within approximately 0.5 miles of the target property.

Lower Elevation	Address	Direction / Distance	Map ID	Page
G. F. REFUSE T.S.	240 MAIN STREET	W 1/8 - 1/4 (0.132 mi.)	J29	15

State and tribal leaking storage tank lists

NY LTANKS: A review of the NY LTANKS list, as provided by EDR, and dated 02/12/2018 has revealed that there are 17 NY LTANKS sites within approximately 0.25 miles of the target property.

Equal/Higher Elevation	Address	Direction / Distance	Map ID	Page
HSBC BANK Date Closed: 1988-03-28 Date Closed: 2006-12-13 Site ID: 158178 Site ID: 373309 Program Number: 8706571 Program Number: 0609170	347 MAIN STREET	S 0 - 1/8 (0.086 mi.)	F13	11
BASEMENT Date Closed: 1995-01-09 Site ID: 203064 Program Number: 9412680	354 MAIN STREET	SSE 0 - 1/8 (0.107 mi.)	F22	13
ST MARYS II Date Closed: 1988-02-25 Site ID: 262570 Program Number: 8703638	26 S HAMILTON ST	SSE 1/8 - 1/4 (0.247 mi.)	AC105	34
Lower Elevation	Address	Direction / Distance	Map ID	Page
FIRST CONGREGATIONAL Date Closed: 2004-04-20 Site ID: 64266 Program Number: 0400242	269 MILL ST	NNW 0 - 1/8 (0.098 mi.)	H20	13
DUTCHESS WHOLESALERS Date Closed: 2003-02-27 Site ID: 198357 Program Number: 0205837	341 MILL ST	ESE 1/8 - 1/4 (0.140 mi.)	N39	17
ACADIA HUDSON LLC Date Closed: 1989-09-25 Site ID: 264064 Program Number: 8902715	21 MARKET STREET	WSW 1/8 - 1/4 (0.144 mi.)	O42	18
CATHERINE ST COMM CT Date Closed: 2013-12-09 Site ID: 463172 Program Number: 1200540	69 CATHERINE ST	NE 1/8 - 1/4 (0.146 mi.)	K45	19
D.C.DEPT.OF SOC.SER.	16 MARKET ST	WSW 1/8 - 1/4 (0.156 mi.)	J54	21

Date Closed: 1999-04-14 Site ID: 85829 Program Number: 9900170				
CITY OF POK.PARKING Date Closed: 2006-11-07 Site ID: 371967 Program Number: 0608092	61 CIVIC CENTER PLAZ	NW 1/8 - 1/4 (0.162 mi.)	Q58	22
M B M COMP./TRI.CO.P Date Closed: 2013-07-26 Site ID: 484647 Program Number: 1304134	39 MARKET ST	WSW 1/8 - 1/4 (0.165 mi.)	O64	23
COURTHOUSE ANNEX Date Closed: 2001-05-01 Site ID: 291978 Program Number: 0011737	235 MAIN ST	W 1/8 - 1/4 (0.173 mi.)	S67	24
DUTCHESS CTY. OFFICE Date Closed: 1991-02-15 Site ID: 143426 Program Number: 9011974	22 MARKET STREET	WSW 1/8 - 1/4 (0.176 mi.)	O68	24
GETTY #00179 Date Closed: 1995-05-25 Site ID: 320268 Program Number: 9500922	355 MILL STREET	ESE 1/8 - 1/4 (0.191 mi.)	U76	26
NYSDMNA - NEW YORK S Date Closed: 1989-11-29 Site ID: 293364 Program Number: 8803141	61 MARKET ST	SW 1/8 - 1/4 (0.219 mi.)	T89	30
OUR LADY OF LORDS Date Closed: 1987-11-20 Site ID: 290460 Program Number: 8704001	29 NORTH HAMILTON ST	E 1/8 - 1/4 (0.227 mi.)	92	31
MOBIL Date Closed: 1993-04-12 Site ID: 117252 Program Number: 9213330	55 WASHINGTON STREET	NNW 1/8 - 1/4 (0.228 mi.)	Z 94	31
J & L RADIATOR Date Closed: 2006-06-01 Site ID: 361590 Program Number: 0514780	380 MILL ST	ESE 1/8 - 1/4 (0.235 mi.)	AB100	33

State and tribal registered storage tank lists

NY UST: A review of the NY UST list, as provided by EDR, has revealed that there are 6 NY UST sites within approximately 0.125 miles of the target property.

Equal/Higher Elevation	Address	Direction / Distance	Map ID	Page
RIDLEY-LOWELL INSTIT	289-291 MAIN MALL	WSW 0 - 1/8 (0.054 mi.)	C6	10
Database: UST, Date of Governme	ent Version: 03/26/2018			
THE BANK OF NEW YORK	285 MAIN MALL	WSW 0 - 1/8 (0.062 mi.)	D8	10
Database: UST Date of Government	ent Version: 03/26/2018			

Equal/Higher Elevation	Address	Direction / Distance	Map ID	Page
HSBC Database: UST, Date of Governme	347 MAIN MALL nt Version: 03/26/2018	S 0 - 1/8 (0.086 mi.)	F14	11
Lower Elevation	Address	Direction / Distance	Map ID	Page
CITY OF POUGHKEEPSIE Database: UST, Date of Governme	41 CIVIC CENTER PLAZ nt Version: 03/26/2018	W 0 - 1/8 (0.071 mi.)	D9	10
ELECTRA SUPPLY COMPA Database: UST, Date of Governme	331-337 MILL STREET nt Version: 03/26/2018	E 0 - 1/8 (0.094 mi.)	G15	12
FIRST BAPTIST CHURCH Database: UST, Date of Governme	260 MILL STREET nt Version: 03/26/2018	WNW 0 - 1/8 (0.117 mi.)	124	14

NY AST: A review of the NY AST list, as provided by EDR, has revealed that there are 3 NY AST sites within approximately 0.125 miles of the target property.

Equal/Higher Elevation	Address	Direction / Distance	Map ID	Page
LUCKEY PLATT EQUITIE Database: AST, Date of Governme Facility Id: 3-601898	332 MAIN STREET nt Version: 03/26/2018	S 0 - 1/8 (0.096 mi.)	F19	12
Lower Elevation	Address	Direction / Distance	Map ID	Page
ELECTRA SUPPLY COMPA Database: AST, Date of Governme Facility Id: 3-601649	331-337 MILL STREET nt Version: 03/26/2018	E 0 - 1/8 (0.094 mi.)	G17	12
FIRST BAPTIST CHURCH Database: AST, Date of Governme Facility Id: 3-600171	260 MILL STREET nt Version: 03/26/2018	WNW 0 - 1/8 (0.117 mi.)	123	13

State and tribal Brownfields sites

NY BROWNFIELDS: A review of the NY BROWNFIELDS list, as provided by EDR, and dated 02/12/2018 has revealed that there is 1 NY BROWNFIELDS site within approximately 0.5 miles of the target property.

Lower Elevation	Address	Direction / Distance	Map ID	Page
QUEEN CITY LOFTS	178-182 MAIN STREET	W 1/4 - 1/2 (0.309 mi.)	106	34
Site Code: 512561				

NY ERP: A review of the NY ERP list, as provided by EDR, and dated 02/12/2018 has revealed that there are 3 NY ERP sites within approximately 0.5 miles of the target property.

Equal/Higher Elevation	Address	Direction / Distance	Map ID	Page
LUCKEY PLATT BUILDIN Site Code: 57376	332 - 346 MAIN STREE	S 0 - 1/8 (0.096 mi.)	F18	12
"400 BLOCK" RESTORAT Site Code: 57911	413-441 MAIN ST	SE 1/8 - 1/4 (0.207 mi.)	X82	28
QUAL KROM POUGHKEEPS Site Code: 58075	28 ORCHARD PLACE	N 1/4 - 1/2 (0.490 mi.)	AD111	35

ADDITIONAL ENVIRONMENTAL RECORDS

Local Lists of Hazardous waste / Contaminated Sites

NY DEL SHWS: A review of the NY DEL SHWS list, as provided by EDR, and dated 02/12/2018 has revealed that there is 1 NY DEL SHWS site within approximately 1 mile of the target property.

Lower Elevation	Address	Direction / Distance	Map ID	Page
A. C. DUTTON LUMBER		NW 1/2 - 1 (0.831 mi.)	AE118	37
Site Code Id: 314081				

Records of Emergency Release Reports

NY Spills: A review of the NY Spills list, as provided by EDR, and dated 02/12/2018 has revealed that there are 64 NY Spills sites within approximately 0.25 miles of the target property.

Equal/Higher Elevation	Address	Direction / Distance	Map ID	Page
STEINBERG : ELEVATOR Date Closed: 2003-01-30 Spill Number: 0209330 Site ID: 170940	27 GARDEN STREET	W 0 - 1/8 (0.020 mi.)	A2	9
RESIDENCE Date Closed: 1995-04-04 Spill Number: 9416891 Site ID: 148417	295 MILL STREET	NNW 0 - 1/8 (0.027 mi.)	A3	9
CHG&E FIRE Date Closed: 2007-05-18 Spill Number: 0701723 Site ID: 381301	ACADEMY & MAIN STREE	S 0 - 1/8 (0.083 mi.)	F12	11
RESIDENCE Date Closed: 1998-02-04 Spill Number: 9711051	69 GARDEN STREET	N 0 - 1/8 (0.105 mi.)	E21	13

Site ID: 158784				
COMMERCIAL Date Closed: 2017-07-04 Spill Number: 1703266 Site ID: 554435	360 MAIN ST	SSE 0 - 1/8 (0.118 mi.)	F25	14
POUGHKEEPSIE JOURNAL Date Closed: 1992-04-29 Spill Number: 9201160 Site ID: 219768	MANSION STREET	NNW 1/8 - 1/4 (0.129 mi.)	H28	14
CORDARO RESIDENCE Date Closed: 1995-03-14 Spill Number: 9311869 Site ID: 314200	63 CANNON STREET	S 1/8 - 1/4 (0.133 mi.)	L31	15
WOOLWORTH Date Closed: 1993-06-28 Spill Number: 9214388 Site ID: 83126	374 MAIN STREET	SSE 1/8 - 1/4 (0.136 mi.)	32	15
POUGHKEEPSIE JOURNAL Date Closed: 1996-01-16 Spill Number: 9512935 Site ID: 175749	85 CIVIC CENTER PLZ	NNW 1/8 - 1/4 (0.137 mi.)	33	15
BARDAVON THEATER Date Closed: 2005-10-06 Spill Number: 0504518 Site ID: 349376	35 MARKET ST	WSW 1/8 - 1/4 (0.146 mi.)	O44	18
COMMUNITY ACTION DUT Spill Number: 1510513 Site ID: 521199	77 CANNON STREET	S 1/8 - 1/4 (0.148 mi.)	L47	19
SLANZI : RENTAL Date Closed: 2009-04-01 Spill Number: 0402228 Site ID: 176622	81 CANNON ST	S 1/8 - 1/4 (0.153 mi.)	L52	20
FAITH APOSTOLIC MINI Date Closed: 2016-04-08 Spill Number: 1507577 Site ID: 515071	109 CANNON ST	SSE 1/8 - 1/4 (0.199 mi.)	V79	28
"400 BLOCK" RESTORAT Date Closed: 2008-04-01 Spill Number: 9801481 Site ID: 109278	413-441 MAIN ST	SE 1/8 - 1/4 (0.207 mi.)	X82	28
NY TEL Date Closed: 1987-09-23 Spill Number: 8702067 Site ID: 243140	412 MAIN ST	SE 1/8 - 1/4 (0.217 mi.)	X87	30
CHG&E: TRANSFORMER O Date Closed: 2013-01-25 Spill Number: 1214949 Site ID: 478223	HAMILTON AVE AND CAN	SSE 1/8 - 1/4 (0.219 mi.)	V88	30
CHG&E : MANHOLE #110 Date Closed: 2008-03-17	SOUTH HAMILITON& CAN	SSE 1/8 - 1/4 (0.219 mi.)	V90	30

Spill Number: 0713300 Site ID: 395028				
MACABE & MACK OFFICE Date Closed: 2011-06-17 Spill Number: 1011631 Site ID: 445516	63 WASHINGTON	NNW 1/8 - 1/4 (0.247 mi.)	Z103	34
GALGANO: RENTAL Date Closed: 2014-11-07 Spill Number: 1206831 Site ID: 469849	33 SOUTH HAMILTON ST	SSE 1/8 - 1/4 (0.247 mi.)	AC104	34
Lower Elevation	Address	Direction / Distance	Map ID	Page
WCZX RADIO Date Closed: 1990-12-03 Spill Number: 9009532 Site ID: 133566	319 MILL STREET	ENE 0 - 1/8 (0.039 mi.)	B4	9
FALLKILL CREEK Date Closed: 1998-09-04 Spill Number: 9806902 Site ID: 156382	57 CATHRINE ST	NE 0 - 1/8 (0.056 mi.)	В7	10
ELECTRA SUPPLY CO. Date Closed: 2009-06-04 Spill Number: 0407139 Site ID: 255609	331 MILL STREET	E 0 - 1/8 (0.094 mi.)	G16	12
FIRST CONGREGATIONAL Date Closed: 2012-03-30 Spill Number: 1112465 Site ID: 460405	269 MILL ST	NNW 0 - 1/8 (0.098 mi.)	H20	13
ROADWAY Date Closed: 2007-03-15 Spill Number: 0613485 Site ID: 378522	IN FRONT 1 CIVIC CEN	W 0 - 1/8 (0.123 mi.)	J26	14
STORM DRAIN:FALLKILL Date Closed: 1999-12-08 Spill Number: 9935030 Site ID: 123350	116 MANSION STREET	NNE 1/8 - 1/4 (0.140 mi.)	M37	17
VACANT HOUSE Date Closed: 1998-02-27 Spill Number: 9713275 Site ID: 122250	102 MANSION ST	N 1/8 - 1/4 (0.140 mi.)	M38	17
SUPER SUDS Date Closed: 1991-09-11 Date Closed: 1992-03-01 Spill Number: 9105882 Spill Number: 9112181 Site ID: 188257 Site ID: 143346	49 CIVIC CENTER PLAZ	NW 1/8 - 1/4 (0.142 mi.)	H40	17
#2 FUEL OIL / WEED K Date Closed: 2002-07-03 Spill Number: 0203386	42 CANNON STREET	SSW 1/8 - 1/4 (0.145 mi.)	P43	18

Site ID: 150331				
CATHERINE ST COMM CT Date Closed: 2012-08-24 Spill Number: 1205267 Site ID: 468193	69 CATHERINE ST	NE 1/8 - 1/4 (0.146 mi.)	K45	19
CURTIOUS CAR WASH Date Closed: 2009-03-17 Spill Number: 9901509 Site ID: 281423	AND CONKLIN STS	NNE 1/8 - 1/4 (0.148 mi.)	M48	19
MANSION ST BRIDGE Date Closed: 1988-12-15 Spill Number: 8807572 Site ID: 167895	MANSION STREET	NNE 1/8 - 1/4 (0.148 mi.)	M49	20
C/POK. PARKING LOT; Spill Number: 0612299 Site ID: 377119	58 CANNON ST	SSW 1/8 - 1/4 (0.153 mi.)	L51	20
FALL KILL CREEK Date Closed: 2017-08-11 Spill Number: 1704522 Site ID: 556768	CONKLIN ST & MANSION	NNE 1/8 - 1/4 (0.154 mi.)	M53	20
CAR CARRIER Date Closed: 2006-12-08 Spill Number: 0610219 Site ID: 374611	MILL STREET/HAMILTON	ESE 1/8 - 1/4 (0.158 mi.)	N55	21
ADAMS/CHURCH Date Closed: 2004-11-19 Spill Number: 0409398 Site ID: 334124	73 CATHARINE ST	NE 1/8 - 1/4 (0.160 mi.)	K56	21
#2 FUEL OIL / WEED K Date Closed: 2002-07-01 Spill Number: 0203423 Site ID: 326542	46 CANNON ST	SSW 1/8 - 1/4 (0.161 mi.)	P57	21
MARIST COLLEGE Date Closed: 1993-09-30 Spill Number: 9307782 Site ID: 159215	ROUTE 9	WSW 1/8 - 1/4 (0.163 mi.)	O59	22
IBM Date Closed: 1995-08-02 Spill Number: 9505209 Site ID: 159216	ROUTE 9	WSW 1/8 - 1/4 (0.163 mi.)	O60	22
CENTRAL HUDSON Date Closed: 1993-02-09 Spill Number: 9212632 Site ID: 244347	SOUTH AVE	WSW 1/8 - 1/4 (0.163 mi.)	O61	22
HUDSON RIVER Date Closed: 2005-10-30 Date Closed: 1999-08-08 Date Closed: 1996-04-03 Date Closed: 1990-02-06 Date Closed: 1989-09-25 *Additional key fields are available	BET. IBM & MIDHUDSON e in the Map Findings section	WSW 1/8 - 1/4 (0.163 mi.)	O62	23

Spill Number: 0509126 Spill Number: 9905552 Spill Number: 9513758 Spill Number: 8909444 Spill Number: 8906205 *Additional key fields are available in the M Site ID: 354848 Site ID: 82678 Site ID: 201317 Site ID: 210027 Site ID: 208287 *Additional key fields are available in the M				
WARAYAS PARK Date Closed: 1993-09-13 Spill Number: 9307088 Site ID: 238796	MAIN ST	WSW 1/8 - 1/4 (0.163 mi.)	O63	23
CHG&E: POLE # 18696 Date Closed: 2009-10-01 Spill Number: 0907408 Site ID: 419927	ACTUAL SITE LOC. MAN	NE 1/8 - 1/4 (0.166 mi.)	R65	24
FALLKILL CREEK Date Closed: 1998-09-03 Spill Number: 9806846 Site ID: 135028	N HAMILTON ST & RT 4	E 1/8 - 1/4 (0.172 mi.)	66	24
COURTHOUSE ANNEX Date Closed: 1996-07-29 Spill Number: 9604976 Site ID: 291979	235 MAIN ST	W 1/8 - 1/4 (0.173 mi.)	S67	24
DUTCHESS CTY. OFFICE Date Closed: 2004-04-09 Date Closed: 1995-10-12 Spill Number: 0312989 Spill Number: 9506821 Site ID: 209488 Site ID: 140662	22 MARKET STREET	WSW 1/8 - 1/4 (0.176 mi.)	O68	24
D'SOUZA RES.: 1K UST Date Closed: 2015-04-06 Spill Number: 1411438 Site ID: 505212	144 MANSION ST	NE 1/8 - 1/4 (0.179 mi.)	R69	25
PRIVATE RESIDENCE Date Closed: 1992-12-16 Spill Number: 9210387 Site ID: 184739	140 MANSION STREET	NE 1/8 - 1/4 (0.180 mi.)	R70	25
228 MAIN STREET Date Closed: 1995-12-18 Spill Number: 9510725 Site ID: 321260	228 MAIN STREET	W 1/8 - 1/4 (0.182 mi.)	S71	25
SOIL Date Closed: 2015-12-18 Date Closed: 2016-10-24 Spill Number: 1509499 Spill Number: 1601737	228 MAIN ST	W 1/8 - 1/4 (0.182 mi.)	S72	25

Site ID: 520123 Site ID: 527115				
IN THE SOIL Date Closed: 2016-08-24 Spill Number: 1604797 Site ID: 531318	45 MARKET STREET	SW 1/8 - 1/4 (0.184 mi.)	T73	26
GETTY #00179 Date Closed: 2007-06-25 Date Closed: 2006-04-20 Date Closed: 2006-05-17 Date Closed: 2006-05-15 Date Closed: 2006-04-12 *Additional key fields are available in the N Spill Number: 0514592 Spill Number: 0600777 Spill Number: 0601764 Spill Number: 0601703 Spill Number: 0600468	355 MILL STREET Map Findings section	ESE 1/8 - 1/4 (0.191 mi.)	U76	26
*Additional key fields are available in the M Site ID: 361356 Site ID: 362857 Site ID: 364072 Site ID: 363995 Site ID: 362462 *Additional key fields are available in the M				
AA TRUCKING CORP.: H Date Closed: 2009-09-28 Spill Number: 0907228 Site ID: 419719	51 MARKET ST	SW 1/8 - 1/4 (0.197 mi.)	T78	27
PAYLESS / TUSCONA RE Date Closed: 2009-04-22 Spill Number: 0900832 Site ID: 412789	37-39 ACADEMY ST	S 1/8 - 1/4 (0.199 mi.)	W80	28
EQUIPMENT FAILURE Date Closed: 2006-12-08 Date Closed: 1989-09-29 Spill Number: 0610218 Spill Number: 8905385 Site ID: 374610 Site ID: 207159	364 MILL ST	ESE 1/8 - 1/4 (0.203 mi.)	U81	28
UNKVEH/POK Date Closed: 1999-02-16 Spill Number: 9813903 Site ID: 139623	MAIN ST & COLUMBUS A	W 1/8 - 1/4 (0.208 mi.)	S83	29
INTERSECTION Date Closed: 2015-11-28 Spill Number: 1508843 Site ID: 517424	CHURCH @ ACADEMY STS	S 1/8 - 1/4 (0.210 mi.)	W85	29
BARRY SCOTT INSURANC Date Closed: 2008-11-13 Spill Number: 0809138 Site ID: 406577	220 MAIN ST	W 1/8 - 1/4 (0.221 mi.)	Y91	31
OUR LADY OF LORDS	29 NORTH HAMILTON ST	E 1/8 - 1/4 (0.227 mi.)	92	31

Date Closed: 2004-07-18 Date Closed: 2009-11-19 Spill Number: 0404154 Spill Number: 0700700 Site ID: 312002 Site ID: 380085				
60 MARKET ST OFFICE Date Closed: 1999-04-29 Spill Number: 9900935 Site ID: 230831	60 MARKET ST	SW 1/8 - 1/4 (0.227 mi.)	T93	31
MOBIL Date Closed: 2016-02-23 Date Closed: 1994-01-12 Date Closed: 2000-08-16 Date Closed: 2010-05-17 Date Closed: 1992-01-28 *Additional key fields are available in the I Spill Number: 1011677 Spill Number: 9311911 Spill Number: 0004502	55 WASHINGTON STREET Map Findings section	NNW 1/8 - 1/4 (0.228 mi.)	Z94	31
Spill Number: 0911501 Spill Number: 9111135 *Additional key fields are available in the I Site ID: 445563 Site ID: 62387 Site ID: 72538 Site ID: 424311 Site ID: 117251 *Additional key fields are available in the I				
FALLKILL: SEPTIC Date Closed: 1999-11-24 Spill Number: 9910212 Site ID: 74965	HAMILTON ST/MANSION	ENE 1/8 - 1/4 (0.230 mi.)	96	32
BROFMAN RESIDENCE Date Closed: 1992-01-22 Spill Number: 9110761 Site ID: 311108	214 MAIN STREET	W 1/8 - 1/4 (0.230 mi.)	Y97	32
ROADWAY Date Closed: 2016-10-01 Spill Number: 1606519 Site ID: 533143	MARKET ST AND CHURCH	SW 1/8 - 1/4 (0.238 mi.)	AA101	33
D.C.MENTAL HEALTH CE Date Closed: 1990-09-30 Spill Number: 9003281 Site ID: 203486	WASHINGTON STREET	WSW 1/8 - 1/4 (0.240 mi.)	102	33

Other Ascertainable Records

ROD: A review of the ROD list, as provided by EDR, and dated 12/11/2017 has revealed that there is 1

ROD site within approximately 1 mile of the target property.

Equal/Higher Elevation	Address	Direction / Distance	Map ID	Page
HUDSON RIVER PCBS	NO STREET APPLICABLE	W 1/2 - 1 (0.759 mi.)	0	8

CONSENT: A review of the CONSENT list, as provided by EDR, and dated 12/31/2017 has revealed that there is 1 CONSENT site within approximately 1 mile of the target property.

Equal/Higher Elevation	Address	Direction / Distance	Map ID	Page
HUDSON RIVER PCBS	NO STREET APPLICABLE	W 1/2 - 1 (0.759 mi.)	0	8

NY DRYCLEANERS: A review of the NY DRYCLEANERS list, as provided by EDR, and dated 11/22/2017 has revealed that there are 2 NY DRYCLEANERS sites within approximately 0.25 miles of the target property.

Equal/Higher Elevation	Address	Direction / Distance	Map ID	Page
CITY CLEANERS OF POU Facility Id: 3-1313-00104	21 ACADEMY ST.	S 1/8 - 1/4 (0.138 mi.)	L36	16
Lower Elevation	Address	Direction / Distance	Map ID	Page

NY HSWDS: A review of the NY HSWDS list, as provided by EDR, and dated 01/01/2003 has revealed that there are 2 NY HSWDS sites within approximately 1 mile of the target property.

Lower Elevation	Address	Direction / Distance	Map ID	Page
CHG&E, BAYEAUX STREE Facility Id: HS3009	N PERRY STREET	WNW 1/4 - 1/2 (0.348 mi.)	107	34
BERNCOLORS POUGHKEEP	75 NORTH WATER STREE	WNW 1/2 - 1 (0.767 mi.)	114	36

NY MANIFEST: A review of the NY MANIFEST list, as provided by EDR, and dated 12/31/2017 has revealed that there are 2 NY MANIFEST sites within approximately 0.125 miles of the target property.

Equal/Higher Elevation	Address	Direction / Distance	Map ID	Page
SONO TEK INC EPA ID: NYD020650602	313 MAIN MALL	SSW 0 - 1/8 (0.047 mi.)	C5	9
H R H NEIGHBORHOOD H EPA ld: NYR000185793	55 GARDEN ST	N 0 - 1/8 (0.074 mi.)	E11	11

NJ MANIFEST: A review of the NJ MANIFEST list, as provided by EDR, and dated 12/31/2016 has revealed that there is 1 NJ MANIFEST site within approximately 0.125 miles of the target property.

Equal/Higher Elevation	Address	Direction / Distance	Map ID	Page
H R H NEIGHBORHOOD H	55 GARDEN ST	N 0 - 1/8 (0.074 mi.)	E11	11
EPA Id: NYR000185793				

EDR HIGH RISK HISTORICAL RECORDS

EDR Exclusive Records

EDR MGP: A review of the EDR MGP list, as provided by EDR, has revealed that there are 3 EDR MGP sites within approximately 1 mile of the target property.

Lower Elevation	Address	Direction / Distance	Map ID	Page	
POUGHKEEPSIE MGP	NORTH PERRY STREET	WNW 1/4 - 1/2 (0.399 mi.)	108	35	
POUGHKEEPSIE GAS WOR	LAUREL STREET	WSW 1/2 - 1 (0.580 mi.)	112	36	
POUGHKEEPSIE GAS WOR	NORTH WATER STREET	NW 1/2 - 1 (0.818 mi.)	115	36	

EDR Hist Auto: A review of the EDR Hist Auto list, as provided by EDR, has revealed that there are 7 EDR Hist Auto sites within approximately 0.25 miles of the target property.

Lower Elevation	Address	Direction / Distance	Map ID	Page	
MICHAELS GARAGE	57 CATHERINE ST	ENE 1/8 - 1/4 (0.125 mi.)	K27	14	
S & J SERVICE STATIO	349 MILL ST	ESE 1/8 - 1/4 (0.150 mi.)	N50	20	
ZAFFAR SERVICE STATI	355 MILL ST	ESE 1/8 - 1/4 (0.191 mi.)	U75	26	
VAN LEUVENS SUPER SE	44 ACADEMY ST	S 1/8 - 1/4 (0.216 mi.)	W86	29	
A & M SERVICE CENTER	55 WASHINGTON ST	NNW 1/8 - 1/4 (0.228 mi.)	Z95	32	
CHURCH STREET AUTO C	178 CHURCH ST	SW 1/8 - 1/4 (0.230 mi.)	AA98	33	
S & B AUTO REPAIR	380 MILL ST	ESE 1/8 - 1/4 (0.235 mi.)	AB99	33	

EDR Hist Cleaner: A review of the EDR Hist Cleaner list, as provided by EDR, has revealed that there are 4 EDR Hist Cleaner sites within approximately 0.25 miles of the target property.

Equal/Higher Elevation	Address	Direction / Distance	Map ID	Page	
CITY CLEANERS & DYER 21 ACADEMY ST		S 1/8 - 1/4 (0.138 mi.)	L34	16	
LOUSSEDES LAUNDRY IN	15 S HAMILTON ST	SSE 1/8 - 1/4 (0.194 mi.)	V77	27	
Lower Elevation	Address	Direction / Distance	Map ID	Page	
Lower Elevation SUPER SUDS LAUNDROMA	Address 49 CIVIC CENTER PLZ	Direction / Distance NW 1/8 - 1/4 (0.142 mi.)	Map ID H41	Page 18	

EDR RECOVERED GOVERNMENT ARCHIVES

Exclusive Recovered Govt. Archives

NY RGA HWS: A review of the NY RGA HWS list, as provided by EDR, has revealed that there are 2 NY RGA HWS sites within approximately 1 mile of the target property.

Lower Elevation	Address	Direction / Distance	Map ID	Page	
CH - BAYEAUX STREET	MAIN STREET AND NORT	W 1/4 - 1/2 (0.419 mi.)	109	35	
A.C. DUTTON LUMBER C	1 HOFFMAN STREET	NW 1/2 - 1 (0.830 mi.)	AE117	37	

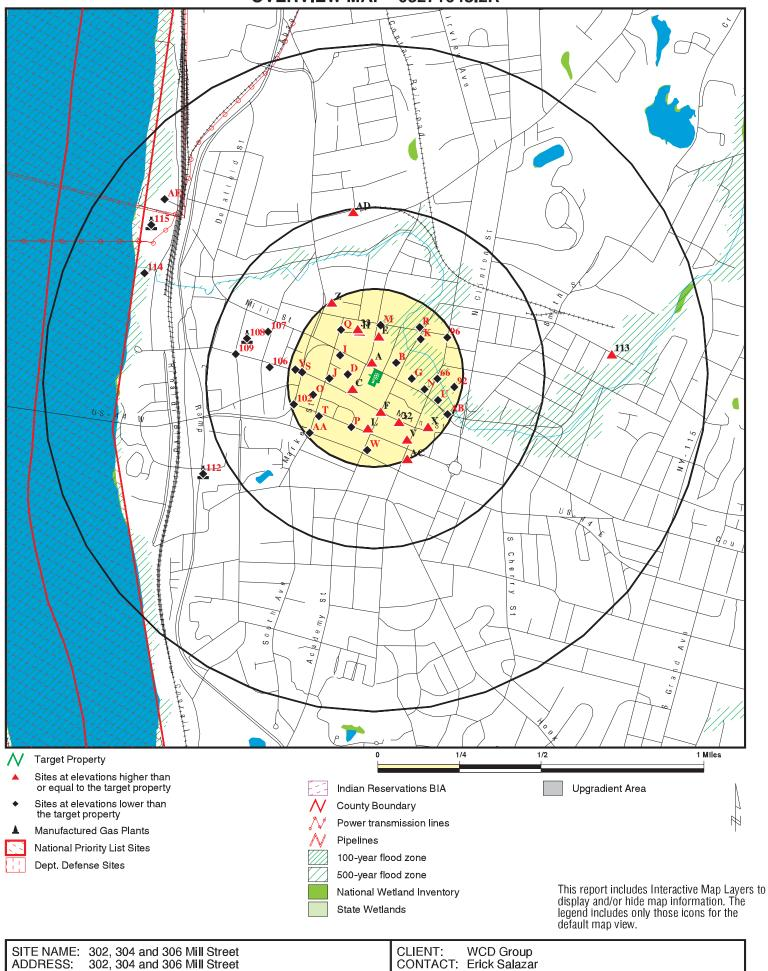
NY RGA LF: A review of the NY RGA LF list, as provided by EDR, has revealed that there is 1 NY RGA LF site within approximately 0.5 miles of the target property.

Lower Elevation	Address	Direction / Distance	Map ID	Page	
G. F. REFUSE T.S.	240 MAIN STREET	W 1/8 - 1/4 (0.132 mi.)	J30	15	
Facility ID: 14T04					

Count: 9 records. ORPHAN SUMMARY

City	EDR ID	Site Name	Site Address	Zip	Database(s)
POUGHKEEPSIE	S113916839	CH - POUGHKEEPSIE MGP LAUREL STREE	LAUREL STREET	12601	NY SHWS
POUGHKEEPSIE	S104323915	CH - LAUREL ST POUGHKEEPSIE MGP	LAUREL STREET	12601	NY VCP
POUGHKEEPSIE	1003863833	CHG&E - LAUREL STREET FORMER MGP S	LAUREL ST & RTE 9 N	12601	SEMS-ARCHIVE, RCRA-CESQG, NY MANIFEST
POUGHKEEPSIE	S108146281	CHG&E, POUGHKEEPSIE-LAUREL ST.	LAUREL STREET	12601	NY HSWDS
POUGHKEEPSIE	1015735632	TAU LABS	PAGE INDUSTRIAL PARK BLDG 904	12601	SEMS-ARCHIVE, RCRA NonGen / NL NY MANIFEST
POUGHKEEPSIE	S113916842	VASSAR COLLEGE	VASSAR COLLEGE	12601	NY SHWS
POUGHKEEPSIE	S105972469	BERNCOLORS DYE CO.	NORTH WATER STREET	12601	NY SHWS
POUGHKEEPSIE	S113916841	CH - POUGHKEEPSIE MGP-WATER STREET	NORTH WATER STREET	12601	NY SHWS
POUGHKEEPSIE	S108146280	CHG&E, POUGHKEEPSIE GAS WORKS	NORTH WATER STREET	12601	NY HSWDS

OVERVIEW MAP - 05271648.2R



Poughkeepsie NY 12601

41.704348 / 73.925869

LAT/LONG:

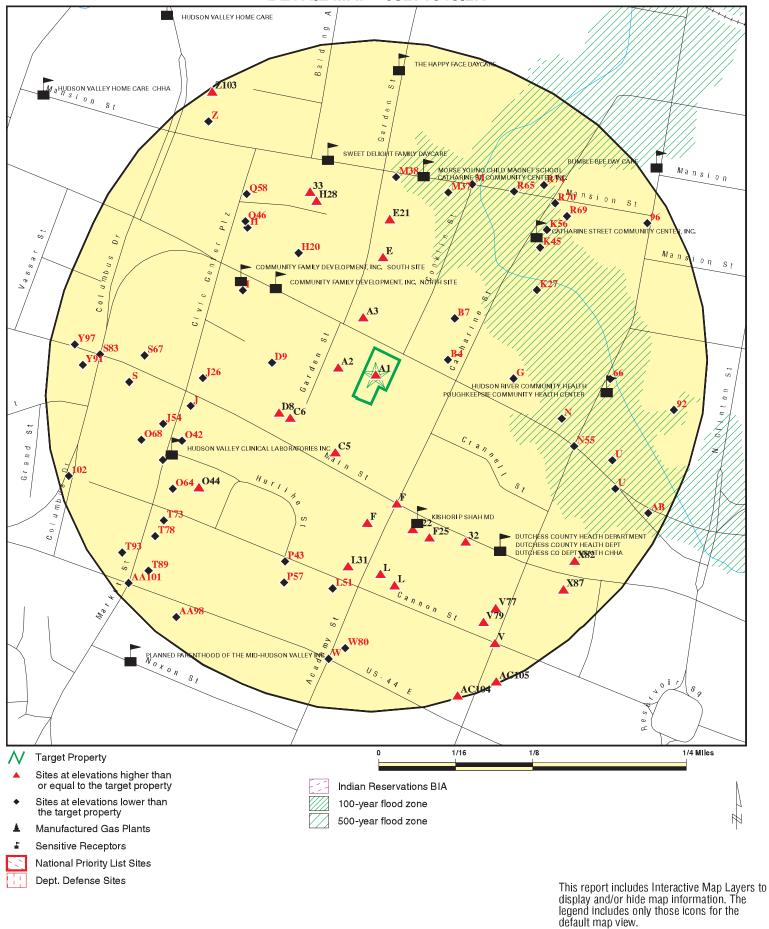
May 02, 2018 1:25 pm

Copyright © 2018 EDR, Inc. © 2015 TomTom Rel. 2015.

INQUIRY #: 05271648.2r

DATE:

DETAIL MAP - 05271648.2R



SITE NAME: 302, 304 and 306 Mill Street

ADDRESS: 302, 304 and 306 Mill Street

Poughkeepsie NY 12601

LAT/LONG: 41.704348 / 73.925869

CLIENT: WCD Group

CONTACT: Erick Salazar

INQUIRY #: 05271648.2r

DATE: May 02, 2018 1:26 pm

MAP FINDINGS SUMMARY

Database	Search Distance (Miles)	Target Property	< 1/8	1/8 - 1/4	1/4 - 1/2	1/2 - 1	> 1	Total Plotted
STANDARD ENVIRONMENT	TAL RECORDS							
Federal NPL site list								
NPL Proposed NPL NPL LIENS	1.000 TP TP		0 NR NR	0 NR NR	0 NR NR	1 NR NR	NR NR NR	1 0 0
Federal Delisted NPL sit	e list							
Delisted NPL	1.000		0	0	0	0	NR	0
Federal CERCLIS list								
FEDERAL FACILITY SEMS	1.000 0.500		0 0	0 0	0 0	0 NR	NR NR	0 0
Federal CERCLIS NFRA	P site list							
SEMS-ARCHIVE	0.500		0	1	1	NR	NR	2
Federal RCRA CORRAC	TS facilities li	st						
CORRACTS	1.000		0	0	0	1	NR	1
Federal RCRA non-COR	RACTS TSD fa	acilities list						
RCRA-TSDF	1.000		0	0	0	0	NR	0
Federal RCRA generator	s list							
RCRA-LQG RCRA-SQG RCRA-CESQG	0.125 0.125 0.125		1 0 0	NR NR NR	NR NR NR	NR NR NR	NR NR NR	1 0 0
Federal institutional con engineering controls reg								
LUCIS US ENG CONTROLS US INST CONTROL	0.500 0.500 0.500		0 0 0	0 0 0	0 0 0	NR NR NR	NR NR NR	0 0 0
Federal ERNS list								
ERNS	TP		NR	NR	NR	NR	NR	0
State- and tribal - equiva	lent CERCLIS	3						
NY SHWS	1.000		1	1	1	1	NR	4
State and tribal landfill a solid waste disposal site								
NY SWF/LF	0.500		0	1	0	NR	NR	1
State and tribal leaking s	storage tank li	ists						
INDIAN LUST NY LTANKS NY HIST LTANKS	0.500 0.250 0.500		0 3 0	0 14 0	0 NR 0	NR NR NR	NR NR NR	0 17 0
State and tribal registere	ed storage tan	k lists						
FEMA UST	0.250		0	0	NR	NR	NR	0

MAP FINDINGS SUMMARY

Database	Search Distance (Miles)	Target Property	< 1/8	1/8 - 1/4	1/4 - 1/2	1/2 - 1	> 1	Total Plotted
NY UST NY CBS UST NY MOSF UST NY CBS NY MOSF NY AST NY CBS AST NY MOSF AST INDIAN UST	0.125 0.125 0.500 0.125 0.500 0.125 0.125 0.500 0.250		6 0 0 0 0 3 0 0	NR NR 0 NR 0 NR NR 0	NR NR 0 NR 0 NR NR 0 NR	NR NR NR NR NR NR NR NR	NR NR NR NR NR NR NR NR	6 0 0 0 0 3 0 0
NY TANKS State and tribal institutio	0.125		0	NR	NR	NR	NR	0
control / engineering cor		s						
NY RES DECL NY ENG CONTROLS NY INST CONTROL	0.125 0.125 0.125		0 0 0	NR NR NR	NR NR NR	NR NR NR	NR NR NR	0 0 0
State and tribal voluntary	=	es						
NY VCP INDIAN VCP	0.500 0.500		0 0	0 0	0 0	NR NR	NR NR	0 0
State and tribal Brownfie	lds sites							
NY BROWNFIELDS NY ERP	0.500 0.500		0 1	0 1	1 1	NR NR	NR NR	1 3
ADDITIONAL ENVIRONMEN	TAL RECORDS	<u> </u>						
Local Brownfield lists								
US BROWNFIELDS	TP		NR	NR	NR	NR	NR	0
Local Lists of Landfill / S Waste Disposal Sites	Solid							
NY SWTIRE NY SWRCY INDIAN ODI ODI DEBRIS REGION 9 IHS OPEN DUMPS	TP TP 0.500 TP 0.500 0.500		NR NR 0 NR 0	NR NR 0 NR 0	NR NR 0 NR 0	NR NR NR NR NR	NR NR NR NR NR	0 0 0 0 0
Local Lists of Hazardous Contaminated Sites	waste /							
US HIST CDL NY DEL SHWS US CDL	TP 1.000 TP		NR 0 NR	NR 0 NR	NR 0 NR	NR 1 NR	NR NR NR	0 1 0
Local Lists of Registered	l Storage Tan	ks						
NY HIST UST NY HIST AST	0.125 0.125		0 0	NR NR	NR NR	NR NR	NR NR	0 0
Local Land Records								
NY LIENS	TP		NR	NR	NR	NR	NR	0

MAP FINDINGS SUMMARY

Database	Search Distance (Miles)	Target Property	< 1/8	1/8 - 1/4	1/4 - 1/2	1/2 - 1	<u>> 1</u>	Total Plotted
LIENS 2	TP		NR	NR	NR	NR	NR	0
Records of Emergency Release Reports								
HMIRS NY Spills NY Hist Spills NY SPILLS 90 NY SPILLS 80	TP 0.250 0.125 0.250 0.250	1	NR 10 0 0	NR 54 NR 0 0	NR NR NR NR NR	NR NR NR NR NR	NR NR NR NR NR	0 65 0 0
Other Ascertainable Rec	ords							
RCRA NonGen / NLR FUDS DOD SCRD DRYCLEANERS US FIN ASSUR EPA WATCH LIST 2020 COR ACTION TSCA TRIS SSTS ROD RMP RAATS PRP PADS ICIS FTTS MLTS COAL ASH DOE COAL ASH EPA PCB TRANSFORMER RADINFO HIST FTTS DOT OPS CONSENT INDIAN RESERV FUSRAP UMTRA LEAD SMELTERS US AIRS US MINES ABANDONED MINES FINDS UXO DOCKET HWC ECHO FUELS PROGRAM	TP 1.000 TP 0.500 TP TP 0.250 TP TP TP 1.000 TP		NO NO NRO RRRO RRRRRRRRRR O RRRRO O O O	N O N O N N O N N N O N N N O N N N N N	N O N O N N N N N N N O N N N N N N N N	NO NR	NR	0 0 0 0 0 0 0 0 0 0 0 0 0 0 0 0 0 0 0
NY AIRS NY COAL ASH NY DRYCLEANERS NY E DESIGNATION	TP 0.500 0.250 TP		NR 0 0 NR	NR 0 2 NR	NR 0 NR NR	NR NR NR NR	NR NR NR NR	0 0 2 0

MAP FINDINGS SUMMARY

Database	Search Distance (Miles)	Target Property	< 1/8	1/8 - 1/4	1/4 - 1/2	1/2 - 1	> 1	Total Plotted	
NY Financial Assurance	TP		NR	NR	NR	NR	NR	0	
NY HSWDS	1.000		0	0	1	1	NR	2	
NY MANIFEST	0.125		2	NR	NR	NR	NR	2 2	
NJ MANIFEST	0.125		1	NR	NR	NR	NR	1	
NY SPDES	0.125		0	NR	NR	NR	NR	0	
NY VAPOR REOPENED	1.000		0	0	0	0	NR	0	
NY UIC	TP		NR	NR	NR	NR	NR	0	
EDR HIGH RISK HISTORICA	EDR HIGH RISK HISTORICAL RECORDS								
EDR Exclusive Records									
EDR MGP	1.000		0	0	1	2	NR	3	
EDR Hist Auto	0.250		0	7	NR	NR	NR	7	
EDR Hist Cleaner	0.250		0	4	NR	NR	NR	4	
EDR RECOVERED GOVERNMENT ARCHIVES									
Exclusive Recovered Govt. Archives									
NY RGA HWS	1.000		0	0	1	1	NR	2	
NY RGA LF	0.500		0	1	0	NR	NR	1	
- Totals		1	28	86	7	10	0	132	

NOTES:

TP = Target Property

NR = Not Requested at this Search Distance

Sites may be listed in more than one database

MAP FINDINGS Map ID

Direction Distance

Elevation Site Database(s)

Α1 **KUMAR / EFFRON PROPERTIES**

Target 304 MILL STREET Property POUGHKEEPSIE, NY NY Spills S108296743 N/A

EDR ID Number

EPA ID Number

Click here for full text details

Actual: 179 ft.

NY Spills

Date Closed: 2006-12-14 Date Closed: 2007-04-19 Spill Number: 0610444 Spill Number: 0610390 Site ID: 374887 Site ID: 374819

> NPL 1000384273 SEMS NYD980763841

RCRA-SQG US ENG CONTROLS US INST CONTROL NY Spills

ROD PRP CONSENT

NPL **HUDSON RIVER PCBS** Region **NO STREET APPLICABLE** West **HUDSON RIVER, NY 12801** 1/2-1 4006 ft.

Click here for full text details

NPL

Cerclis ID:: 202229 EPA Id: NYD980763841

SEMS

Site ID: 0202229 EPA Id: NYD980763841

RCRA-SQG

EPA Id: NYD980763841

US ENG CONTROLS

EPA ID:: NYD980763841 EPA ID:: NYD980763841

US INST CONTROL

EPA ID:: NYD980763841

NY Spills

Date Closed: 2003-10-31 Spill Number: 0308107 Site ID: 237813

ROD

EPA ID:: NYD980763841

Direction Distance

Distance Elevation Site EDR ID Number

Database(s) EPA ID Number

A2 STEINBERG: ELEVATOR NY Spills S106009959
West 27 GARDEN STREET N/A

West 27 GARDEN STREET < 1/8 POUGHKEEPSIE, NY 0.020 mi.

107 ft.

Click here for full text details

Relative: Higher

NY Spills

Date Closed: 2003-01-30 Spill Number: 0209330 Site ID: 170940

A3 RESIDENCE NY Spills S102155415
NNW 295 MILL STREET N/A

NNW 295 MILL STREET < 1/8 POUGHKEEPSIE, NY

0.027 mi. 140 ft.

Click here for full text details

Relative: Higher

NY Spills

Date Closed: 1995-04-04 Spill Number: 9416891 Site ID: 148417

B4 WCZX RADIO NY Spills S102154163
ENE 319 MILL STREET N/A

ENE 319 MILL STREET < 1/8 POUGHKEEPSIE, NY

0.039 mi. 208 ft.

Click here for full text details

Relative: Lower

NY Spills

Date Closed: 1990-12-03 Spill Number: 9009532 Site ID: 133566

C5 SONO TEK INC RCRA NonGen / NLR 1000327070
SSW 313 MAIN MALL FINDS NYD020650602

< 1/8 0.047 mi. 248 ft. POUGHKEEPSIE, NY 12601

Relative: Higher Click here for full text details

RCRA NonGen / NLR EPA ld: NYD020650602

FINDS

Registry ID:: 110004351184

ECHO

Registry ID: 110004351184

NY MANIFEST

EPA ID: NYD020650602

ECHO

NY MANIFEST

Direction Distance

Distance Elevation Site EDR ID Number

Database(s) EPA ID Number

C6 RIDLEY-LOWELL INSTITUTE NY UST U000381850
WSW 289-291 MAIN MALL N/A

WSW 289-291 MAIN MALL < 1/8 POUGHKEEPSIE, NY 12601

0.054 mi. 285 ft.

Click here for full text details

Relative: Higher

B7 FALLKILL CREEK NY Spills S104647791
NE 57 CATHRINE ST N/A

< 1/8 0.056 mi. 297 ft.

Click here for full text details

POUGHKEEPSIE, NY

Relative: Lower Click here for full text details

ower

NY Spills

Date Closed: 1998-09-04 Spill Number: 9806902 Site ID: 156382

D8 THE BANK OF NEW YORK NY UST U001844418
WSW 285 MAIN MALL N/A

< 1/8 POUGHKEEPSIE, NY 12601

0.062 mi. 326 ft.

6 ft.

Click here for full text details

Relative: Higher

Higher

D9 CITY OF POUGHKEEPSIE NY UST U004067715
West 41 CIVIC CENTER PLAZA N/A

West 41 CIVIC CENTER PLAZA < 1/8 POUGHKEEPSIE, NY 12601

0.071 mi. 376 ft.

Click here for full text details

Relative: Lower

E10 HRH LEAD ABATEMENT SITE NY SHWS S112141403
North 55 GARDEN STREET N/A

< 1/8 0.074 mi. 391 ft.

Click here for full text details

POUGHKEEPSIE, NY 12601

Relative: Higher

NY SHWS

Site Code: 502049

MAP FINDINGS Map ID

Direction Distance

EDR ID Number Elevation Site Database(s) **EPA ID Number**

E11 HR H NEIGHBORHOOD HOUSING DEV FUND CO INC North **55 GARDEN ST**

RCRA-LQG 1014919791 NY MANIFEST NYR000185793

POUGHKEEPSIE, NY 12601

NJ MANIFEST

NY Spills

S108637060

N/A

N/A

< 1/8 0.074 mi. 391 ft.

Click here for full text details

Relative: Higher

RCRA-LQG

EPA Id: NYR000185793

NY MANIFEST

EPA ID: NYR000185793

NJ MANIFEST

EPA Id: NYR000185793

South **ACADEMY & MAIN STREET**

< 1/8 POUGHKEEPSIE, NY 0.083 mi.

CHG&E FIRE

440 ft.

F12

Click here for full text details

Relative: Higher

NY Spills

Date Closed: 2007-05-18 Spill Number: 0701723 Site ID: 381301

F13 **HSBC BANK** NY LTANKS \$104073711

South **347 MAIN STREET** < 1/8 POUGHKEEPSIE, NY

0.086 mi. 452 ft.

Click here for full text details

Relative: Higher

NY LTANKS

Date Closed: 1988-03-28 Date Closed: 2006-12-13 Site ID: 158178 Site ID: 373309

Program Number: 8706571 Program Number: 0609170

F14 **HSBC** NY UST U000379911

South 347 MAIN MALL POUGHKEEPSIE, NY 12602 < 1/8

0.086 mi. 452 ft.

Relative:

Click here for full text details

Higher

TC05271648.2r Page 11

Direction Distance

EDR ID Number Database(s) Elevation Site **EPA ID Number**

G15 **ELECTRA SUPPLY COMPANY** NY UST U004082016 N/A

East 331-337 MILL STREET < 1/8 POUGHKEEPSIE, NY 12602 0.094 mi.

495 ft.

Click here for full text details

Relative: Lower

G16 **ELECTRA SUPPLY CO. NY Spills** S106702887

East 331 MILL STREET < 1/8 POUGHKEEPSIE, NY

0.094 mi. 495 ft.

Click here for full text details

Relative: Lower

NY Spills

Date Closed: 2009-06-04 Spill Number: 0407139 Site ID: 255609

ELECTRA SUPPLY COMPANY NY AST A100293890 G17 N/A

East 331-337 MILL STREET POUGHKEEPSIE, NY 12602 < 1/8

0.094 mi. 495 ft.

Click here for full text details Relative:

Lower

NY AST

Facility Id: 3-601649

NY ERP \$113917249 F18 **LUCKEY PLATT BUILDING** N/A

South 332 - 346 MAIN STREET POUGHKEEPSIE, NY 12601 < 1/8 0.096 mi.

509 ft.

Click here for full text details Relative:

Higher

NY ERP

Site Code: 57376

F19 **LUCKEY PLATT EQUITIES LLC** A100304664 NY AST

South **332 MAIN STREET**

< 1/8

0.096 mi. 509 ft.

POUGHKEEPSIE, NY 12601

Relative:

Click here for full text details

Higher

NY AST

Facility Id: 3-601898

N/A

Direction Distance

EDR ID Number Database(s) Elevation Site **EPA ID Number**

NY LTANKS

NY Spills

S106385806

N/A

NY Spills \$103035917

N/A

N/A

U003075799

N/A

NY AST

H20 FIRST CONGREGATIONAL CHURCH NNW

269 MILL ST

POUGHKEEPSIE, NY < 1/8

0.098 mi. 520 ft.

Click here for full text details

Relative: Lower

NY LTANKS

Date Closed: 2004-04-20 Site ID: 64266

Program Number: 0400242

NY Spills

Date Closed: 2012-03-30 Spill Number: 1112465 Site ID: 460405

RESIDENCE North **69 GARDEN STREET** < 1/8 POUGHKEEPSIE, NY

0.105 mi. 556 ft.

E21

Click here for full text details

Relative: Higher

NY Spills

Date Closed: 1998-02-04 Spill Number: 9711051 Site ID: 158784

F22 **BASEMENT** NY LTANKS \$101341448

SSE **354 MAIN STREET** < 1/8 POUGHKEEPSIE, NY

0.107 mi. 565 ft.

Click here for full text details

Relative: Higher

NY LTANKS

Date Closed: 1995-01-09

Site ID: 203064

Program Number: 9412680

FIRST BAPTIST CHURCH 123 WNW **260 MILL STREET**

< 1/8 0.117 mi. POUGHKEEPSIE, NY 12601

616 ft.

Click here for full text details

Relative: Lower

NY AST

Facility Id: 3-600171

Direction Distance

EDR ID Number Elevation Site Database(s) **EPA ID Number**

124 **FIRST BAPTIST CHURCH** NY UST U004079310 WNW **260 MILL STREET** N/A

< 1/8 POUGHKEEPSIE, NY 12601

0.117 mi. 616 ft.

Click here for full text details

Relative: Lower

F25 **COMMERCIAL NY Spills** S121100218

SSE 360 MAIN ST < 1/8 POUGHKEEPSIE, NY

0.118 mi. 624 ft.

Click here for full text details

Relative: Higher

NY Spills

Date Closed: 2017-07-04 Spill Number: 1703266 Site ID: 554435

J26 **ROADWAY**

West IN FRONT 1 CIVIC CENTER P POUGHKEEPSIE, NY < 1/8

0.123 mi. 650 ft.

Click here for full text details

Relative: Lower

NY Spills

Date Closed: 2007-03-15 Spill Number: 0613485 Site ID: 378522

K27 MICHAELS GARAGE 1020520920 **EDR Hist Auto** ENE **57 CATHERINE ST** N/A

1/8-1/4 POUGHKEEPSIE, NY 12601

0.125 mi. 662 ft.

Click here for full text details

Relative: Lower

POUGHKEEPSIE JOURNAL PK.L H28

NNW **MANSION STREET** 1/8-1/4 POUGHKEEPSIE, NY 0.129 mi.

679 ft.

Click here for full text details Relative:

Higher

NY Spills

Date Closed: 1992-04-29 Spill Number: 9201160 Site ID: 219768

NY Spills \$102151895

N/A

N/A

S108466780

N/A

NY Spills

Direction Distance

Distance EDR ID Number
Elevation Site EDR ID Number
Database(s) EPA ID Number

J29 G. F. REFUSE T.S. NY SWF/LF S101649674
West 240 MAIN STREET N/A

West 240 MAIN STREET 1/8-1/4 POUGHKEEPSIE, NY 0.132 mi.

699 ft.

Click here for full text details

Relative: Lower

J30 G. F. REFUSE T.S. NY RGA LF S114957054
West 240 MAIN STREET N/A

West 240 MAIN STREET 1/8-1/4 POUGHKEEPSIE, NY 0.132 mi.

0.132 mi 699 ft.

Click here for full text details

Relative: Lower

NY RGA LF

Facility ID: 14T04

L31 CORDARO RESIDENCE NY Spills S102154765
South 63 CANNON STREET N/A

South 63 CANNON STREET 1/8-1/4 POUGHKEEPSIE, NY

0.133 mi. 702 ft.

Relative: Click here for full text details

Higher

NY Spills

Date Closed: 1995-03-14 Spill Number: 9311869 Site ID: 314200

32 WOOLWORTH NY Spills S102154336

SSE 374 MAIN STREET 1/8-1/4 POUGHKEEPSIE, NY

0.136 mi. 716 ft.

Click here for full text details

Relative: Higher

NY Spills

Date Closed: 1993-06-28 Spill Number: 9214388 Site ID: 83126

 33
 POUGHKEEPSIE JOURNAL
 NY AST 1000234788

 NNW
 85 CIVIC CENTER PLZ
 NY Spills NY D001394386

 1/8-1/4
 POUGHKEEPSIE, NY 12601
 RCRA NonGen / NLR

0.137 mi.

724 ft.

Click here for full text details

NY MANIFEST

Relative: Higher

/e:

NY AST

Facility Id: 3-053902

NY Spills

MAP FINDINGS Map ID

Direction Distance

EDR ID Number Elevation Site Database(s) **EPA ID Number**

POUGHKEEPSIE JOURNAL (Continued)

1000234788

1018556284

N/A

Date Closed: 1996-01-16 Spill Number: 9512935 Site ID: 175749

RCRA NonGen / NLR

EPA Id: NYD001394386

FINDS

Registry ID:: 110004334355

ECHO

Registry ID: 110004334355

NY MANIFEST

EPA ID: NYD001394386

L34 **CITY CLEANERS & DYERS EDR Hist Cleaner**

South 21 ACADEMY ST

1/8-1/4 POUGHKEEPSIE, NY 12601

0.138 mi. 730 ft.

Click here for full text details

Relative: Higher

L35 21 ACADEMY STREET **NY SHWS** S120706233 N/A

South 21 ACADEMY STREET 1/8-1/4 POUGHKEEPSIE, NY 12601 0.138 mi.

730 ft.

Click here for full text details

Relative: Higher

NY SHWS

Site Code: 535046

L36 **CITY CLEANERS OF POUGHKEEPSIE** South 21 ACADEMY ST.

POUGHKEEPSIE, NY 12601 1/8-1/4 0.138 mi.

Relative:

730 ft.

Click here for full text details

Higher

NY DRYCLEANERS Facility Id: 3-1313-00104 NY DRYCLEANERS \$110246217

Direction Distance

EDR ID Number Database(s) Elevation Site **EPA ID Number**

M37 STORM DRAIN: FALLKILL **NY Spills** S104284589 NNE 116 MANSION STREET N/A

1/8-1/4 POUGHKEEPSIE, NY 0.140 mi. 738 ft.

Click here for full text details

Relative: Lower

NY Spills

Date Closed: 1999-12-08 Spill Number: 9935030 Site ID: 123350

NY Spills S103036329 **VACANT HOUSE** M38 N/A

North **102 MANSION ST** 1/8-1/4 POUGHKEEPSIE, NY

0.140 mi. 738 ft.

Click here for full text details

Relative: Lower

NY Spills

Date Closed: 1998-02-27 Spill Number: 9713275 Site ID: 122250

N39 **DUTCHESS WHOLESALERS** S105996680 **NY LTANKS**

ESE 341 MILL ST 1/8-1/4 POUGHKEEPSIE, NY

0.140 mi.

739 ft.

Click here for full text details

Relative: Lower

NY LTANKS

Date Closed: 2003-02-27 Site ID: 198357

Program Number: 0205837

H40 **SUPER SUDS NY Spills** S102151325 NW **49 CIVIC CENTER PLAZA** N/A

1/8-1/4 POUGHKEEPSIE, NY 0.142 mi. 750 ft.

Click here for full text details

Relative: Lower

NY Spills

Date Closed: 1991-09-11 Date Closed: 1992-03-01 Spill Number: 9105882 Spill Number: 9112181 Site ID: 188257 Site ID: 143346

TC05271648.2r Page 17

MAP FINDINGS Map ID

Direction Distance

EDR ID Number Elevation Site Database(s) **EPA ID Number**

H41 SUPER SUDS LAUNDROMAT **EDR Hist Cleaner** 1018773838 NW **49 CIVIC CENTER PLZ** N/A

1/8-1/4 POUGHKEEPSIE, NY 12601 0.142 mi.

750 ft.

Click here for full text details

Relative: Lower

042 **ACADIA HUDSON LLC NY LTANKS** U001843495

WSW 21 MARKET STREET 1/8-1/4 POUGHKEEPSIE, NY 12601 0.144 mi.

760 ft.

Click here for full text details

Relative: Lower

NY LTANKS

Date Closed: 1989-09-25

Site ID: 264064

Program Number: 8902715

NY TANKS

Site Status: Active Facility Id: 3-169196

P43 #2 FUEL OIL / WEED KILLER SSW **42 CANNON STREET** 1/8-1/4 POUGHKEEPSIE, NY

0.145 mi. 764 ft.

Click here for full text details

Relative: Lower

NY Spills

Date Closed: 2002-07-03 Spill Number: 0203386 Site ID: 150331

044 **BARDAVON THEATER** wsw **35 MARKET ST** 1/8-1/4 POUGHKEEPSIE, NY

0.146 mi. 770 ft.

Click here for full text details

Relative: Higher

NY Spills

Date Closed: 2005-10-06 Spill Number: 0504518 Site ID: 349376

TC05271648.2r Page 18

NY TANKS

NY Spills

NY Spills

N/A

S106005106

S106969727

N/A

Direction Distance

Distance EDR ID Number
Elevation Site EDR ID Number
Database(s) EPA ID Number

NY LTANKS

NY Spills

S111836499

N/A

N/A

N/A

K45 CATHERINE ST COMM CTR.: 2K UST NE 69 CATHERINE ST

69 CATHERINE ST POUGHKEEPSIE, NY

1/8-1/4 0.146 mi. 773 ft.

Click here for full text details

Relative: Lower

NY LTANKS

Date Closed: 2013-12-09 Site ID: 463172

Program Number: 1200540

NY Spills

Date Closed: 2012-08-24 Spill Number: 1205267 Site ID: 468193

Q46 JOHNNY ON THE SPOT CLEANERS NY DRYCLEANERS S110246959
NW 51 CIVIC CENTER PLAZA N/A

NW 51 CIVIC CENTER PLAZA 1/8-1/4 POUGHKEEPSIE, NY 12603

0.147 mi. 775 ft.

Relative: Click here for full text details

Lower

NY DRYCLEANERS Facility Id: 3-1313-00117

L47 COMMUNITY ACTION DUTCHESS NY Spills S118461556

South 77 CANNON STREET 1/8-1/4 POUGHKEEPSIE, NY

0.148 mi. 784 ft.

Relative: Click here for full text details

Higher

NY Spills

Spill Number: 1510513 Site ID: 521199

M48 CURTIOUS CAR WASH NY Spills S103937075

NNE AND CONKLIN STS 1/8-1/4 POUGHKEEPSIE, NY

0.148 mi. 784 ft.

Relative: Click here for full text details

Lower

NY Spills

Date Closed: 2009-03-17 Spill Number: 9901509 Site ID: 281423

Direction Distance

EDR ID Number Elevation Site Database(s) **EPA ID Number**

M49 **MANSION ST BRIDGE NY Spills** S102153301 N/A

NNE **MANSION STREET** POUGHKEEPSIE, NY 1/8-1/4 0.148 mi.

784 ft.

Click here for full text details

Relative: Lower

NY Spills

Date Closed: 1988-12-15 Spill Number: 8807572 Site ID: 167895

N50 **S & J SERVICE STATION EDR Hist Auto** 1021861543

ESE N/A 349 MILL ST

1/8-1/4 POUGHKEEPSIE, NY 12601

0.150 mi. 791 ft.

Click here for full text details

Relative: Lower

L51 C/POK. PARKING LOT; N/F: 3X S/S **NY Spills** S108465893 N/A

SSW **58 CANNON ST** 1/8-1/4 POUGHKEEPSIE, NY

0.153 mi. 808 ft.

Click here for full text details

Relative: Lower

NY Spills

Spill Number: 0612299 Site ID: 377119

L52 S106469534 **SLANZI: RENTAL NY Spills** N/A

South **81 CANNON ST** 1/8-1/4 POUGHKEEPSIE, NY

0.153 mi. 810 ft.

Click here for full text details

Relative: Higher

NY Spills

Date Closed: 2009-04-01 Spill Number: 0402228 Site ID: 176622

M53 **FALL KILL CREEK NY Spills** S121101230 N/A

NNE CONKLIN ST & MANSION ST POUGHKEEPSIE, NY 1/8-1/4

0.154 mi. 815 ft.

Click here for full text details

Relative: Lower

NY Spills

Date Closed: 2017-08-11 Spill Number: 1704522 Site ID: 556768

Direction Distance

EDR ID Number Database(s) Elevation Site **EPA ID Number**

J54 D.C.DEPT.OF SOC.SER. **NY LTANKS** S103940781 16 MARKET ST N/A

wsw 1/8-1/4 POUGHKEEPSIE, NY 0.156 mi.

824 ft. Relative:

Click here for full text details

Lower

NY LTANKS

Date Closed: 1999-04-14 Site ID: 85829

Program Number: 9900170

NY Spills S108296618 N55 **CAR CARRIER** N/A

ESE MILL STREET/HAMILTON STR

1/8-1/4 POUGHKEEPSIE, NY 0.158 mi. 835 ft.

Click here for full text details

Relative: Lower

NY Spills

Date Closed: 2006-12-08 Spill Number: 0610219 Site ID: 374611

K56 ADAMS/CHURCH S106720763 **NY Spills** N/A

NE 73 CATHARINE ST 1/8-1/4 POUGHKEEPSIE, NY

0.160 mi. 844 ft.

Click here for full text details

Relative: Lower

NY Spills

Date Closed: 2004-11-19 Spill Number: 0409398 Site ID: 334124

P57 #2 FUEL OIL / WEED KILLER **NY Spills** S106005158 SSW **46 CANNON ST** N/A

1/8-1/4 0.161 mi. 850 ft.

Click here for full text details

POUGHKEEPSIE, NY

Relative: Lower

NY Spills

Date Closed: 2002-07-01 Spill Number: 0203423 Site ID: 326542

Direction Distance

EDR ID Number Elevation Site Database(s) **EPA ID Number**

Q58 CITY OF POK.PARKING GARAGE NW

61 CIVIC CENTER PLAZA POUGHKEEPSIE, NY

1/8-1/4 0.162 mi. 858 ft.

Click here for full text details

Relative: Lower

NY LTANKS

Date Closed: 2006-11-07 Site ID: 371967

Program Number: 0608092

MARIST COLLEGE **O59**

wsw **ROUTE 9** 1/8-1/4 FISHKILL, NY

0.163 mi. 861 ft.

Click here for full text details

Relative: Lower

NY Spills

Date Closed: 1993-09-30 Spill Number: 9307782 Site ID: 159215

O60 IBM

wsw **ROUTE 9** 1/8-1/4 FISHKILL, NY 0.163 mi.

861 ft.

Click here for full text details

Relative: Lower

NY Spills

Date Closed: 1995-08-02 Spill Number: 9505209 Site ID: 159216

O61 CENTRAL HUDSON wsw **SOUTH AVE** 1/8-1/4 POUGHKEEPSIE, NY

0.163 mi. 861 ft.

Click here for full text details

Relative: Lower

NY Spills

Date Closed: 1993-02-09 Spill Number: 9212632 Site ID: 244347

NY LTANKS S108298619

N/A

NY Spills S102154638

N/A

S102155576 **NY Spills**

N/A

NY Spills S102152297

MAP FINDINGS Map ID

Direction Distance

EDR ID Number Elevation Site Database(s) **EPA ID Number**

062 **HUDSON RIVER NY Spills** 1001823429 **BET. IBM & MIDHUDSON BRIDG** wsw N/A

1/8-1/4 POUGHKEEPSIE, NY 0.163 mi.

861 ft.

Click here for full text details

Relative: Lower

NY Spills

Date Closed: 2005-10-30 Date Closed: 1999-08-08 Date Closed: 1996-04-03 Date Closed: 1990-02-06 Date Closed: 1989-09-25 Date Closed: 1990-09-25 Spill Number: 0509126 Spill Number: 9905552 Spill Number: 9513758 Spill Number: 8909444 Spill Number: 8906205 Spill Number: 8910605 Site ID: 354848 Site ID: 82678 Site ID: 201317 Site ID: 210027 Site ID: 208287

O63 WARAYAS PARK NY Spills S102154607 N/A

WSW MAIN ST

POUGHKEEPSIE, NY 1/8-1/4 0.163 mi.

861 ft.

Click here for full text details

Site ID: 318448

Relative: Lower

NY Spills

Date Closed: 1993-09-13 Spill Number: 9307088 Site ID: 238796

O64 M B M COMP./TRI.CO.PLAN.SER.: 1K UST

wsw **39 MARKET ST** 1/8-1/4 POUGHKEEPSIE, NY 0.165 mi.

871 ft.

Click here for full text details

Relative: Lower

NY LTANKS

Date Closed: 2013-07-26

Site ID: 484647

Program Number: 1304134

TC05271648.2r Page 23

S113820367

N/A

NY LTANKS

Direction Distance

EDR ID Number Database(s) Elevation Site **EPA ID Number**

R65 CHG&E: POLE # 186963 **NY Spills** S109943597 NE **ACTUAL SITE LOC. MANSION ST** N/A

1/8-1/4 POUGHKEEPSIE, NY

0.166 mi. 875 ft.

Click here for full text details Relative:

Lower

NY Spills

Date Closed: 2009-10-01 Spill Number: 0907408 Site ID: 419927

66 **FALLKILL CREEK** NY Spills S103484236 N/A

East N HAMILTON ST & RT 44/55W 1/8-1/4 POUGHKEEPSIE, NY

0.172 mi. 908 ft.

Click here for full text details

Relative: Lower

Date Closed: 1998-09-03 Spill Number: 9806846 Site ID: 135028

S67 COURTHOUSE ANNEX S104950883 **NY LTANKS NY Spills** N/A

West **235 MAIN ST** 1/8-1/4 POUGHKEEPSIE, NY

NY Spills

0.173 mi. 911 ft.

Click here for full text details

Relative: Lower

NY LTANKS

Date Closed: 2001-05-01 Site ID: 291978

Program Number: 0011737

NY Spills

Date Closed: 1996-07-29 Spill Number: 9604976 Site ID: 291979

DUTCHESS CTY. OFFICE BLDG NY LTANKS O68 S102155635

wsw **22 MARKET STREET** 1/8-1/4 POUGHKEEPSIE, NY 0.176 mi. 928 ft.

Click here for full text details

Relative: Lower

NY LTANKS

Date Closed: 1991-02-15

Site ID: 143426

Program Number: 9011974

NY Spills

Date Closed: 2004-04-09

N/A

NY Spills

Direction Distance

EDR ID Number Elevation Site Database(s) **EPA ID Number**

DUTCHESS CTY. OFFICE BLDG (Continued)

S102155635

Date Closed: 1995-10-12 Spill Number: 0312989 Spill Number: 9506821 Site ID: 209488 Site ID: 140662

R69 NY Spills S117654194 D'SOUZA RES.: 1K UST ΝE 144 MANSION ST N/A

1/8-1/4 0.179 mi. 947 ft.

Click here for full text details

POUGHKEEPSIE, NY

Relative: Lower

NY Spills Date Closed: 2015-04-06 Spill Number: 1411438 Site ID: 505212

R70 NY Spills PRIVATE RESIDENCE S102152216 **140 MANSION STREET** N/A

NE 1/8-1/4 POUGHKEEPSIE, NY 0.180 mi.

949 ft. Click here for full text details

NY Spills

Relative: Lower

Date Closed: 1992-12-16 Spill Number: 9210387 Site ID: 184739

S71 228 MAIN STREET NY Spills S102240658 West **228 MAIN STREET** N/A

1/8-1/4 0.182 mi. 963 ft.

Click here for full text details

POUGHKEEPSIE, NY

Relative: Lower

NY Spills

Date Closed: 1995-12-18 Spill Number: 9510725 Site ID: 321260

S72 SOIL **NY Spills** S118460584 N/A

West **228 MAIN ST** 1/8-1/4 POUGHKEEPSIE, NY 0.182 mi.

963 ft.

Click here for full text details Relative:

Lower

NY Spills

Date Closed: 2015-12-18 Date Closed: 2016-10-24 Spill Number: 1509499 Spill Number: 1601737

Direction Distance

EDR ID Number Elevation Site Database(s) **EPA ID Number**

SOIL (Continued) S118460584

Site ID: 520123 Site ID: 527115

NY Spills S118707565 T73 IN THE SOIL SW N/A

45 MARKET STREET 1/8-1/4 POUGHKEEPSIE, NY

0.184 mi. 973 ft.

Click here for full text details

Relative: Lower

NY Spills

Date Closed: 2016-08-24 Spill Number: 1604797 Site ID: 531318

R74 GICLEANERS & DYERS EDR Hist Cleaner 1019992772

139 MANSION ST N/A

POUGHKEEPSIE, NY 12601 1/8-1/4

0.184 mi. 974 ft.

ΝE

Click here for full text details Relative:

Lower

U75 ZAFFAR SERVICE STATION EDR Hist Auto 1021528677 N/A

ESE 355 MILL ST

1/8-1/4 POUGHKEEPSIE, NY 12601

0.191 mi. 1008 ft.

Click here for full text details Relative:

Lower

U76 GETTY #00179 NY LTANKS

ESE 355 MILL STREET 1/8-1/4 POUGHKEEPSIE, NY 12601 0.191 mi.

1008 ft.

Click here for full text details

Relative: Lower

NY LTANKS

Date Closed: 1995-05-25 Site ID: 320268

Program Number: 9500922

NY AST

Facility Id: 3-175099

NY Spills

Date Closed: 2007-06-25 Date Closed: 2006-04-20 Date Closed: 2006-05-17 U000414334

N/A

NY UST

NY AST

NY Spills

Direction Distance

EDR ID Number Elevation Site Database(s) **EPA ID Number**

GETTY #00179 (Continued)

Date Closed: 2006-05-15 Date Closed: 2006-04-12 Date Closed: 2007-05-24 Date Closed: 2007-03-09 Date Closed: 2006-09-26 Date Closed: 2009-03-11 Date Closed: 2005-05-12 Date Closed: 1995-07-14 Spill Number: 0514592 Spill Number: 0600777 Spill Number: 0601764 Spill Number: 0601703 Spill Number: 0600468 Spill Number: 0613216 Spill Number: 0613225 Spill Number: 0607311 Spill Number: 0702250 Spill Number: 0703451 Spill Number: 0406033 Spill Number: 9504167 Site ID: 361356 Site ID: 362857 Site ID: 364072 Site ID: 363995 Site ID: 362462 Site ID: 378213 Site ID: 378224 Site ID: 370901 Site ID: 381940

Site ID: 383377 Site ID: 150634 Site ID: 320269

V77 LOUSSEDES LAUNDRY INC SSE 15 S HAMILTON ST 1/8-1/4 POUGHKEEPSIE, NY 12601

0.194 mi. 1026 ft.

Click here for full text details

Relative: Higher

T78 AA TRUCKING CORP.: HYDRO OIL SW **51 MARKET ST** 1/8-1/4 POUGHKEEPSIE, NY 0.197 mi.

Relative: Lower

1042 ft.

Click here for full text details

NY Spills

Date Closed: 2009-09-28 Spill Number: 0907228 Site ID: 419719

N/A

NY Spills

1018813194

S109943463

N/A

EDR Hist Cleaner

U000414334

Direction
Distance

Elevation Site Database(s) EPA ID Number

V79 FAITH APOSTOLIC MINISTRIES NY Spills S118262669
SSE 109 CANNON ST N/A

SSE 109 CANNON ST 1/8-1/4 POUGHKEEPSIE, NY 0.199 mi.

1052 ft.

Click here for full text details

Relative: Higher

NY Spills

Date Closed: 2016-04-08 Spill Number: 1507577 Site ID: 515071

W80 PAYLESS / TUSCONA REALTY NY Spills S109582121
South 37-39 ACADEMY ST N/A

South 37-39 ACADEMY ST 1/8-1/4 POUGHKEEPSIE, NY

0.199 mi. 1053 ft.

Click here for full text details

Relative: Lower

NY Spills

Date Closed: 2009-04-22 Spill Number: 0900832 Site ID: 412789

U81 EQUIPMENT FAILURE NY Spills S108296617
ESE 364 MILL ST N/A

ESE 364 MILL ST 1/8-1/4 POUGHKEEPSIE, NY

1/8-1/4 0.203 mi. 1071 ft.

Click here for full text details

Relative: Lower

NY Spills

Date Closed: 2006-12-08 Date Closed: 1989-09-29 Spill Number: 0610218 Spill Number: 8905385 Site ID: 374610 Site ID: 207159

X82 "400 BLOCK" RESTORATION AREA

SE 413-441 MAIN ST 1/8-1/4 POUGHKEEPSIE, NY 12601

0.207 mi. 1091 ft.

Click here for full text details

Relative: Higher

NY ENG CONTROLS

Site Code: 57911

NY INST CONTROL Site Code: 57911

NY ERP

Site Code: 57911

NY Spills

TC05271648.2r Page 28

S104277110

N/A

NY ENG CONTROLS

NY INST CONTROL

NY ERP

NY Spills

EDR ID Number

Direction Distance

EDR ID Number Elevation Site Database(s) **EPA ID Number**

"400 BLOCK" RESTORATION AREA (Continued)

S104277110

NYSFN0204215

Date Closed: 2008-04-01 Spill Number: 9801481 Site ID: 109278

S83 UNKVEH/POK NY Spills S104648590 N/A

West MAIN ST & COLUMBUS AVE 1/8-1/4 POUGHKEEPSIE, NY

0.208 mi. 1100 ft.

Click here for full text details

Relative: Lower

NY Spills

Date Closed: 1999-02-16 Spill Number: 9813903 Site ID: 139623

U84 MILL STREET SITE SEMS-ARCHIVE 1001491668

ESE 368 MILL STREET 1/8-1/4 POUGHKEEPSIE, NY 12601

0.209 mi. 1103 ft.

Relative:

Click here for full text details

Lower SEMS-ARCHIVE

Site ID: 0204215 EPA Id: NYSFN0204215

W85 INTERSECTION NY Spills S118459958 N/A

South **CHURCH @ ACADEMY STS** 1/8-1/4 POUGHKEEPSIE, NY

0.210 mi. 1108 ft.

Click here for full text details

Relative: Lower

NY Spills

Date Closed: 2015-11-28 Spill Number: 1508843 Site ID: 517424

W86 **VAN LEUVENS SUPER SERVICE 44 ACADEMY ST**

South 1/8-1/4

POUGHKEEPSIE, NY 12601

0.216 mi. 1140 ft.

Click here for full text details

Relative: Lower

TC05271648.2r Page 29

1020580099

N/A

EDR Hist Auto

Direction Distance

Distance EDR ID Number
Elevation Site EDR ID Number
Database(s) EPA ID Number

X87 NY TEL NY Spills S102152761
SE 412 MAIN ST N/A

1/8-1/4 POUGHKEEPSIE, NY

0.217 mi. 1145 ft.

Click here for full text details

Relative: Higher

NY Spills

Date Closed: 1987-09-23 Spill Number: 8702067 Site ID: 243140

V88 CHG&E: TRANSFORMER OIL NY Spills S112809566
SSE HAMILTON AVE AND CANNON ST N/A

1/8-1/4 POUGHKEEPSIE, NY

0.219 mi. 1155 ft.

Click here for full text details

Relative: Higher

NY Spills

Date Closed: 2013-01-25 Spill Number: 1214949 Site ID: 478223

T89 NYSDMNA - NEW YORK STATE ARMORY NY LTANKS 1006931303
SW 61 MARKET ST RCRA NonGen / NLR NYR000117929

1/8-1/4 POUGHKEEPSIE, NY 12601 0.219 mi.

1155 ft.

Relative: Lower Click here for full text details

NY LTANKS

Date Closed: 1989-11-29 Site ID: 293364

Program Number: 8803141

RCRA NonGen / NLR EPA ld: NYR000117929

NY MANIFEST

EPA ID: NYR000117929

V90 CHG&E: MANHOLE #110146 NY Spills S109060695 SSE SOUTH HAMILITON& CANNON N/A

1/8-1/4 POUGHKEEPSIE, NY 0.219 mi.

1155 ft.

Click here for full text details

Relative: Higher

NY Spills

Date Closed: 2008-03-17 Spill Number: 0713300 Site ID: 395028 NY MANIFEST

Direction

Distance

Elevation Site

Database(s)

Y91 BARRY SCOTT INSURANCE NY Spills S109373622
West 220 MAIN ST N/A

West 220 MAIN ST 1/8-1/4 POUGHKEEPSIE, NY

0.221 mi. 1168 ft.

Click here for full text details

Relative: Lower

NY Spills

Date Closed: 2008-11-13 Spill Number: 0809138 Site ID: 406577

POUGHKEEPSIE, NY

92 OUR LADY OF LORDS NY LTANKS S110043719
East 29 NORTH HAMILTON STREET NY Spills N/A

1/8-1/4 0.227 mi. 1196 ft.

Relative:

Click here for full text details

Lower NY LTANKS

Date Closed: 1987-11-20 Site ID: 290460

Program Number: 8704001

NY Spills

Date Closed: 2004-07-18 Date Closed: 2009-11-19 Spill Number: 0404154 Spill Number: 0700700 Site ID: 312002 Site ID: 380085

 T93
 60 MARKET ST OFFICE BUILDING
 NY UST
 U000378020

 SW
 60 MARKET ST
 NY Spills
 N/A

1/8-1/4 0.227 mi. 1198 ft.

Click here for full text details

POUGHKEEPSIE, NY 12601

Relative: Lower

NY Spills

Date Closed: 1999-04-29 Spill Number: 9900935 Site ID: 230831

Z94 MOBIL NY LTANKS U003080377
NNW 55 WASHINGTON STREET NY UST N/A

NNW 55 WASHINGTON STREET 1/8-1/4 POUGHKEEPSIE, NY 12601 0.228 mi.

1204 ft.

Click here for full text details

Relative: Lower

NY LTANKS

Date Closed: 1993-04-12

Site ID: 117252

Program Number: 9213330

NY AST

TC05271648.2r Page 31

NY AST

NY Spills

EDR ID Number

EPA ID Number

Direction Distance

EDR ID Number Database(s) Elevation Site **EPA ID Number**

MOBIL (Continued) U003080377

Facility Id: 3-047945

NY Spills

Date Closed: 2016-02-23 Date Closed: 1994-01-12 Date Closed: 2000-08-16 Date Closed: 2010-05-17 Date Closed: 1992-01-28 Date Closed: 2010-07-01 Spill Number: 1011677 Spill Number: 9311911 Spill Number: 0004502 Spill Number: 0911501 Spill Number: 9111135 Spill Number: 0909188 Site ID: 445563 Site ID: 62387 Site ID: 72538 Site ID: 424311 Site ID: 117251 Site ID: 421865

Z95 A & M SERVICE CENTER **EDR Hist Auto** 1020775142 NNW **55 WASHINGTON ST** N/A

1/8-1/4 0.228 mi.

POUGHKEEPSIE, NY 12601

Click here for full text details Relative:

Lower

1204 ft.

96 **FALLKILL: SEPTIC**

ENE HAMILTON ST/MANSION ST 1/8-1/4 POUGHKEEPSIE, NY 0.230 mi.

1215 ft.

Click here for full text details Relative:

Lower

NY Spills

Date Closed: 1999-11-24 Spill Number: 9910212

Site ID: 74965

Y97 NY Spills **BROFMAN RESIDENCE** S102151746 West **214 MAIN STREET** N/A POUGHKEEPSIE, NY

1/8-1/4 0.230 mi. 1215 ft.

Click here for full text details

Relative: Lower

NY Spills

Date Closed: 1992-01-22 Spill Number: 9110761 Site ID: 311108

NY Spills \$104284276

Direction Distance

EDR ID Number Elevation Site Database(s) **EPA ID Number**

EDR Hist Auto

1020631783

N/A

AA98 CHURCH STREET AUTO CENTER

SW 178 CHURCH ST

1/8-1/4 POUGHKEEPSIE, NY 12601 0.230 mi.

1216 ft.

Click here for full text details

Relative: Lower

AB99 S & B AUTO REPAIR EDR Hist Auto 1021178489 **ESE**

380 MILL ST N/A

1/8-1/4 POUGHKEEPSIE, NY 12601 0.235 mi.

1243 ft.

Click here for full text details Relative:

Lower

AB100 J & L RADIATOR **NY LTANKS** S107658859 N/A

ESE 380 MILL ST

1/8-1/4 POUGHKEEPSIE, NY

0.235 mi. 1243 ft.

Click here for full text details

Relative: Lower

NY LTANKS

Date Closed: 2006-06-01 Site ID: 361590

Program Number: 0514780

AA101 ROADWAY NY Spills S118952174

SW MARKET ST AND CHURCH ST

1/8-1/4 POUGHKEEPSIE, NY

0.238 mi. 1255 ft.

Click here for full text details

Relative: Lower

NY Spills Date Closed: 2016-10-01 Spill Number: 1606519

Site ID: 533143

102 **D.C.MENTAL HEALTH CENTER** NY Spills \$102153921 wsw **WASHINGTON STREET** N/A

1/8-1/4 POUGHKEEPSIE, NY 0.240 mi.

1268 ft.

Click here for full text details Relative:

Lower

NY Spills

Date Closed: 1990-09-30 Spill Number: 9003281 Site ID: 203486

Direction Distance

EDR ID Number Elevation Site Database(s) **EPA ID Number**

Z103 **MACABE & MACK OFFICE NY Spills** S110752317 NNW **63 WASHINGTON** N/A

POUGHKEEPSIE, NY 1/8-1/4 0.247 mi.

1302 ft.

Click here for full text details

Relative: Higher

NY Spills

Date Closed: 2011-06-17 Spill Number: 1011631 Site ID: 445516

AC104 **GALGANO: RENTAL** NY Spills S112227276 N/A

SSE 33 SOUTH HAMILTON ST 1/8-1/4 POUGHKEEPSIE, NY

0.247 mi. 1304 ft.

Click here for full text details

Relative: Higher

NY Spills

Date Closed: 2014-11-07 Spill Number: 1206831 Site ID: 469849

S100139369 AC105 ST MARYS II **NY LTANKS**

SSE **26 S HAMILTON ST** 1/8-1/4 POUGHKEEPSIE, NY

0.247 mi. 1305 ft.

Click here for full text details

Relative: Higher

NY LTANKS

Date Closed: 1988-02-25 Site ID: 262570

Program Number: 8703638

QUEEN CITY LOFTS 106 NY BROWNFIELDS S118256196

178-182 MAIN STREET AND 11 SOUTH BRIDGE STREET West 1/4-1/2 POUGHKEEPSIE, NY 12601

0.309 mi. 1630 ft.

Click here for full text details

Relative: Lower

NY BROWNFIELDS

Site Code: 512561

NY HSWDS S108146277 107 **CHG&E, BAYEAUX STREET**

WNW **N PERRY STREET** 1/4-1/2 POUGHKEEPSIE, NY 12601

0.348 mi.

1836 ft.

Click here for full text details

Relative: Lower

NY HSWDS

Facility Id: HS3009

N/A

N/A

Direction Distance

EDR ID Number Elevation Site Database(s) **EPA ID Number**

108 **POUGHKEEPSIE MGP EDR MGP** 1008408024 WNW **NORTH PERRY STREET** N/A

1/4-1/2 POUGHKEEPSIE, NY 12601 0.399 mi.

2108 ft.

Click here for full text details

Relative: Lower

109 **CH - BAYEAUX STREET POUGHKEEPSIE MGP** NY RGA HWS S114963528 West MAIN STREET AND NORTH PERRY STREET N/A

1/4-1/2 POUGHKEEPSIE, NY

0.419 mi. 2210 ft.

Click here for full text details

Relative: Lower

AD110 POUGHKEEPSIE CITY OF QUAL KROM SEMS-ARCHIVE 1000274437 North 28 ORCHARD PL RCRA NonGen / NLR NYD071091292

1/4-1/2 POUGHKEEPSIE, NY 12601

0.490 mi. 2589 ft.

Click here for full text details

Relative: Higher

SEMS-ARCHIVE Site ID: 0204040

EPA Id: NYD071091292

RCRA NonGen / NLR EPA Id: NYD071091292

NY MANIFEST

EPA ID: NYD071091292

S105589938 AD111 **QUAL KROM POUGHKEEPSIE** NY SHWS **NY ERP**

28 ORCHARD PLACE North 1/4-1/2 POUGHKEEPSIE, NY 12602 0.490 mi.

2589 ft.

Click here for full text details

Relative: Higher

NY SHWS

Site Code: 335223

NY ERP

Site Code: 58075

NY Spills

Date Closed: 1989-07-14 Spill Number: 8901635 Site ID: 131919

N/A

NY Spills

NY MANIFEST

Direction Distance

EDR ID Number Database(s) Elevation Site **EPA ID Number**

112 **POUGHKEEPSIE GAS WORKS**

wsw **LAUREL STREET** 1/2-1

0.580 mi. 3063 ft.

Lower

POUGHKEEPSIE, NY 12601

Click here for full text details Relative:

113 **East** 1/2-1 JAMES BURN INTL DIV OF STANDEX CO

0.708 mi.

205 COTTAGE ST POUGHKEEPSIE, NY 12602

3740 ft.

Click here for full text details

Relative: Higher

SEMS-ARCHIVE Site ID: 0203046

EPA Id: NYD089103840

CORRACTS

EPA ID:: NYD089103840

RCRA-CESQG

EPA Id: NYD089103840

NY MANIFEST

EPA ID: NYD089103840

114 BERNCOLORS POUGHKEEPSIE, INC.

WNW 1/2-1

75 NORTH WATER STREET POUGHKEEPSIE, NY 12602

0.767 mi. 4048 ft.

Click here for full text details

Relative: Lower

115 **POUGHKEEPSIE GAS WORKS** NW **NORTH WATER STREET** 1/2-1 POUGHKEEPSIE, NY 12601

0.818 mi. 4320 ft.

Click here for full text details

Relative: Lower

1008408026

EDR MGP

N/A

1000220418 NYD089103840

NY HSWDS \$108146880

EDR MGP

N/A

1008408025

N/A

NY MANIFEST

SEMS-ARCHIVE CORRACTS **RCRA-CESQG**

TC05271648.2r Page 36

MAP FINDINGS Map ID Direction

Distance

EDR ID Number Elevation Site Database(s) **EPA ID Number**

AE116 A. C. DUTTON LUMBER CORPORATION NW

1 HOFFMAN STREET POUGHKEEPSIE, NY 12601

1/2-1 4383 ft.

0.830 mi.

Relative: Lower

Click here for full text details

NY SHWS

Site Code: 55989

NY CBS AST

Facility Status: IN SERVICE Facility Status: 1 CBS Number: 3-000170

A.C. DUTTON LUMBER CORPORATION AE117

NW **1 HOFFMAN STREET** 1/2-1 POUGHKEEPSIE, NY

0.830 mi. 4383 ft.

Click here for full text details

Relative: Lower

AE118 A. C. DUTTON LUMBER CORPORATION NW

1/2-1

POUGHKEEPSIE, NY 12601

0.831 mi. 4389 ft.

Click here for full text details

Relative: Lower

NY DEL SHWS

Site Code Id: 314081

NY SHWS

NY RGA HWS \$114963161

NY DEL SHWS

N/A

S105972506

N/A

NY CBS AST

S101008363

St	Acronym	Full Name	Government Agency	Gov Date	Arvl. Date	Active Date
NY	AIRS	Air Emissions Data	Department of Environmental Conservation	02/07/2018	02/13/2018	03/27/2018
NY	AST	Petroleum Bulk Storage	Department of Environmental Conservation	03/26/2018	03/28/2018	04/27/2018
NY	BROWNFIELDS	Brownfields Site List	Department of Environmental Conservation	02/12/2018	02/14/2018	03/27/2018
NY	CBS	Chemical Bulk Storage Site Listing	Department of Environmental Conservation	12/22/2017	12/26/2017	01/29/2018
NY	CBS AST	Chemical Bulk Storage Database	NYSDEC	01/01/2002	02/20/2002	03/22/2002
NY	CBS UST	Chemical Bulk Storage Database	NYSDEC	01/01/2002	02/20/2002	03/22/2002
NY	COAL ASH	Coal Ash Disposal Site Listing	Department of Environmental Conservation	09/25/2017	09/26/2017	10/12/2017
NY	DEL SHWS	Delisted Registry Sites	Department of Environmental Conservation	02/12/2018	02/14/2018	03/27/2018
NY	DRYCLEANERS	Registered Drycleaners	Department of Environmental Conservation	11/22/2017	12/14/2017	01/29/2018
NY	E DESIGNATION	E DESIGNATION SITE LISTING	New York City Department of City Planning	10/31/2017	12/20/2017	01/29/2018
NY	ENG CONTROLS	Registry of Engineering Controls	Department of Environmental Conservation	02/12/2018	02/14/2018	03/27/2018
NY	ENV RES DECL	Environmental Restrictive Declarations	New York City Department of City Planning	06/27/2017	09/21/2017	09/22/2017
NY	ERP	Environmental Restoration Program Listing	Department of Environmental Conservation	02/12/2018	02/14/2018	03/27/2018
NY	Financial Assurance 1	Financial Assurance Information Listing	Department of Environmental Conservation	12/01/2017	01/02/2018	01/31/2018
NY	Financial Assurance 2	Financial Assurance Information Listing	Department of Environmental Conservation	03/09/2017	04/12/2017	10/13/2017
NY	HIST AST	Historical Petroleum Bulk Storage Database	Department of Environmental Conservation	01/01/2002	06/02/2006	07/20/2006
NY	HIST LTANKS	Listing of Leaking Storage Tanks	Department of Environmental Conservation	01/01/2002	07/08/2005	07/14/2005
NY	HIST SPILLS	SPILLS Database	Department of Environmental Conservation	01/01/2002	07/08/2005	07/14/2005
NY	HIST UST	Historical Petroleum Bulk Storage Database	Department of Environmental Conservation	01/01/2002	06/02/2006	07/20/2006
NY	HSWDS	Hazardous Substance Waste Disposal Site Inventory	Department of Environmental Conservation	01/01/2003	10/20/2006	11/30/2006
NY	INST CONTROL	Registry of Institutional Controls	Department of Environmental Conservation	02/12/2018	02/14/2018	03/27/2018
NY	LIENS	Spill Liens Information	Office of the State Comptroller	02/13/2018	02/16/2018	03/27/2018
NY	LTANKS	Spills Information Database	Department of Environmental Conservation	02/12/2018	02/14/2018	03/16/2018
NY	MOSF	Major Oil Storage Facility Site Listing	Department of Environmental Conservation	12/22/2017	12/26/2017	01/29/2018
NY	MOSF AST	Major Oil Storage Facilities Database	NYSDEC	01/01/2002	02/20/2002	03/22/2002
NY	MOSF UST	Major Oil Storage Facilities Database	NYSDEC	01/01/2002	02/20/2002	03/22/2002
NY	NY MANIFEST	Facility and Manifest Data	Department of Environmental Conservation	12/31/2017	01/31/2018	03/09/2018
NY	RES DECL	Restrictive Declarations Listing	NYC Department of City Planning	11/18/2010	06/30/2014	07/21/2014
NY	RGA HWS	Recovered Government Archive State Hazardous Waste Facilitie	Department of Environmental Conservation		07/01/2013	12/30/2013
NY	RGA LF	Recovered Government Archive Solid Waste Facilities List	Department of Environmental Conservation		07/01/2013	01/10/2014
NY	SHWS	Inactive Hazardous Waste Disposal Sites in New York State	Department of Environmental Conservation	02/12/2018	02/14/2018	03/27/2018
NY	SPDES	State Pollutant Discharge Elimination System	Department of Environmental Conservation	10/25/2017	10/27/2017	11/28/2017
NY	SPILLS	Spills Information Database	Department of Environmental Conservation	02/12/2018	02/14/2018	03/16/2018
NY	SPILLS 80	SPILLS80 data from FirstSearch	FirstSearch	11/02/2010	01/03/2013	03/07/2013
NY	SPILLS 90	SPILLS90 data from FirstSearch	FirstSearch	12/14/2012	01/03/2013	02/12/2013
NY	SWF/LF	Facility Register	Department of Environmental Conservation	12/08/2017	01/02/2018	01/31/2018
	SWRCY	Registered Recycling Facility List	Department of Environmental Conservation	12/08/2017	01/02/2018	01/31/2018
NY	SWTIRE	Registered Waste Tire Storage & Facility List	Department of Environmental Conservation	12/12/2017	12/14/2017	01/31/2018
NY	TANKS	Storage Tank Facility Listing	Department of Environmental Conservation	03/26/2018	03/28/2018	04/30/2018
NY	UIC	Underground Injection Control Wells	Department of Environmental Conservation	03/04/2018	03/08/2018	03/27/2018
NY	UST	Petroleum Bulk Storage (PBS) Database	Department of Environmental Conservation	03/26/2018	03/28/2018	04/27/2018
NY	VAPOR REOPENED	Vapor Intrusion Legacy Site List	Department of Environmenal Conservation	01/01/2018	02/15/2018	03/27/2018
NY	VCP	Voluntary Cleanup Agreements	Department of Environmental Conservation	02/12/2018	02/14/2018	03/27/2018
NY	VCP NYC	Voluntary Cleanup Program Listing NYC	New York City Office of Environmental Protect	10/04/2017	10/06/2017	11/13/2017
US	2020 COR ACTION	2020 Corrective Action Program List	Environmental Protection Agency	04/22/2013	03/03/2015	03/09/2015
US	ABANDONED MINES	Abandoned Mines	Department of Interior	12/20/2017	12/21/2017	03/23/2018
US	BRS	Biennial Reporting System	EPA/NTIS	12/31/2015	02/22/2017	09/28/2017
		zionina i isporting Oyotom		12/01/2010	3_/LL/L011	00/20/2011

St	Acronym	Full Name	Government Agency	Gov Date	Arvl. Date	Active Date
US	COAL ASH DOE	Steam-Electric Plant Operation Data	Department of Energy	12/31/2005	08/07/2009	10/22/2009
US	COAL ASH EPA	Coal Combustion Residues Surface Impoundments List	Environmental Protection Agency	07/01/2014	09/10/2014	10/20/2014
US	CONSENT	Superfund (CERCLA) Consent Decrees	Department of Justice, Consent Decree Library	12/31/2017	01/24/2018	04/13/2018
US	CORRACTS	Corrective Action Report	EPA	12/11/2017	12/26/2017	02/09/2018
US	DEBRIS REGION 9	Torres Martinez Reservation Illegal Dump Site Locations	EPA, Region 9	01/12/2009	05/07/2009	09/21/2009
US	DOCKET HWC	Hazardous Waste Compliance Docket Listing	Environmental Protection Agency	01/04/2018	01/19/2018	04/13/2018
US	DOD	Department of Defense Sites	USGS	12/31/2005	11/10/2006	01/11/2007
US	DOT OPS	Incident and Accident Data	Department of Transporation, Office of Pipeli	07/31/2012	08/07/2012	09/18/2012
US	Delisted NPL	National Priority List Deletions	EPA	12/11/2017	12/22/2017	01/05/2018
US	ECHO	Enforcement & Compliance History Information	Environmental Protection Agency	01/13/2018	01/19/2018	03/02/2018
US	EDR Hist Auto	EDR Exclusive Historical Auto Stations	EDR. Inc.	0.7.0720.0	01,10,2010	00,02,20.0
US	EDR Hist Cleaner	EDR Exclusive Historical Cleaners	EDR, Inc.			
US	EDR MGP	EDR Proprietary Manufactured Gas Plants	EDR, Inc.			
US	EPA WATCH LIST	EPA WATCH LIST	Environmental Protection Agency	08/30/2013	03/21/2014	06/17/2014
US	ERNS	Emergency Response Notification System	National Response Center, United States Coast	01/16/2018	01/19/2018	03/23/2018
US	FEDERAL FACILITY	Federal Facility Site Information listing	Environmental Protection Agency	11/07/2016	01/05/2017	04/07/2017
US	FEDLAND	Federal and Indian Lands	U.S. Geological Survey	12/31/2005	02/06/2006	01/11/2007
US	FEMA UST	Underground Storage Tank Listing	FEMA	05/15/2017	05/30/2017	10/13/2017
US	FINDS	Facility Index System/Facility Registry System	EPA	02/21/2018	02/23/2018	03/23/2018
US	FTTS	FIFRA/ TSCA Tracking System - FIFRA (Federal Insecticide, Fu	EPA/Office of Prevention, Pesticides and Toxi	04/09/2009	04/16/2009	05/11/2009
US	FTTS INSP	FIFRA/ TSCA Tracking System - FIFRA (Federal Insecticide, Fu	EPA	04/09/2009	04/16/2009	05/11/2009
US	FUDS	Formerly Used Defense Sites	U.S. Army Corps of Engineers	01/31/2015	07/08/2015	10/13/2015
US	FUELS PROGRAM	EPA Fuels Program Registered Listing	EPA	02/20/2018	02/21/2018	03/23/2018
	FUSRAP	Formerly Utilized Sites Remedial Action Program	Department of Energy	12/23/2016	12/27/2016	02/17/2017
US	HIST FTTS	FIFRA/TSCA Tracking System Administrative Case Listing	Environmental Protection Agency	10/19/2006	03/01/2007	04/10/2007
US	HIST FTTS INSP	FIFRA/TSCA Tracking System Inspection & Enforcement Case Lis	Environmental Protection Agency	10/19/2006	03/01/2007	04/10/2007
US	HMIRS	Hazardous Materials Information Reporting System	U.S. Department of Transportation	01/19/2018	01/19/2018	03/23/2018
US	ICIS	Integrated Compliance Information System	Environmental Protection Agency	11/18/2016	11/23/2016	02/10/2017
US	IHS OPEN DUMPS	Open Dumps on Indian Land	Department of Health & Human Serivces, Indian	04/01/2014	08/06/2014	01/29/2015
US	INDIAN LUST R1	Leaking Underground Storage Tanks on Indian Land	EPA Region 1	10/14/2017	01/23/2018	04/13/2018
US	INDIAN LUST R10	Leaking Underground Storage Tanks on Indian Land	EPA Region 10	10/24/2017	01/23/2018	04/13/2018
US	INDIAN LUST R4	Leaking Underground Storage Tanks on Indian Land	EPA Region 4	10/14/2017	01/23/2018	04/13/2018
US	INDIAN LUST R5	Leaking Underground Storage Tanks on Indian Land	EPA, Region 5	10/16/2017	01/23/2018	04/13/2018
US	INDIAN LUST R6	Leaking Underground Storage Tanks on Indian Land	EPA Region 6	01/06/2018	01/23/2018	04/13/2018
US	INDIAN LUST R7	Leaking Underground Storage Tanks on Indian Land	EPA Region 7	10/12/2017		04/13/2018
US	INDIAN LUST R8	Leaking Underground Storage Tanks on Indian Land	EPA Region 8	10/12/2017	01/23/2018	04/13/2018
US	INDIAN LUST R9	Leaking Underground Storage Tanks on Indian Land	Environmental Protection Agency	09/30/2017	01/23/2018	04/13/2018
US	INDIAN ODI	Report on the Status of Open Dumps on Indian Lands	Environmental Protection Agency	12/31/1998	12/03/2007	01/24/2008
US	INDIAN RESERV	Indian Reservations	USGS	12/31/1990	07/14/2015	01/10/2017
US	INDIAN UST R1	Underground Storage Tanks on Indian Land	EPA, Region 1	10/14/2017	01/23/2018	04/13/2018
US	INDIAN UST R10	Underground Storage Tanks on Indian Land	EPA Region 10	10/24/2017		04/13/2018
US	INDIAN UST R4	Underground Storage Tanks on Indian Land	EPA Region 4	10/14/2017	01/23/2018	04/13/2018
US	INDIAN UST R5	Underground Storage Tanks on Indian Land	EPA Region 5	10/16/2017		04/13/2018
US	INDIAN UST R6	Underground Storage Tanks on Indian Land	EPA Region 6	04/24/2017	07/27/2017	12/08/2017
US	INDIAN UST R7	Underground Storage Tanks on Indian Land	EPA Region 7	01/13/2018	01/21/2017	04/13/2018
US	INDIAN UST R8	Underground Storage Tanks on Indian Land	EPA Region 8	10/12/2017	01/23/2018	04/13/2018
US	INDIAN UST R9	Underground Storage Tanks on Indian Land	EPA Region 9		01/23/2018	
US	HADIVIA OOT IVA	onderground oldrage rains on indian Land	LI A Negion 9	03/30/2017	01/23/2010	04/13/2010

St	Acronym	Full Name	Government Agency	Gov Date	Arvl. Date	Active Date
US	INDIAN VCP R1	Voluntary Cleanup Priority Listing	EPA, Region 1	07/27/2015	09/29/2015	02/18/2016
US	INDIAN VCP R7	Voluntary Cleanup Priority Lisitng	EPA, Region 7	03/20/2008	04/22/2008	05/19/2008
US	LEAD SMELTER 1	Lead Smelter Sites	Environmental Protection Agency	01/09/2018	02/06/2018	03/02/2018
US	LEAD SMELTER 2	Lead Smelter Sites	American Journal of Public Health	04/05/2001	10/27/2010	12/02/2010
US	LIENS 2	CERCLA Lien Information	Environmental Protection Agency	12/11/2017	12/22/2017	01/12/2018
US	LUCIS	Land Use Control Information System	Department of the Navy	05/22/2017	06/13/2017	09/15/2017
US	MLTS	Material Licensing Tracking System	Nuclear Regulatory Commission	08/30/2016	09/08/2016	10/21/2016
US	NPL	National Priority List	EPA	12/11/2017	12/22/2017	01/05/2018
US	NPL LIENS	Federal Superfund Liens	EPA	10/15/1991	02/02/1994	03/30/1994
US	ODI	Open Dump Inventory	Environmental Protection Agency	06/30/1985	08/09/2004	09/17/2004
US	PADS	PCB Activity Database System	EPA	06/01/2017	06/09/2017	10/13/2017
US	PCB TRANSFORMER	PCB Transformer Registration Database	Environmental Protection Agency	05/24/2017	11/30/2017	12/15/2017
US	PRP	Potentially Responsible Parties	EPA	10/25/2013	10/17/2014	10/20/2014
US	Proposed NPL	Proposed National Priority List Sites	EPA	12/11/2017	12/22/2017	01/05/2018
US	RAATS	RCRA Administrative Action Tracking System	EPA	04/17/1995	07/03/1995	08/07/1995
US	RADINFO	Radiation Information Database	Environmental Protection Agency	01/03/2018	01/04/2018	04/13/2018
US	RCRA NonGen / NLR	RCRA - Non Generators / No Longer Regulated	Environmental Protection Agency	12/11/2017	12/26/2017	02/09/2018
US	RCRA-CESQG	RCRA - Conditionally Exempt Small Quantity Generators	Environmental Protection Agency	12/11/2017	12/26/2017	02/09/2018
US	RCRA-LQG	RCRA - Large Quantity Generators	Environmental Protection Agency	12/11/2017	12/26/2017	02/09/2018
US	RCRA-SQG	RCRA - Small Quantity Generators	Environmental Protection Agency	12/11/2017	12/26/2017	02/09/2018
US	RCRA-TSDF	RCRA - Treatment, Storage and Disposal	Environmental Protection Agency	12/11/2017	12/26/2017	02/09/2018
US	RMP	Risk Management Plans	Environmental Protection Agency	11/02/2017	11/17/2017	12/08/2017
US	ROD	Records Of Decision	EPA	12/11/2017	12/22/2017	01/12/2018
US	SCRD DRYCLEANERS	State Coalition for Remediation of Drycleaners Listing	Environmental Protection Agency	01/01/2017	02/03/2017	04/07/2017
US	SEMS	Superfund Enterprise Management System	EPA	01/09/2018	02/06/2018	04/13/2018
US	SEMS-ARCHIVE	Superfund Enterprise Management System Archive	EPA	01/09/2018	02/06/2018	04/13/2018
US	SSTS	Section 7 Tracking Systems	EPA	12/31/2009	12/10/2010	02/25/2011
US	TRIS	Toxic Chemical Release Inventory System	EPA	12/31/2016	01/10/2018	01/12/2018
US	TSCA	Toxic Substances Control Act	EPA	12/31/2016	06/21/2017	01/05/2018
US	UMTRA	Uranium Mill Tailings Sites	Department of Energy	06/23/2017	10/11/2017	11/03/2017
US	US AIRS (AFS)	Aerometric Information Retrieval System Facility Subsystem (EPA	10/12/2016	10/26/2016	02/03/2017
US	US AIRS MINOR	Air Facility System Data	EPA	10/12/2016	10/26/2016	02/03/2017
US	US BROWNFIELDS	A Listing of Brownfields Sites	Environmental Protection Agency	01/19/2018	01/19/2018	02/09/2018
US	US CDL	Clandestine Drug Labs	Drug Enforcement Administration	01/09/2018	01/24/2018	02/09/2018
US	US ENG CONTROLS	Engineering Controls Sites List	Environmental Protection Agency	11/13/2017	11/27/2017	02/09/2018
US	US FIN ASSUR	Financial Assurance Information	Environmental Protection Agency	01/11/2018	01/19/2018	03/02/2018
US	US HIST CDL	National Clandestine Laboratory Register	Drug Enforcement Administration	01/19/2018	01/24/2018	02/09/2018
US	US INST CONTROL	Sites with Institutional Controls	Environmental Protection Agency	11/13/2017	11/27/2017	02/09/2018
US	US MINES	Mines Master Index File	Department of Labor, Mine Safety and Health A	10/29/2017	11/28/2017	01/12/2018
US	US MINES 2	Ferrous and Nonferrous Metal Mines Database Listing	USGS	12/05/2005	02/29/2008	04/18/2008
US	US MINES 3	Active Mines & Mineral Plants Database Listing	USGS	04/14/2011	06/08/2011	09/13/2011
US	UXO	Unexploded Ordnance Sites	Department of Defense	09/30/2016	10/31/2017	01/12/2018

St	Acronym	Full Name	Government Agency	Gov Date	Arvl. Date	Active Date
CT	CT MANIFEST	Hazardous Waste Manifest Data	Department of Energy & Environmental Protecti	01/03/2018	02/14/2018	03/22/2018
NJ	NJ MANIFEST	Manifest Information	Department of Environmental Protection	12/31/2016	04/11/2017	07/27/2017
PA	PA MANIFEST	Manifest Information	Department of Environmental Protection	12/31/2016	07/25/2017	09/25/2017
RI	RI MANIFEST	Manifest information	Department of Environmental Management	12/31/2017	02/23/2018	04/09/2018
VT	VT MANIFEST	Hazardous Waste Manifest Data	Department of Environmental Conservation	01/12/2018	01/19/2018	02/13/2018
WI	WI MANIFEST	Manifest Information	Department of Natural Resources	12/31/2016	04/13/2017	07/14/2017
US	AHA Hospitals	Sensitive Receptor: AHA Hospitals	American Hospital Association, Inc.			
US	Medical Centers	Sensitive Receptor: Medical Centers	Centers for Medicare & Medicaid Services			
US	Nursing Homes	Sensitive Receptor: Nursing Homes	National Institutes of Health			
US	Public Schools	Sensitive Receptor: Public Schools	National Center for Education Statistics			
US	Private Schools	Sensitive Receptor: Private Schools	National Center for Education Statistics			
NY	Daycare Centers	Sensitive Receptor: Day Care Providers	Department of Health			
US	Flood Zones	100-year and 500-year flood zones	Emergency Management Agency (FEMA)			
US	NWI	National Wetlands Inventory	U.S. Fish and Wildlife Service			
NY	State Wetlands	Freshwater Wetlands	Department of Environmental Conservation			
US	Topographic Map		U.S. Geological Survey			
US	Oil/Gas Pipelines		PennWell Corporation			
US	Electric Power Transmission Line D	ata	PennWell Corporation			

STREET AND ADDRESS INFORMATION

© 2015 TomTom North America, Inc. All rights reserved. This material is proprietary and the subject of copyright protection and other intellectual property rights owned by or licensed to Tele Atlas North America, Inc. The use of this material is subject to the terms of a license agreement. You will be held liable for any unauthorized copying or disclosure of this material.

GEOCHECK®-PHYSICAL SETTING SOURCE ADDENDUM

TARGET PROPERTY ADDRESS

302, 304 AND 306 MILL STREET 302, 304 AND 306 MILL STREET POUGHKEEPSIE, NY 12601

TARGET PROPERTY COORDINATES

Latitude (North): 41.704348 - 41° 42' 15.65" Longitude (West): 73.925869 - 73° 55' 33.13"

Universal Tranverse Mercator: Zone 18 UTM X (Meters): 589370.6 UTM Y (Meters): 4617295.5

Elevation: 179 ft. above sea level

USGS TOPOGRAPHIC MAP

Target Property Map: 5939321 POUGHKEEPSIE, NY

Version Date: 2013

EDR's GeoCheck Physical Setting Source Addendum is provided to assist the environmental professional in forming an opinion about the impact of potential contaminant migration.

Assessment of the impact of contaminant migration generally has two principal investigative components:

- 1. Groundwater flow direction, and
- 2. Groundwater flow velocity.

Groundwater flow direction may be impacted by surface topography, hydrology, hydrogeology, characteristics of the soil, and nearby wells. Groundwater flow velocity is generally impacted by the nature of the geologic strata.

GROUNDWATER FLOW DIRECTION INFORMATION

Groundwater flow direction for a particular site is best determined by a qualified environmental professional using site-specific well data. If such data is not reasonably ascertainable, it may be necessary to rely on other sources of information, such as surface topographic information, hydrologic information, hydrogeologic data collected on nearby properties, and regional groundwater flow information (from deep aquifers).

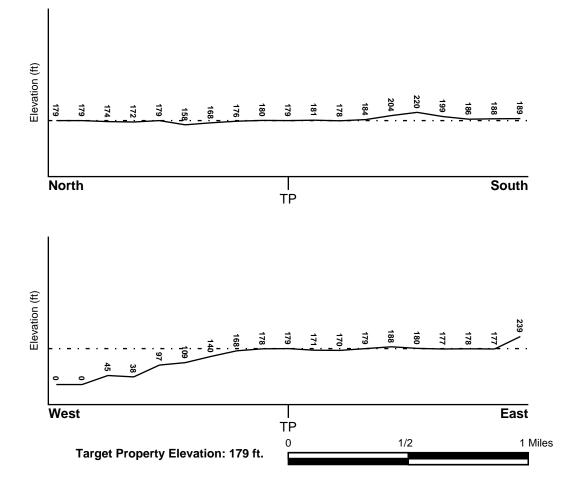
TOPOGRAPHIC INFORMATION

Surface topography may be indicative of the direction of surficial groundwater flow. This information can be used to assist the environmental professional in forming an opinion about the impact of nearby contaminated properties or, should contamination exist on the target property, what downgradient sites might be impacted.

TARGET PROPERTY TOPOGRAPHY

General Topographic Gradient: General West

SURROUNDING TOPOGRAPHY: ELEVATION PROFILES



Source: Topography has been determined from the USGS 7.5' Digital Elevation Model and should be evaluated on a relative (not an absolute) basis. Relative elevation information between sites of close proximity should be field verified.

HYDROLOGIC INFORMATION

Surface water can act as a hydrologic barrier to groundwater flow. Such hydrologic information can be used to assist the environmental professional in forming an opinion about the impact of nearby contaminated properties or, should contamination exist on the target property, what downgradient sites might be impacted.

Refer to the Physical Setting Source Map following this summary for hydrologic information (major waterways and bodies of water).

FEMA FLOOD ZONE

Flood Plain Panel at Target Property FEMA Source Type

36027C0358E FEMA FIRM Flood data

Additional Panels in search area: FEMA Source Type

36027C0356E FEMA FIRM Flood data 36111C0780E FEMA FIRM Flood data

NATIONAL WETLAND INVENTORY

NWI Quad at Target Property Data Coverage

POUGHKEEPSIE YES - refer to the Overview Map and Detail Map

HYDROGEOLOGIC INFORMATION

Hydrogeologic information obtained by installation of wells on a specific site can often be an indicator of groundwater flow direction in the immediate area. Such hydrogeologic information can be used to assist the environmental professional in forming an opinion about the impact of nearby contaminated properties or, should contamination exist on the target property, what downgradient sites might be impacted.

Site-Specific Hydrogeological Data*:

Search Radius: 1.25 miles Status: Not found

AQUIFLOW®

Search Radius: 1.000 Mile.

EDR has developed the AQUIFLOW Information System to provide data on the general direction of groundwater flow at specific points. EDR has reviewed reports submitted by environmental professionals to regulatory authorities at select sites and has extracted the date of the report, groundwater flow direction as determined hydrogeologically, and the depth to water table.

LOCATION GENERAL DIRECTION

MAP ID FROM TP GROUNDWATER FLOW

Not Reported

GROUNDWATER FLOW VELOCITY INFORMATION

Groundwater flow velocity information for a particular site is best determined by a qualified environmental professional using site specific geologic and soil strata data. If such data are not reasonably ascertainable, it may be necessary to rely on other sources of information, including geologic age identification, rock stratigraphic unit and soil characteristics data collected on nearby properties and regional soil information. In general, contaminant plumes move more quickly through sandy-gravelly types of soils than silty-clayey types of soils.

GEOLOGIC INFORMATION IN GENERAL AREA OF TARGET PROPERTY

Geologic information can be used by the environmental professional in forming an opinion about the relative speed at which contaminant migration may be occurring.

ROCK STRATIGRAPHIC UNIT

GEOLOGIC AGE IDENTIFICATION

Era: Paleozoic Category: Stratified Sequence

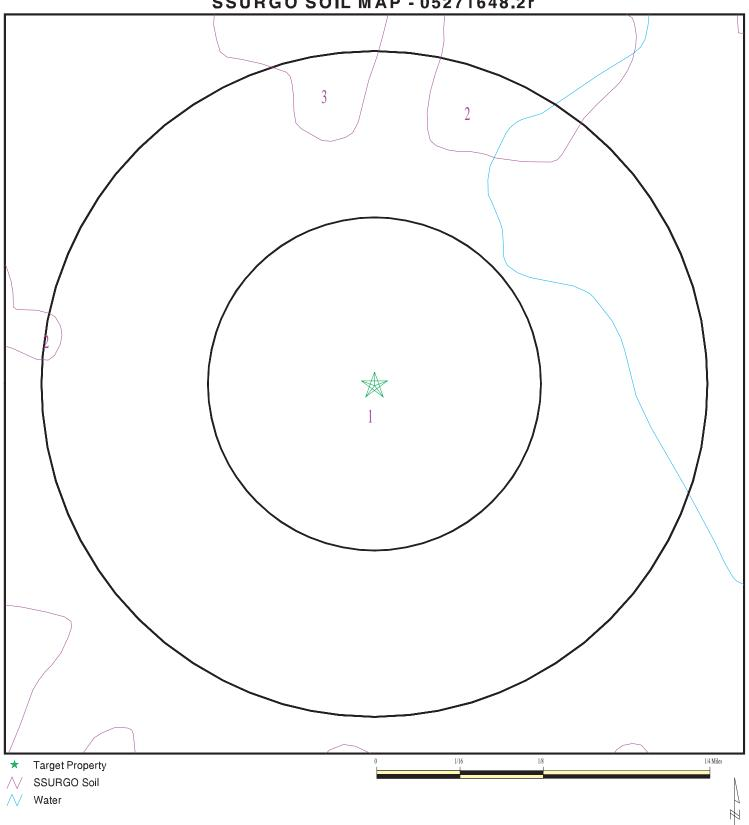
System: Ordovician

Series: Middle Ordovician (Mohawkian)

Code: O2 (decoded above as Era, System & Series)

Geologic Age and Rock Stratigraphic Unit Source: P.G. Schruben, R.E. Arndt and W.J. Bawiec, Geology of the Conterminous U.S. at 1:2,500,000 Scale - a digital representation of the 1974 P.B. King and H.M. Beikman Map, USGS Digital Data Series DDS - 11 (1994).

SSURGO SOIL MAP - 05271648.2r



SITE NAME: 302, 304 and 306 Mill Street ADDRESS: 302, 304 and 306 Mill Street Poughkeepsie NY 12601 LAT/LONG: 41.704348 / 73.925869

CLIENT: WCD Group CONTACT: Erick Salazar INQUIRY #: 05271648.2r

DATE: May 02, 2018 1:27 pm

DOMINANT SOIL COMPOSITION IN GENERAL AREA OF TARGET PROPERTY

The U.S. Department of Agriculture's (USDA) Soil Conservation Service (SCS) leads the National Cooperative Soil Survey (NCSS) and is responsible for collecting, storing, maintaining and distributing soil survey information for privately owned lands in the United States. A soil map in a soil survey is a representation of soil patterns in a landscape. The following information is based on Soil Conservation Service SSURGO data.

Soil Map ID: 1

Soil Component Name: Urban land

Soil Surface Texture: variable

Hydrologic Group: Not reported

Soil Drainage Class: Hydric Status: Unknown

Corrosion Potential - Uncoated Steel: Not Reported

Depth to Bedrock Min: > 0 inches

Depth to Watertable Min: > 0 inches

Soil Layer Information							
	Bou	ndary		Classification		Saturated hydraulic	
Layer	Upper	Lower	Soil Texture Class	AASHTO Group	Unified Soil		Soil Reaction (pH)
1	0 inches	5 inches	variable	Not reported	Not reported	Max: 1.4 Min: 0	Max: Min:

Soil Map ID: 2

Soil Component Name: Udorthents

Soil Surface Texture: gravelly loam

Hydrologic Group: Class A/D - Drained/undrained hydrology class of soils that can be

drained and are classified.

Soil Drainage Class: Well drained

Hydric Status: Not hydric

Corrosion Potential - Uncoated Steel: Moderate

Depth to Bedrock Min: > 0 inches

Depth to Watertable Min: > 137 inches

	Soil Layer Information						
	Boundary			Classification		Saturated hydraulic	
Layer	Upper	Lower	Soil Texture Class	AASHTO Group	Unified Soil	conductivity micro m/sec	Soil Reaction (pH)
1	0 inches	3 inches	gravelly loam	Silt-Clay Materials (more than 35 pct. passing No. 200), Silty Soils.	FINE-GRAINED SOILS, Silts and Clays (liquid limit less than 50%), Lean Clay	Max: 141 Min: 0.42	Max: 7.3 Min: 4.5
2	3 inches	70 inches	very gravelly loam	Silt-Clay Materials (more than 35 pct. passing No. 200), Silty Soils.	FINE-GRAINED SOILS, Silts and Clays (liquid limit less than 50%), Lean Clay	Max: 42 Min: 0.42	Max: 8.4 Min: 4.5

Soil Map ID: 3

Soil Component Name: Dutchess

Soil Surface Texture: silt loam

Hydrologic Group: Class B - Moderate infiltration rates. Deep and moderately deep,

moderately well and well drained soils with moderately coarse

textures.

Soil Drainage Class: Well drained

Hydric Status: Unknown

Corrosion Potential - Uncoated Steel: Low

Depth to Bedrock Min: > 77 inches

Depth to Watertable Min: > 0 inches

	Soil Layer Information							
	Boundary			Classification	Saturated hydraulic			
Layer	Upper	Lower	Soil Texture Class	AASHTO Group	Unified Soil	conductivity micro m/sec	Soil Reaction (pH)	
1	0 inches	7 inches	silt loam	Silt-Clay Materials (more than 35 pct. passing No. 200), Silty Soils.	FINE-GRAINED SOILS, Silts and Clays (liquid limit less than 50%), silt.	Max: 14 Min: 4	Max: 6 Min: 4.5	

	Soil Layer Information						
	Boundary			Classification		Saturated hydraulic	
Layer	Upper	Lower	Soil Texture Class	AASHTO Group	Unified Soil	conductivity micro m/sec	
2	7 inches	27 inches	silt loam	Silt-Clay Materials (more than 35 pct. passing No. 200), Silty Soils.	FINE-GRAINED SOILS, Silts and Clays (liquid limit less than 50%), silt.	Max: 14 Min: 4	Max: 6 Min: 4.5
3	27 inches	85 inches	channery silt loam	Silt-Clay Materials (more than 35 pct. passing No. 200), Silty Soils.	COARSE-GRAINED SOILS, Gravels, Gravels with fines, Silty Gravel	Max: 14 Min: 4	Max: 6.5 Min: 5.1

LOCAL / REGIONAL WATER AGENCY RECORDS

EDR Local/Regional Water Agency records provide water well information to assist the environmental professional in assessing sources that may impact ground water flow direction, and in forming an opinion about the impact of contaminant migration on nearby drinking water wells.

WELL SEARCH DISTANCE INFORMATION

DATABASE SEARCH DISTANCE (miles)

Federal USGS 1.000

Federal FRDS PWS Nearest PWS within 1 mile

State Database 1.000

FEDERAL USGS WELL INFORMATION

WELL ID	LOCATION FROM TP	
USGS40000846877	1/8 - 1/4 Mile WSW	
USGS40000846876	1/8 - 1/4 Mile WSW	
USGS40000846728	1/2 - 1 Mile SW	
USGS40000847101	1/2 - 1 Mile NNE	
USGS40000846858	1/2 - 1 Mile ESE	
	USGS40000846877 USGS40000846876 USGS40000846728 USGS40000847101	

FEDERAL FRDS PUBLIC WATER SUPPLY SYSTEM INFORMATION

MAP ID WELL ID FROM TP

FEDERAL FRDS PUBLIC WATER SUPPLY SYSTEM INFORMATION

3 INTOO02120 1/4 - 1/2 IVIIIe 3

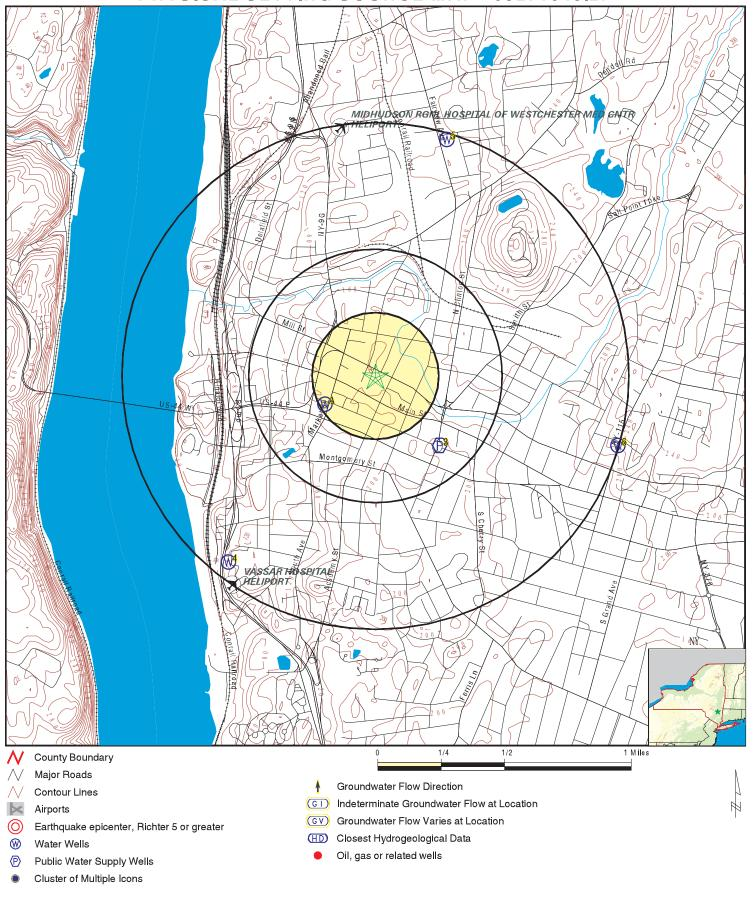
Note: PWS System location is not always the same as well location.

STATE DATABASE WELL INFORMATION

LOCATION MAP ID WELL ID FROM TP

No Wells Found

PHYSICAL SETTING SOURCE MAP - 05271648.2r



SITE NAME: 302, 304 and 306 Mill Street ADDRESS: 302, 304 and 306 Mill Street

LAT/LONG:

Poughkeepsie NY 12601 41.704348 / 73.925869

WCD Group CLIENT: CONTACT: Erick Salazar INQUIRY#: 05271648.2r

DATE: May 02, 2018 1:27 pm

GEOCHECK®-PHYSICAL SETTING SOURCE MAP FINDINGS

Map ID Direction Distance Elevation		Database	EDR ID Number
A1 WSW 1/8 - 1/4 Mile Lower	Click here for full text details	FED USGS	USGS40000846877
A2 WSW 1/8 - 1/4 Mile Lower	Click here for full text details	FED USGS	USGS40000846876
3 SE 1/4 - 1/2 Mile Higher	Click here for full text details	FRDS PWS	NY0002120
4 SW 1/2 - 1 Mile Lower	Click here for full text details	FED USGS	USGS40000846728
5 NNE 1/2 - 1 Mile Higher	Click here for full text details	FED USGS	USGS40000847101
6 ESE 1/2 - 1 Mile Higher	Click here for full text details	FED USGS	USGS40000846858

GEOCHECK®- PHYSICAL SETTING SOURCE MAP FINDINGS RADON

AREA RADON INFORMATION

State Database: NY Radon

Radon Test Results

County	Town	Num Tests	Avg Result	Geo Mean	Max Result
DUTCHESS	FISHKILL	129	4.88	2.87	31.3
DUTCHESS	HYDE PARK	215	6.22	4.29	33.3
DUTCHESS	LA GRANGE	231	8.59	4.84	135.2
DUTCHESS	MILAN	18	7.69	5.14	29.1
DUTCHESS	NORTHEAST	16	9.1	4.91	30.2
DUTCHESS	PAWLING	67	4.58	2.95	27.8
DUTCHESS	PINE PLAINS	40	16.05	8.57	69.1
DUTCHESS	PLEASANT VALLEY	131	9.07	5.59	36.6
DUTCHESS	POUGHKEEPSIE	1,078	5.51	3.42	96.4
DUTCHESS	RED HOOK	133	7.57	4.03	120.9
DUTCHESS	RHINEBECK	123	6.55	4.38	34.9
DUTCHESS	STANFORD	56	8.29	4.86	57.5
DUTCHESS	UNION VALE	57	10.31	6.06	62.6
DUTCHESS	WAPPINGER	121	4.04	2.73	18.7
DUTCHESS	WASHINGTON	66	9.16	4.93	56.1
DUTCHESS	AMENIA	25	10.25	6.26	44.8
DUTCHESS	BEACON	56	4.65	2.75	21.2
DUTCHESS	BEEKMAN	95	8.97	5.37	86.2
DUTCHESS	CLINTON	65	9.26	5.55	66.4
DUTCHESS	DOVER	34	10.44	4.98	49.9
DUTCHESS	E. FISHKILL	345	7.61	4.62	71.6

Federal EPA Radon Zone for DUTCHESS County: 1

Note: Zone 1 indoor average level > 4 pCi/L.

: Zone 2 indoor average level >= 2 pCi/L and <= 4 pCi/L.

: Zone 3 indoor average level < 2 pCi/L.

Federal Area Radon Information for DUTCHESS COUNTY, NY

Number of sites tested: 186

Area	Average Activity	% <4 pCi/L	% 4-20 pCi/L	% >20 pCi/L
Living Area	1.690 pCi/L	80%	20%	0%
Basement	3.630 pCi/L	56%	38%	6%

PHYSICAL SETTING SOURCE RECORDS SEARCHED

TOPOGRAPHIC INFORMATION

USGS 7.5' Digital Elevation Model (DEM)

Source: United States Geologic Survey

EDR acquired the USGS 7.5' Digital Elevation Model in 2002 and updated it in 2006. The 7.5 minute DEM corresponds to the USGS 1:24,000- and 1:25,000-scale topographic quadrangle maps. The DEM provides elevation data with consistent elevation units and projection.

Source: U.S. Geological Survey

HYDROLOGIC INFORMATION

Flood Zone Data: This data was obtained from the Federal Emergency Management Agency (FEMA). It depicts 100-year and 500-year flood zones as defined by FEMA. It includes the National Flood Hazard Layer (NFHL) which incorporates Flood Insurance Rate Map (FIRM) data and Q3 data from FEMA in areas not covered by NFHL.

Source: FEMA

Telephone: 877-336-2627

Date of Government Version: 2003, 2015

NWI: National Wetlands Inventory. This data, available in select counties across the country, was obtained by EDR in 2002, 2005 and 2010 from the U.S. Fish and Wildlife Service.

State Wetlands Data: Freshwater Wetlands

Source: Department of Environmental Conservation

Telephone: 518-402-8961

HYDROGEOLOGIC INFORMATION

AQUIFLOW^R Information System

Source: EDR proprietary database of groundwater flow information

EDR has developed the AQUIFLOW Information System (AIS) to provide data on the general direction of groundwater flow at specific points. EDR has reviewed reports submitted to regulatory authorities at select sites and has extracted the date of the report, hydrogeologically determined groundwater flow direction and depth to water table information.

GEOLOGIC INFORMATION

Geologic Age and Rock Stratigraphic Unit

Source: P.G. Schruben, R.E. Arndt and W.J. Bawiec, Geology of the Conterminous U.S. at 1:2,500,000 Scale - A digital representation of the 1974 P.B. King and H.M. Beikman Map, USGS Digital Data Series DDS - 11 (1994).

STATSGO: State Soil Geographic Database

Source: Department of Agriculture, Natural Resources Conservation Service (NRCS)

The U.S. Department of Agriculture's (USDA) Natural Resources Conservation Service (NRCS) leads the national Conservation Soil Survey (NCSS) and is responsible for collecting, storing, maintaining and distributing soil survey information for privately owned lands in the United States. A soil map in a soil survey is a representation of soil patterns in a landscape. Soil maps for STATSGO are compiled by generalizing more detailed (SSURGO) soil survey maps.

SSURGO: Soil Survey Geographic Database

Source: Department of Agriculture, Natural Resources Conservation Service (NRCS)

Telephone: 800-672-5559

SSURGO is the most detailed level of mapping done by the Natural Resources Conservation Service, mapping scales generally range from 1:12,000 to 1:63,360. Field mapping methods using national standards are used to construct the soil maps in the Soil Survey Geographic (SSURGO) database. SSURGO digitizing duplicates the original soil survey maps. This level of mapping is designed for use by landowners, townships and county natural resource planning and management.

PHYSICAL SETTING SOURCE RECORDS SEARCHED

LOCAL / REGIONAL WATER AGENCY RECORDS

FEDERAL WATER WELLS

PWS: Public Water Systems

Source: EPA/Office of Drinking Water

Telephone: 202-564-3750

Public Water System data from the Federal Reporting Data System. A PWS is any water system which provides water to at least 25 people for at least 60 days annually. PWSs provide water from wells, rivers and other sources.

PWS ENF: Public Water Systems Violation and Enforcement Data

Source: EPA/Office of Drinking Water

Telephone: 202-564-3750

Violation and Enforcement data for Public Water Systems from the Safe Drinking Water Information System (SDWIS) after August 1995. Prior to August 1995, the data came from the Federal Reporting Data System (FRDS).

USGS Water Wells: USGS National Water Inventory System (NWIS)

This database contains descriptive information on sites where the USGS collects or has collected data on surface water and/or groundwater. The groundwater data includes information on wells, springs, and other sources of groundwater.

STATE RECORDS

New York Public Water Wells

Source: New York Department of Health

Telephone: 518-458-6731

OTHER STATE DATABASE INFORMATION

Oil and Gas Well Database

Department of Environmental Conservation

Telephone: 518-402-8072

These files contain records, in the database, of wells that have been drilled.

RADON

State Database: NY Radon Source: Department of Health Telephone: 518-402-7556 Radon Test Results

Area Radon Information Source: USGS

Telephone: 703-356-4020

The National Radon Database has been developed by the U.S. Environmental Protection Agency

(USEPA) and is a compilation of the EPA/State Residential Radon Survey and the National Residential Radon Survey. The study covers the years 1986 - 1992. Where necessary data has been supplemented by information collected at private sources such as universities and research institutions.

EPA Radon Zones Source: EPA

Telephone: 703-356-4020

Sections 307 & 309 of IRAA directed EPA to list and identify areas of U.S. with the potential for elevated indoor

radon levels.

OTHER

Airport Landing Facilities: Private and public use landing facilities

Source: Federal Aviation Administration, 800-457-6656

Epicenters: World earthquake epicenters, Richter 5 or greater

Source: Department of Commerce, National Oceanic and Atmospheric Administration

Earthquake Fault Lines: The fault lines displayed on EDR's Topographic map are digitized quaternary faultlines, prepared

in 1975 by the United State Geological Survey

PHYSICAL SETTING SOURCE RECORDS SEARCHED

STREET AND ADDRESS INFORMATION

© 2015 TomTom North America, Inc. All rights reserved. This material is proprietary and the subject of copyright protection and other intellectual property rights owned by or licensed to Tele Atlas North America, Inc. The use of this material is subject to the terms of a license agreement. You will be held liable for any unauthorized copying or disclosure of this material.



APPENDIX G

Scope of Services



Phase I Environmental Site Assessment Scope of Services

Task 1.0 Description of Subject Property and Surrounding Area Physical Settings

- 1.1 Description of property location, topography, geology, hydrogeology, surface hydrology and wetlands
- 1.2 Identification of adjoining and surrounding area properties

Task 2.0 Historic Investigation (Review of Applicable, Reasonably Ascertainable Sources)

- 2.1 Review of historic maps and plans (to the earliest date of available maps)
- 2.2 Review of aerial photographs
- 2.3 Review of local records (e.g., building department), including cursory ownership information and City Directories, if applicable.
- 2.4 Interviews with User, Key Site Manager, and other knowledgeable individuals
- 2.5 Review of User or property owner provided documents and/or analytical results

Task 3.0 Federal and State Regulatory Agency Records Review

- 3.1 Review of ASTM-required federal, state, and/or tribal databases at required search distances and analysis of the relationship of each Site (e.g., upgradient, downgradient) to the Subject Property;
 - Federal NPL (1.0 mile) and delisted NPL sites (0.5 mile)
 - Federal CERCLIS list and CERCLIS NFRAP site list (0.5 mile)
 - Federal RCRA CORRACTS facilities list (1.0 mile)
 - Federal RCRA non-CORRACTS TSD facilities list (0.5 mile)
 - Federal RCRA generators list (subject/adjoining properties)
 - Federal ERNS list (subject property)
 - Federal, state, and tribal institutional control/engineering control registries (subject property)
 - State- and tribal-equivalent NPL (1.0 mile)
 - State- and tribal-equivalent CERCLIS (0.5 mile)
 - State and tribal Brownfield and voluntary cleanup sites (0.5 mile)
 - State and tribal leaking storage tank lists (0.5 mile)
 - State (including locally administered) and tribal registered storage tank lists (subject/adjoining)
 - State and tribal landfill and/or solid waste disposal site lists (0.5 mile)
 - NYC E-Designation List
- 3.2 Review of additional federal and state environmental databases:
 - State spill file records (0.5 mile)
 - State MOSF list (0.5 mile)
 - State radon data (by local municipality as available)
 - Federal and state wastewater discharge permits (subject/adjoining properties)
- 3.3 Interviews (as applicable) with government representative regarding regulatory compliance

Task 4.0 Physical Inspection

- 4.1 Inspection of property and structures for potential contamination and contaminant sources, including:
 - Hazardous/medical/radioactive waste storage and disposal areas
 - Petroleum and/or chemical storage (including tanks and associated piping)
 - Spatial extent and current condition of suspect asbestos-containing materials (ACM), suspect lead-based paint (LBP) and mold
 - Site conditions that may indicate the potential for radon and lead in drinking water
 - If ACM or LBP is identified as presumed or suspect, provide estimates of the quantity of such material and costs for abasement to the extent feasible.
 - Wastewater and stormwater discharge systems
 - Equipment potentially containing polychlorinated biphenyls (PCBs)
- 4.2 Inspection of property for the following:
 - Presence of contamination (e.g., debris, soil staining)
 - Evidence of prior structures and uses
 - Unusual or man-made topographical formations (e.g., berms, sinkholes)
 - On-site surface water quality
 - · Evidence and location of wells
 - Vegetative stress
- 4.3 Identification of overt on-site sensitive environmental receptors (e.g., wetlands)
- 4.4 Limited inspection of adjoining and nearby properties for:
 - · Potential off-site sources of contamination
 - Sensitive environmental receptors
- 4.5 If appropriate, interviews with owners/tenants/operators and other available knowledgeable individuals present during physical inspection

Task 5.0 Preparation of Written Summary Report

- 5.1 Summary of findings of Tasks 1.0 through 4.0
- 5.2 Identification of any Recognized Environmental Conditions and/or other potential concerns
- 5.3 Conclusions and Recommendations, including any specific additional investigatory or remedial work
- 5.4 Production and transmission of the final Phase I ESA to Client in PDF format, and hard copy if requested.



APPENDIX H

Qualifications of Environmental Professionals



Paul H. Ciminello, QEP

EXECUTIVE VICE PRESIDENT PCIMINELLO @WCDGROUP.COM

EDUCATION

Master of Environmental Management, 1986
School of the Environment, Duke University, Durham, North Carolina

Master of Arts in Public Policy Sciences, 1986

Institute of Policy Sciences and Public Affairs, Duke University, Durham, North Carolina

Bachelor of Arts, 1980

Tufts University, Medford, Massachusetts

CERTIFICATIONS AND TRAINING

Qualified Environmental Professional (QEP), Institute of Professional Environmental Practice (Cert. Number 08130024)

In compliance with OSHA Hazardous Materials Safety (29 CFR 1910) requirements (updated 2012) Certified Air Quality Specialist, Environmental Assessment Association, 2007

Certified Environmental Manager, Environmental Assessment Association, 2006

NJ Dept. of Environmental Protection Licensed Subsurface Evaluator (License Number: 0014686)

NYS Dept. of Labor Certified Asbestos Building Inspector (Cert. Number: AH92-14884)

NYS Department of State, Division of Licensing Services, Real Estate Instructor

PROFESSIONAL EXPERIENCE

Executive Vice President, WCD Group, LLC

President, Ecosystems Strategies, Inc., Poughkeepsie, New York

2017 to present 1992 to 2016

Coordinates corporate strategic planning, financial management and marketing activities. Oversees corporate work on state and federal superfund sites and manages education/training services. Responsible for technical services in areas of pollution prevention, contaminant delineation and site remediation. Twenty-five years experience in the investigation and remediation of organic and inorganic contamination at commercial and residential properties. Major recent projects of relevance include:

- Irvington Waterfront Park (Irvington, NY): Project Manager for site investigation and remedial design of abandoned industrial riverfront properties. Documented soil and groundwater contamination and designed remediation including soil removal and site capping. Project completed in 2000; project awarded the 2000 Gold Medal Award by Consulting Engineers Council of New York State.
- Greyston Bakery Site (Yonkers, NY): Project Manager for site investigation and remedial
 design of former manufactured gas plant site for future use as a bakery. Documented soil,
 groundwater and soil gas contamination. Remedial systems included installations of a
 DNAPL collection system, a barrier layer, a subslab depressurization system under the
 building, and groundwater monitoring. Project completed in 2004.
- 400 Block Redevelopment (Poughkeepsie, NY): Project Manager for site investigation and remedial design of multi-use industrial development property (boiler repair, clothing manufacturer, auto repair) for future retail/residential use. Documented soil (petroleum, PCBs, metals) and groundwater (petroleum) contamination. Remedial systems include: soil (and tank) removal, installation of a barrier, and groundwater monitoring. Project completed in 2006.



Resume of Paul H. Ciminello

Page 2 of 3

- Prospect Court Housing Site (Bronx, NY): Project Manager for site investigation and remediation of a former gas station/auto repair facility. Documented contamination included both dissolved and free-phase petroleum hydrocarbons, dissolved halogenated solvents, and metals contamination in soil. Remedial systems consisted of In-Situ Chemical Oxidation, soil excavation, vapor interception systems, and on-going groundwater monitoring. Project secured Certificate of Completion from the NYSDEC in December 2012 and received the "Brownfield Innovation Award" from the New York City Brownfield Partnership in 2013.
- Parkview Commons Site (Bronx, NY): Project Manager for site investigation and remedial design of former gas station/auto repair facility for future use as a residential/commercial building. Certificate of Completion was secured from the NYSDEC in 2007.

<u>Senior Hazardous Waste Specialist</u>, U.S. Hydrogeologic, Inc., Poughkeepsie, New York 1986 to 1992 Supervisor for corporate hazardous and solid waste investigatory and remedial services. Major projects included:

- Coordination of subsurface investigations at a New York State Superfund site (former industrial facility); project manager in charge of site reclassification (delisted as of January, 1991).
- Coordination of petroleum storage tank management plan for Dutchess County (NY)
 Department of Public Works, including an assessment of regulatory compliance, product utilization and physical conditions of more than 100 tanks at over 20 facilities.

<u>Adjunct Professor</u>, (various institutions)

1991 to Present

Dutchess Community College, Poughkeepsie, New York (1991-1996) Marist College, Poughkeepsie, New York (1999-present) Vassar College, Poughkeepsie, New York (2007, 2013)

Courses: Macroeconomics, Environmental Economics (DCC)
Introduction to Environmental Issues (Marist)
Environmental Geology Seminar in Environmental Investigation
and Remediation (Vassar)

Policy Intern, Southern Growth Policies Board, North Carolina

1985

Prepared several in-depth and short analyses of environmental and economic issues, with specific concern for their impact on Southern state policies. Analyses included: hazardous waste facility setting policies and environmental impacts of "high tech" industries on host communities.

Research Assistant, University of Oregon, Eugene, Oregon

1983

Analyzed (with Dr. John Baldwin, Chairman of the Department of Planning, Public Policy and Management, U. of Oregon) the "Oregon Riparian Tax Incentive Program". Designed survey, conducted interviews and analyzed data. Summary paper with programmatic recommendations, was presented at the Annual Conference of the National Association of Environmental Educators.

PRESENTATIONS

- "Environmental Risks in Lending", Training for Hudson Valley Federal Credit Union, February 2014
- "Environmental Risks in Lending" Training Session for Pawling Savings Bank employees, December 18 and 19, 1989; and July 1, 1993.
- "Identifying Environmental Concerns in Appraisals", Workshops for Lakewood Appraisal Corporation, October, and November, 1989 and April, 1990.
- "State and Local Groundwater Protection Strategies", Annual meeting of the New York State Association of Towns, February, 1990.
- "Environmental Audits on Orchards and Agricultural Properties", Resource Education Institute, Inc., Real Estate Site Assessment and Environmental Audits Conference, December 4, 1990.
- "Environmental Audits on Orchards and Agricultural Properties", National Water Well Association Annual Conference, July 29-31, 1991.

Resume of Paul H. Ciminello

Page 3 of 3

- "Principles of Environmental Economics for Ground Water Professionals", National Groundwater Association Outdoor Action Conference, May 27, 1993.
- "Impact of Environmental Liabilities on Real Estate Transactions", a NYS Department of Education approved course for licensed real estate professionals, March 1995; April 1995; May 1995; October 1995.
- "Brownfields Redevelopment in New York: A Discussion of Two Case Studies", New England Environmental Conference 1996, March, 1996.
- "Quantifying Environmental Liabilities", a NYS Department of Education approved course for licensed real estate professionals, March 1997.
- "Environmental Assessments in Urban Settings", Vassar College, Fall 1999 and Fall 2000.
- "Navigating Property Contaminant Problems", Land Trust Alliance Rally 2001, Oct 2001.

ARTICLES

Ciminello, P. 1993. A Primer on Petroleum Bulk Storage Tanks and Petroleum Contamination of Property, <u>ASHI Technical Journal</u>, Volume 3, No. 1

Ciminello, P. 1991. <u>Environmental Audits</u> on Orchard and Other Agricultural Properties, Proceedings of the National Water Well Association Annual Conference

Ciminello, P. 1991. Property Managers Should Carefully Examine Current Fuel Storage Practices, NYS Real Estate Journal, Vol. 3, No. 9

Ciminello, P. 1991. New DEC Regulations Affect Development of Agricultural Lands, NYS Real Estate Journal, Vol. 3, No. 6

Ciminello, P., Hodges-Copple, J. 1986. Managing Toxic Risks From High Tech Manufacturing, Growth and Environmental Management Series (Southern Growth Policies Board)

Ciminello, P. 1986. State Assistance in Financing Water Treatment Facilities, <u>Growth and Environmental Management Series</u> (Southern Growth Policies Board)

Ciminello, P. 1985. Plants Amid Plantings: The Future Role of Environmental Factors in Business Climate Ratings, <u>Southern Growth ALERT</u> (Southern Growth Policies Board)

Ciminello, P., J. Baldwin, N. Duhnkrack, 1984, An Incentive Approach to Riparian Lands Conservation, <u>Monographs in Environmental Education and Environmental Studies</u> (North American Association of Environmental Educators)

PROFESSIONAL AFFILIATIONS

American Water Resources Association National Groundwater Association Hazardous Materials Control Research Institute Environmental Assessment Association

ADDITIONAL INFORMATION

Member, Dutchess County (NY) Youth Board (1987-1992); Chairman, 1992

Member, City of Poughkeepsie (NY) School District Ad Hoc Committee on Teen Parents and Pregnancy Prevention (1991)

Member, City of Poughkeepsie School District Budget Advisory Committee (1994 to 2000) Member, City of Poughkeepsie PTA and Middle School Building Level Team



Scott Spitzer

Director of Environmental Investigations sspitzer@wcdgroup.com

PROFESSIONAL EXPERIENCE

<u>Director of Environmental Investigations</u>, WCD Group, LLC, Poughkeepsie, NY Director of Environmental Investigations, Ecosystems Strategies, Poughkeepsie, NY

2017 - Present 2013 - 2017

Management and quality review of environmental site assessments, technical environmental investigations, and remedial projects including Brownfield sites. Conducts research to obtain field and regulatory information about the environmental status of a designated area. Reviews all documents prepared by WCD Poughkeepsie Office to ensure consistency and technical accuracy. Responsibilities associated with the preparation of site assessments include: investigating site histories, conducting facility inspections, reviewing regulatory agency records, documenting facility compliance with relevant State and Federal regulations, and preparing reports. Management of complex technical environmental investigations (including sites currently on the NYSDEC Registry of Inactive Hazardous Waste Sites), including coordinating subcontractors, overseeing fieldwork, designing and implementing sampling plans, preparing technical reports, and interfacing with regulatory agency personnel.

Senior Project Manager, Long-Form Reports, The 451 Group, Inc., New York, NY

2008-2011

Managed the production of over 150 technical white papers.

Senior Project Manager, Ecosystems Strategies, Inc., Poughkeepsie, NY

2001 - 2008

- Conducted Environmental Site Investigations and prepared final site assessment reports.
 Over 300 Investigations and Final Reports completed as lead manager.
- Investigated site histories.
- Conducted facility inspections.
- Reviewed regulatory agency records.
- Documented facility compliance with relevant State and Federal regulations.
- Conducted Phase II Technical Environmental Investigations and prepared technical reports.
- Researched field and regulatory information.
- Managed tank removals.
- Coordinated subcontractors.
- Oversaw fieldwork and handled collection of material, soil and water samples.

Select Projects

Scenic Hudson Land Trust, Inc., Beacon Waterfront Project, Beacon, NY

ESI conducted soil and groundwater investigations on a former MOSF and adjacent scrap yard. Projects involved soil remediation of both petroleum and PCB-contaminated soils and long-term groundwater monitoring. Both projects were classified as Voluntary Clean-Up projects by the NYSDEC and closure status was attained.

Sakmann Restaurant Corporation Site, Fort Montgomery, NY

Conducted Phase I Environmental Site Assessment and Phase II Subsurface Investigations for former filling station and automotive repair garage contaminated by solvent and waste-oil discharges to an on-site drywell.

Resume of Scott Spitzer

Page 2 of 2

Designed and implemented a sampling plan for soils impacted by chlorinated hydrocarbons, petroleum, and metals. Created Workplan (in coordination with the NYSDEC Voluntary Cleanup Program) for remediation of on-site contamination and long-term sampling of on-site groundwater monitoring wells.

Staten Island Marina Site, Staten Island, NY

Conducted Phase I Environmental Site Assessment and Phase II Subsurface Investigation for an active marine facility engaged in boat painting and engine maintenance activities. Coordinated the delineation of metals contamination over a three-acre area and analyzed potential impacts from on-site fill materials. Submitted remedial and budgetary analysis in support of regulatory agency approval for conversion of boatyard into a public park.

Octagon House Development Site, Roosevelt Island, NY

Conducted Phase I Environmental Site Assessment and Phase II Subsurface Investigations at the former site of a large, urban hospital. Interpreted the results of geotechnical studies, extended test pits, and conducted extensive soil sampling, to document subsurface soil conditions in support of client's application to the U.S. Housing and Urban Development Agency (HUD). Created Workplan (in coordination with the NYCDEP Office of Environmental Planning and Assessment) for site-wide remediation of contaminated soils and secured NYCDEP approval for site remediation as required by HUD.

Camp Glen Gray Boy Scout Facility, Mahwah, NJ

Conducted Phase I Environmental Site Assessment and Phase II Subsurface Investigations at an approximately 800-acre campground containing numerous structures. Documented subsurface soil conditions at the locations of aboveground and underground storage tanks, and delineated lead contamination at a former firing range. Assisted in design and implementation of remediation plans for removal of petroleum and lead contaminated soils, and obtained NJDEP approvals.

EDUCATION

SUNY at Stony Brook, Bachelor of Science - Biology, SUNY at Stony Brook SUNY at Purchase, extensive studies in Environmental Science May 1992

PROFESSIONAL CERTIFICATIONS

OSHA Hazardous Waste Site Operations and Emergency Response (HAZWOPER) – 40 hr