### **DECISION DOCUMENT**

HPS Parcel G
Brownfield Cleanup Program
Long Island City, Queens County
Site No. C241226
November 2019



Prepared by
Division of Environmental Remediation
New York State Department of Environmental Conservation

### **DECLARATION STATEMENT - DECISION DOCUMENT**

# HPS Parcel G Brownfield Cleanup Program Long Island City, Queens County Site No. C241226 November 2019

#### **Statement of Purpose and Basis**

This document presents the remedy for the HPS Parcel G site, a brownfield cleanup site. The remedial program was chosen in accordance with the New York State Environmental Conservation Law and Title 6 of the Official Compilation of Codes, Rules and Regulations of the State of New York (6 NYCRR) Part 375.

This decision is based on the Administrative Record of the New York State Department of Environmental Conservation (the Department) for the HPS Parcel G site and the public's input to the proposed remedy presented by the Department.

#### **Description of Selected Remedy**

The elements of the selected remedy are as follows:

#### 1. Remedial Design

A remedial design program will be implemented to provide the details necessary for the construction, operation, optimization, maintenance, and monitoring of the remedial program. Green remediation principles and techniques will be implemented to the extent feasible in the design, implementation, and site management of the remedy as per DER-31. The major green remediation components are as follows;

- Considering the environmental impacts of treatment technologies and remedy stewardship over the long term;
- Reducing direct and indirect greenhouse gases and other emissions;
- Increasing energy efficiency and minimizing use of non-renewable energy;
- Conserving and efficiently managing resources and materials;
- Reducing waste, increasing recycling and increasing reuse of materials which would otherwise be considered a waste;
- Maximizing habitat value and creating habitat when possible;
- Fostering green and healthy communities and working landscapes which balance ecological, economic and social goals; and
- Integrating the remedy with the end use where possible and encouraging green and sustainable re-development.
- Additionally, to incorporate green remediation principles and techniques to the extent feasible in the future development at this site, any future on-site buildings will include, at

a minimum, a 20-mil vapor barrier/waterproofing membrane on the foundation to improve energy efficiency as an element of construction.

#### 2. Excavation

Excavation and off-site disposal of all on-site soils which exceed the soil cleanup objectives (SCOs) for restricted residential use, or which exceed the SCOs for the protection of groundwater, as defined by 6 NYCRR Part 375-6.8 for those contaminants found in site groundwater above standards from the upper 15 feet in the central portion of the site where a basement will be constructed to achieve a Track 2 remedy. The remainder of the site will have limited excavation and a cover system to achieve a Track 4 remedy.

Approximately 8,000 cubic yards of contaminated soil will be removed from the site.

#### 3. Backfill

Clean fill meeting the requirements of 6 NYCRR Part 375-6.7(d) will be brought in to replace the excavated soil and establish the designed grades at the site.

#### 4. Groundwater Extraction & Treatment

Dewatering at the site will be required to enable the excavation and subgrade work. Contaminated groundwater from dewatering operations will be treated as necessary prior to discharge to the municipal sewer system.

#### 5. Cover System

A site cover will be required to allow for restricted residential use of the site in the Track 4 areas where the upper two feet of exposed surface soil will exceed the applicable soil cleanup objectives (SCOs). Where a soil cover is to be used it will be a minimum of two feet of soil placed over a demarcation layer, with the upper six inches of soil of sufficient quality to maintain a vegetative layer. Soil cover material, including any fill material brought to the site, will meet the SCOs for cover material for the use of the site as set forth in 6 NYCRR Part 375-6.7(d). Substitution of other materials and components may be allowed where such components already exist or are a component of the tangible property to be placed as part of site redevelopment. Such components may include, but are not necessarily limited to: pavement, concrete, paved surface parking areas, sidewalks, building foundations and building slabs.

#### 6. Institutional Controls

Imposition of an institutional control in the form of an environmental easement for the controlled property which will:

- require the remedial party or site owner to complete and submit to the Department a periodic certification of institutional and engineering controls in accordance with Part 375-1.8 (h)(3);
- allow the use and development of the controlled property for restricted residential use as defined by Part 375-1.8(g), although land use is subject to local zoning laws;
- restrict the use of groundwater as a source of potable or process water, without necessary water quality treatment as determined by the NYSDOH or NYCDOH; and
- require compliance with the Department approved Site Management Plan.

#### 7. Site Management Plan

A Site Management Plan is required, which includes the following:

- a. an Institutional and Engineering Control Plan that identifies all use restrictions and engineering controls for the site and details the steps and media-specific requirements necessary to ensure the following institutional and/or engineering controls remain in place and effective:
  - Institutional Controls: The Environmental Easement discussed above.
  - Engineering Controls: The Cover System discussed above.

This plan includes, but may not be limited to:

- an Excavation Plan which details the provisions for management of future excavations in areas of remaining contamination;
- descriptions of the provisions of the environmental easement including any land use and groundwater use restrictions;
- a provision for evaluation of the potential for soil vapor intrusion for any occupied buildings on the site, including provision for implementing actions recommended to address exposures related to soil vapor intrusion;
- a provision that should a building foundation or building slab be removed in the future, a cover system consistent with that described in Paragraph 6 above will be placed in any areas where the upper two feet of exposed surface soil exceed the applicable soil cleanup objectives (SCOs);
- provisions for the management and inspection of the identified engineering controls;
- maintaining site access controls and Department notification; and
- the steps necessary for the periodic reviews and certification of the institutional and/or engineering controls.
- b. A Monitoring Plan to assess the performance and effectiveness of the remedy. The plan includes, but may not be limited to:
  - monitoring for vapor intrusion for any buildings on the site, as may be required by the Institutional and Engineering Control Plan discussed above.

#### **Declaration**

The remedy conforms with promulgated standards and criteria that are directly applicable, or that are relevant and appropriate and takes into consideration Department guidance, as appropriate. The remedy is protective of public health and the environment.

November 26, 2019	Ad WB-K
Date	Gerard Burke, Director Remedial Bureau B

### **DECISION DOCUMENT**

HPS Parcel G Long Island City, Queens County Site No. C241226 November 2019

#### **SECTION 1: SUMMARY AND PURPOSE**

The New York State Department of Environmental Conservation (the Department), in consultation with the New York State Department of Health (NYSDOH), has selected a remedy for the above referenced site. The disposal of contaminants at the site has resulted in threats to public health and the environment that would be addressed by the remedy. The disposal or release of contaminants at this site, as more fully described in this document, has contaminated various environmental media. Contaminants include hazardous waste and/or petroleum.

The New York State Brownfield Cleanup Program (BCP) is a voluntary program. The goal of the BCP is to enhance private-sector cleanups of brownfields and to reduce development pressure on "greenfields." A brownfield site is real property, the redevelopment or reuse of which may be complicated by the presence or potential presence of a contaminant.

The Department has issued this document in accordance with the requirements of New York State Environmental Conservation Law and 6 NYCRR Part 375. This document is a summary of the information that can be found in the site-related reports and documents.

#### **SECTION 2: CITIZEN PARTICIPATION**

The Department seeks input from the community on all remedies. A public comment period was held, during which the public was encouraged to submit comment on the proposed remedy. All comments on the remedy received during the comment period were considered by the Department in selecting a remedy for the site. Site-related reports and documents were made available for review by the public at the following document repositories:

DECInfo Locator - Web Application <a href="https://gisservices.dec.ny.gov/gis/dil/index.html?rs=C241226">https://gisservices.dec.ny.gov/gis/dil/index.html?rs=C241226</a>

Queens Public Library Court Square 25-01 Jackson Avenue Long Island City, NY 11101 Phone: 718-937-2790

Queens Community Board 2

Attn: Debra Markell Kleinert

43-22 50th Street woodside, NY 11377 Phone: (718) 533-8773

#### **Receive Site Citizen Participation Information By Email**

Please note that the Department's Division of Environmental Remediation (DER) is "going paperless" relative to citizen participation information. The ultimate goal is to distribute citizen participation information about contaminated sites electronically by way of county email listservs. Information will be distributed for all sites that are being investigated and cleaned up in a particular county under the State Superfund Program, Environmental Restoration Program, Brownfield Cleanup Program and Resource Conservation and Recovery Act Program. We encourage the public to sign up for one or more county listservs at http://www.dec.ny.gov/chemical/61092.html

#### **SECTION 3: SITE DESCRIPTION AND HISTORY**

Location: The site is identified as a portion of Queens Tax Block 6, Lot 20 and is bounded by 2nd Street to the north, a kayak launch to the east, a park to the west and south, and Newtown Creek farther south. The site is part of the Hunter's Point South Project Area (HPSPA), which includes creation of new infrastructure, roadways, and public open space by New York City Economic Development Corporation (NYCEDC) in support of a mixed-use affordable housing development.

Site Features: The site is an approximately 0.46-acre, vacant, unpaved lot surrounded by chainlink fence.

Current Zoning and Land Use: The site is zoned R10 (residential). R10 districts are high-density districts that permit a wide range of building types including towers. The area surrounding the site consists of a mix of industrial and commercial properties. The nearest residential area is approximately 1,400 feet north of the site. To the south, across Newtown Creek, the nearest residential area is approximately 900 feet away.

Past Use of the Site: The site has had industrial uses since the late 19th century when it was depicted on Sanborn Maps as a storage building for a dock yard and dry dock operation along Newtown Creek. From 1915 through 1924 the parcel was part of a lumber yard. Beginning in the 1930s, the parcel was part of a larger area developed as a sugar refinery, which expanded operations to cover the entire site and immediately surrounding properties through 1962. The refinery included large warehouses, a boiler house with four boilers and coal conveyors to Newtown Creek, and an incinerator and ash pit to the south of the site. The sugar refinery property was transferred to a newspaper publisher in 1965, and around this time the refinery was demolished. The site remained vacant until the 1970s. The eastern portion of the former refinery, including the footprint of the site, was developed with a newspaper publishing plant and associated parking from the mid-1970s through 2003. From 1974 through 1986, the Sanborn maps indicate an area of this parking lot was used for storage of solvents within an earthen berm. The maps depict three 10,000-gallon and one 4,000-gallon tanks in this area, which are likely associated with the printing operation at the site.

Site Geology & Hydrogeology: The land surface elevation is approximately 20 feet above mean sea level at the west side of the site, and slopes downward to an elevation of approximately 10 feet at the east side. Historical fill of unknown origin was added in the 1970s to expand the shoreline west of the HPSPA towards the East River, as determined by the historical aerial photographs, topographic maps, and Sanborn Fire Insurance Maps. The site is underlain by urban fill to depths to approximately 35 feet below land surface (ft bls). Bedrock is estimated to be present at approximately elevation 70 to 80 feet below grade.

The groundwater flow direction is west-southwest towards the East River, which is located approximately 200 feet west of the site. Newtown Creek is approximately 50 feet south of the site. The entire site is within the 100-year flood zone. The depth to groundwater is between approximately 12 to 17 feet bls.

A site location map is attached as Figure 1.

#### **SECTION 4: LAND USE AND PHYSICAL SETTING**

The Department may consider the current, intended, and reasonably anticipated future land use of the site and its surroundings when evaluating a remedy for soil remediation. For this site, alternatives (or an alternative) that restrict(s) the use of the site to restricted-residential use (which allows for commercial use and industrial use) as described in Part 375-1.8(g) were/was evaluated in addition to an alternative which would allow for unrestricted use of the site.

A comparison of the results of the Remedial Investigation (RI) to the appropriate standards, criteria and guidance values (SCGs) for the identified land use and the unrestricted use SCGs for the site contaminants is available in the RI Report.

#### **SECTION 5: ENFORCEMENT STATUS**

The Applicant(s) under the Brownfield Cleanup Agreement is a/are Volunteer(s). The Applicant(s) does/do not have an obligation to address off-site contamination. However, the Department has determined that this site does not pose a significant threat to public health or the environment; accordingly, no enforcement actions are necessary.

#### **SECTION 6: SITE CONTAMINATION**

#### **6.1:** Summary of the Remedial Investigation

A remedial investigation (RI) serves as the mechanism for collecting data to:

- characterize site conditions;
- determine the nature of the contamination; and
- assess risk to human health and the environment.

The RI is intended to identify the nature (or type) of contamination which may be present at a site

and the extent of that contamination in the environment on the site, or leaving the site. The RI reports on data gathered to determine if the soil, groundwater, soil vapor, indoor air, surface water or sediments may have been contaminated. Monitoring wells are installed to assess groundwater and soil borings or test pits are installed to sample soil and/or waste(s) identified. If other natural resources are present, such as surface water bodies or wetlands, the water and sediment may be sampled as well. Based on the presence of contaminants in soil and groundwater, soil vapor will also be sampled for the presence of contamination. Data collected in the RI influence the development of remedial alternatives. The RI report is available for review in the site document repository and the results are summarized in section 6.3.

The analytical data collected on this site includes data for:

- groundwater
- soil
- soil vapor

#### 6.1.1: Standards, Criteria, and Guidance (SCGs)

The remedy must conform to promulgated standards and criteria that are directly applicable or that are relevant and appropriate. The selection of a remedy must also take into consideration guidance, as appropriate. Standards, Criteria and Guidance are hereafter called SCGs.

To determine whether the contaminants identified in various media are present at levels of concern, the data from the RI were compared to media-specific SCGs. The Department has developed SCGs for groundwater, surface water, sediments, and soil. The NYSDOH has developed SCGs for drinking water and soil vapor intrusion. For a full listing of all SCGs see: <a href="http://www.dec.ny.gov/regulations/61794.html">http://www.dec.ny.gov/regulations/61794.html</a>

#### 6.1.2: RI Results

The data have identified contaminants of concern. A "contaminant of concern" is a contaminant that is sufficiently present in frequency and concentration in the environment to require evaluation for remedial action. Not all contaminants identified on the property are contaminants of concern. The nature and extent of contamination and environmental media requiring action are summarized below. Additionally, the RI Report contains a full discussion of the data. The contaminant(s) of concern identified at this site is/are:

benzo(a)anthracene chrysene
benzo(b)fluoranthene arsenic
benzo(a)pyrene mercury
benzo(k)fluoranthene lead
dibenz[a,h]anthracene barium
indeno(1,2,3-CD)pyrene

The contaminant(s) of concern exceed the applicable SCGs for:

- groundwater
- soil

#### **6.2:** <u>Interim Remedial Measures</u>

An interim remedial measure (IRM) is conducted at a site when a source of contamination or exposure pathway can be effectively addressed before issuance of the Decision Document.

There were no IRMs performed at this site during the RI.

#### **6.3:** Summary of Environmental Assessment

This section summarizes the assessment of existing and potential future environmental impacts presented by the site. Environmental impacts may include existing and potential future exposure pathways to fish and wildlife receptors, wetlands, groundwater resources, and surface water. The RI report presents a detailed discussion of any existing and potential impacts from the site to fish and wildlife receptors.

Soil and groundwater were analyzed for volatile organic compounds (VOCs), semi-volatile organic compounds (SVOCs), metals, polychlorinated biphenyls (PCBs), pesticides, emerging contaminants (ECs), and 1,4-dioxane. Soil vapor and indoor air were sampled for VOCs. Based upon investigations conducted to date, the primary contaminants of concern include SVOCs and metals.

Soil - No VOCs, PCBs or pesticides were detected in exceedance of restricted residential soil cleanup objectives (RRSCOs). Several SVOCs were found throughout the site to depths up to 18 feet, including: benzo(a)anthracene at a maximum concentration of 14 parts per million (ppm) as compared to the RRSCO of 1 ppm; benzo(a)pyrene at 13 ppm (RRSCO is 1 ppm); benzo(b)fluoranthene at 16 ppm (RRSCO is 1 ppm); benzo(k)fluoranthene at 5.4 ppm (RRSCO is 3.9 ppm); chrysene at 13 ppm (RRSCO is 3.9 ppm); dibenz(a,h)anthracene at 1.8 ppm (RRSCO is 0.33 ppm); and indeno(1,2,3-cd)pyrene at 7.1 ppm (RRSCO is 0.5 ppm). Heavy metals were detected mostly in the southern portion of the site at depths up to 18 feet, including: arsenic at 35.6 ppm (RRSCO is 16 ppm); barium at 779 ppm (RRCO is 400 ppm); lead at 13,900 ppm (RRSCO is 400 ppm); and mercury at 7.9 ppm (RRCO is 0.81 ppm). Emerging contaminants, specifically perfluorooctanesulfonic acid (PFOS), were detected in one boring at 1.25 parts per billion (ppb). Data does not indicate any off-site impacts in soil related to this site.

Groundwater - No VOCs, SVOCs, PCBs or pesticides were detected in groundwater at concentrations exceeding the ambient water quality standards (AWQS). Several naturally-occurring metals, including sodium, magnesium and manganese, were detected at concentrations exceeding their respective AWQS; however, these can be attributed to the site's proximity to saline surface water. Several emerging contaminants were detected in groundwater, including perfluorooctanesulfonic acid (PFOS) at 19.4 parts per trillion (ppt) and perfluorooctanoic acid (PFOA) at 125 ppt. Data does not indicate any off-site impacts in groundwater related to this site.

Soil Vapor - Several VOCs were detected in soil vapor, including tetrachloroethene at a maximum concentration of 11 micrograms per cubic meter (ug/m3), tert-butyl alcohol at 150 ug/m3, and toluene at 130 ug/m3. Data does not indicate any off-site impacts in soil vapor related to this site.

#### **6.4:** Summary of Human Exposure Pathways

This human exposure assessment identifies ways in which people may be exposed to site-related contaminants. Chemicals can enter the body through three major pathways (breathing, touching or swallowing). This is referred to as *exposure*.

The site is fenced, which restricts public access. However, persons who enter the site could contact contaminants in the soil by walking on the site, digging or otherwise disturbing the soil. Contaminated groundwater at the site is not used for drinking or other purposes and the site is served by a public water supply that obtains water from a different source not affected by this contamination. The potential exists for the inhalation of site contaminants due to soil vapor intrusion in any future onsite development. Environmental sampling indicates soil vapor intrusion is not a concern offsite.

#### **6.5:** Summary of the Remediation Objectives

The objectives for the remedial program have been established through the remedy selection process stated in 6 NYCRR Part 375. The goal for the remedial program is to restore the site to pre-disposal conditions to the extent feasible. At a minimum, the remedy shall eliminate or mitigate all significant threats to public health and the environment presented by the contamination identified at the site through the proper application of scientific and engineering principles.

The remedial action objectives for this site are:

#### **Groundwater**

#### **RAOs for Public Health Protection**

- Prevent ingestion of groundwater with contaminant levels exceeding drinking water standards.
- Prevent contact with, or inhalation of volatiles, from contaminated groundwater.

#### **RAOs for Environmental Protection**

- Prevent the discharge of contaminants to surface water.
- Remove the source of ground or surface water contamination.

#### **Soil**

#### **RAOs for Public Health Protection**

• Prevent ingestion/direct contact with contaminated soil.

#### **RAOs for Environmental Protection**

• Prevent migration of contaminants that would result in groundwater or surface water contamination.

#### Soil Vapor

#### **RAOs for Public Health Protection**

• Mitigate impacts to public health resulting from existing, or the potential for, soil vapor intrusion into buildings at a site.

#### SECTION 7: ELEMENTS OF THE SELECTED REMEDY

The alternatives developed for the site and the evaluation of the remedial criteria are presented in the Alternative Analysis. The remedy is selected pursuant to the remedy selection criteria set forth in DER-10, Technical Guidance for Site Investigation and Remediation and 6 NYCRR Part 375.

The selected remedy is a Multiple Cleanup Tracks remedy.

The selected remedy is referred to as the Soil Excavation and Cover System remedy.

The elements of the selected remedy, as shown in Figure 2, are as follows:

#### 1. Remedial Design

A remedial design program will be implemented to provide the details necessary for the construction, operation, optimization, maintenance, and monitoring of the remedial program. Green remediation principles and techniques will be implemented to the extent feasible in the design, implementation, and site management of the remedy as per DER-31. The major green remediation components are as follows;

- Considering the environmental impacts of treatment technologies and remedy stewardship over the long term;
- Reducing direct and indirect greenhouse gases and other emissions;
- Increasing energy efficiency and minimizing use of non-renewable energy;
- Conserving and efficiently managing resources and materials;
- Reducing waste, increasing recycling and increasing reuse of materials which would otherwise be considered a waste;
- Maximizing habitat value and creating habitat when possible;
- Fostering green and healthy communities and working landscapes which balance ecological, economic and social goals; and
- Integrating the remedy with the end use where possible and encouraging green and sustainable re-development.
- Additionally, to incorporate green remediation principles and techniques to the extent feasible in the future development at this site, any future on-site buildings will include, at a minimum, a 20-mil vapor barrier/waterproofing membrane on the foundation to improve energy efficiency as an element of construction.

#### 2. Excavation

Excavation and off-site disposal of all on-site soils which exceed the soil cleanup objectives (SCOs) for restricted residential use, or which exceed the SCOs for the protection of groundwater, as defined by 6 NYCRR Part 375-6.8 for those contaminants found in site groundwater above standards from the upper 15 feet in the central portion of the site where a basement will be constructed to achieve a Track 2 remedy. The remainder of the site will have limited excavation and a cover system to achieve a Track 4 remedy.

Approximately 8,000 cubic yards of contaminated soil will be removed from the site.

#### 3. Backfill

Clean fill meeting the requirements of 6 NYCRR Part 375-6.7(d) will be brought in to replace the excavated soil and establish the designed grades at the site.

#### 4. Groundwater Extraction & Treatment

Dewatering at the site will be required to enable the excavation and subgrade work. Contaminated groundwater from dewatering operations will be treated as necessary prior to discharge to the municipal sewer system.

#### 5. Cover System

A site cover will be required to allow for restricted residential use of the site in the Track 4 areas where the upper two feet of exposed surface soil will exceed the applicable soil cleanup objectives (SCOs). Where a soil cover is to be used it will be a minimum of two feet of soil placed over a demarcation layer, with the upper six inches of soil of sufficient quality to maintain a vegetative layer. Soil cover material, including any fill material brought to the site, will meet the SCOs for cover material for the use of the site as set forth in 6 NYCRR Part 375-6.7(d). Substitution of other materials and components may be allowed where such components already exist or are a component of the tangible property to be placed as part of site redevelopment. Such components may include, but are not necessarily limited to: pavement, concrete, paved surface parking areas, sidewalks, building foundations and building slabs.

#### 6. Institutional Controls

Imposition of an institutional control in the form of an environmental easement for the controlled property which will:

- require the remedial party or site owner to complete and submit to the Department a periodic certification of institutional and engineering controls in accordance with Part 375-1.8 (h)(3);
- allow the use and development of the controlled property for restricted residential use as defined by Part 375-1.8(g), although land use is subject to local zoning laws;
- restrict the use of groundwater as a source of potable or process water, without necessary water quality treatment as determined by the NYSDOH or NYCDOH; and
- require compliance with the Department approved Site Management Plan.

#### 7. Site Management Plan

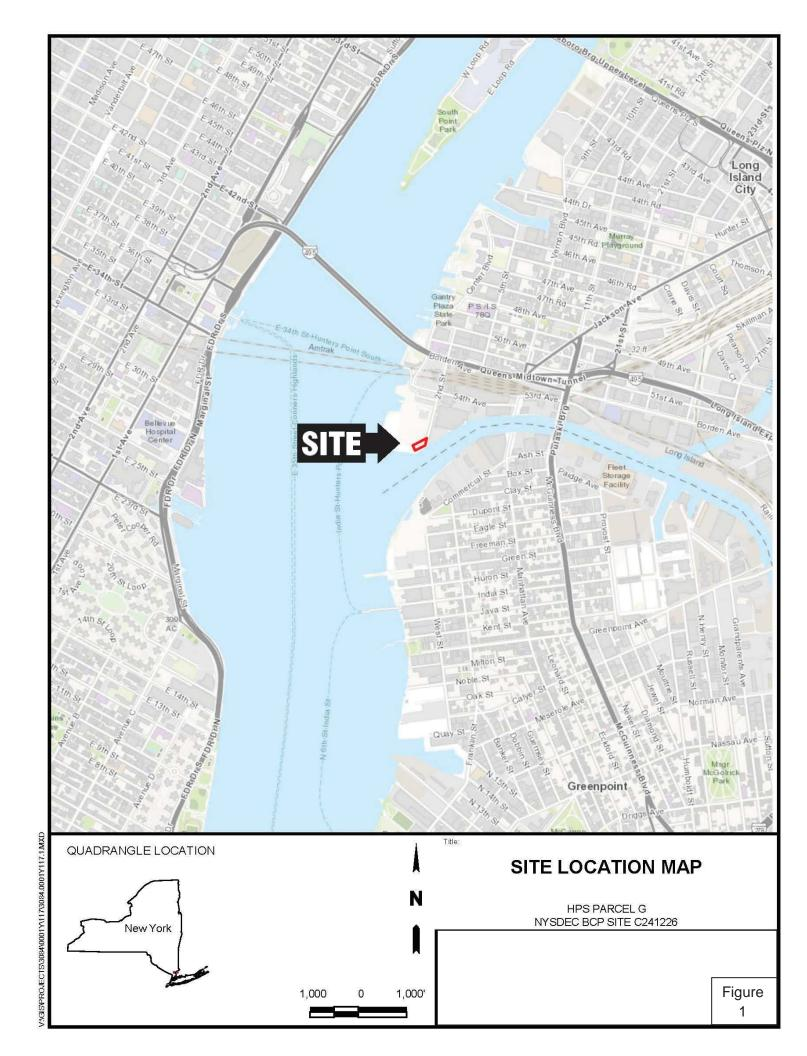
A Site Management Plan is required, which includes the following:

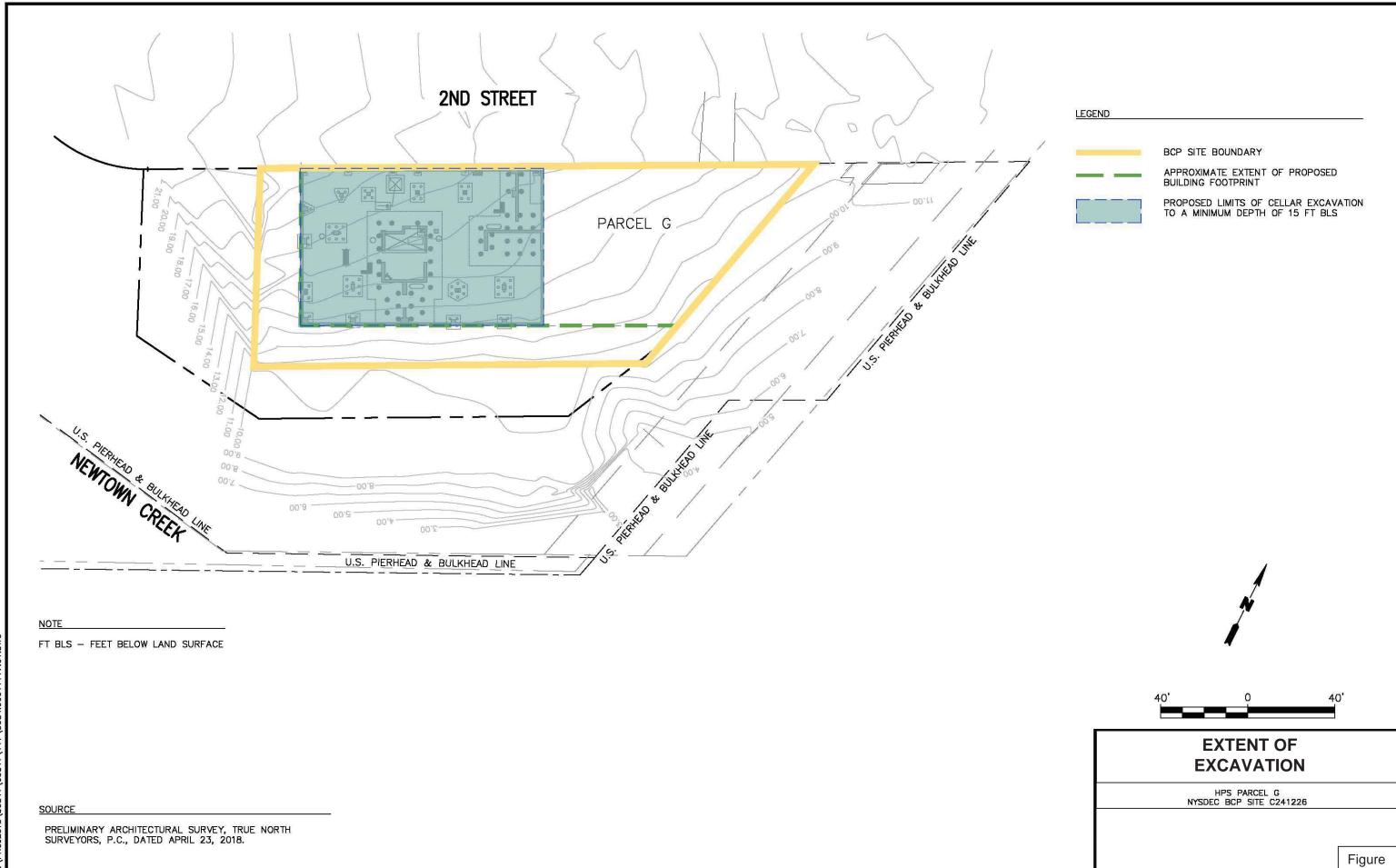
- a. an Institutional and Engineering Control Plan that identifies all use restrictions and engineering controls for the site and details the steps and media-specific requirements necessary to ensure the following institutional and/or engineering controls remain in place and effective:
  - Institutional Controls: The Environmental Easement discussed above.
  - Engineering Controls: The Cover System discussed above.

This plan includes, but may not be limited to:

• an Excavation Plan which details the provisions for management of future excavations in areas of remaining contamination;

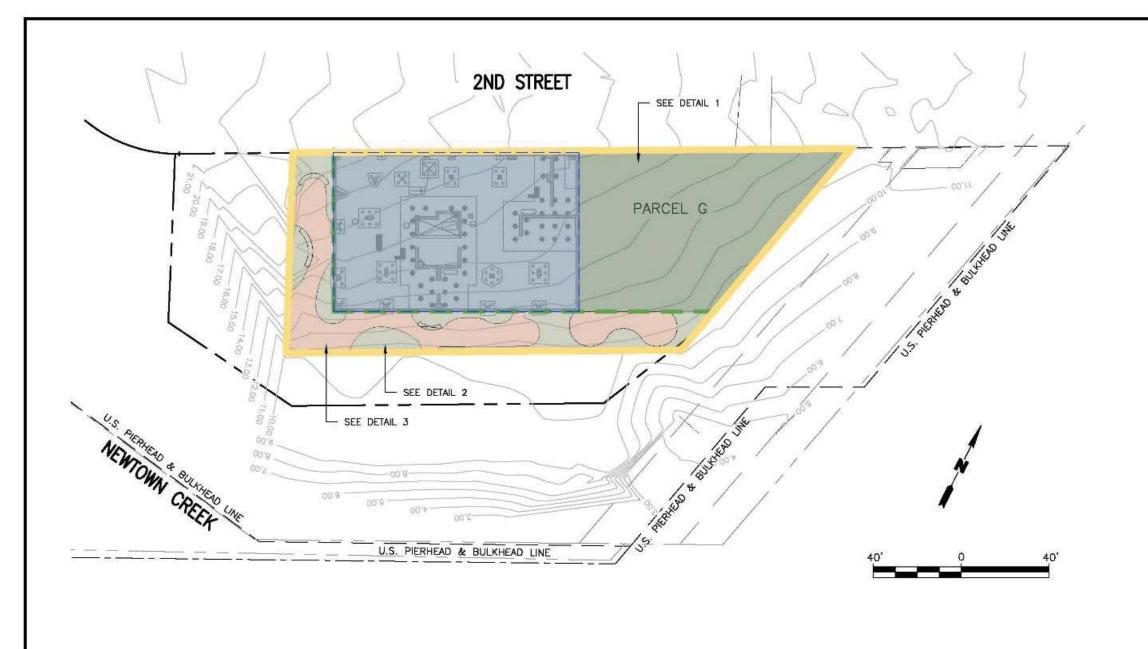
- descriptions of the provisions of the environmental easement including any land use and groundwater use restrictions;
- a provision for evaluation of the potential for soil vapor intrusion for any occupied buildings on the site, including provision for implementing actions recommended to address exposures related to soil vapor intrusion;
- a provision that should a building foundation or building slab be removed in the future, a cover system consistent with that described in Paragraph 6 above will be placed in any areas where the upper two feet of exposed surface soil exceed the applicable soil cleanup objectives (SCOs);
- provisions for the management and inspection of the identified engineering controls;
- maintaining site access controls and Department notification; and
- the steps necessary for the periodic reviews and certification of the institutional and/or engineering controls.
- b. A Monitoring Plan to assess the performance and effectiveness of the remedy. The plan includes, but may not be limited to:
  - monitoring for vapor intrusion for any buildings on the site, as may be required by the Institutional and Engineering Control Plan discussed above.





V:\CAD\PROJECTS\3084Y\0001Y\117\3084.0

2



BCP SITE BOUNDARY

APPROXIMATE EXTENT OF PROPOSED BUILDING FOOTPRINT

PROPOSED LIMITS OF SITE COVER SYSTEM COMPRISED OF CONCRETE BUILDING FOUNDATIONS WITH A DEMARCATION LAYER OF 20 MIL THICK VAPOR BARRIER/WATERPROOFING SYSTEM (TRACK 4; SEE DETAIL 1 AND NOTE 2)

PROPOSED LIMITS OF CELLAR EXCAVATION TO A MINIMUM DEPTH OF 15 FT BLS (TRACK 2)

PROPOSED LIMITS OF SITE COVER SYSTEM COMPRISED OF A MINIMUM OF 2 FEET OF SOIL MEETING UUSCOS PLACED OVER A DEMARCATION LAYER WITH THE UPPER 6 INCHES OF SUFFICIENT QUALITY TO MAINTAIN A VEGETATIVE LAYER (SEE DETAIL 2 AND NOTE 2)

PROPOSED LIMITS OF SITE COVER SYSTEM COMPRISED OF CONCRETE PAVERS AND A CONCRETE SLAB WITH A DEMARCATION LAYER OF THE UNDERSIDE OF THE CONCRETE SLAB

NOTES

1. REFER TO DETAILS FOR PROPOSED SITE COVER SYSTEM TYPES.

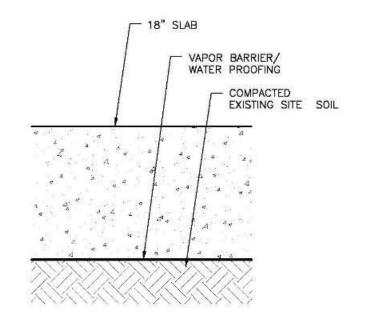
(SEE DETAIL 3 AND NOTE 2)

 BACKFILL FOR THE SITE WILL MEET THE LOWER OF PART 375 RRSCOs OR PGWSCOs (WITH THE EXCEPTION OF GRANULAR FILL MATERIALS WITH LESS THAN 10 PERCENT PASSING THE NUMBER 80 SIEVE). FILL MATERIALS WITH LESS THAN 10 PERCENT PASSING THE NUMBER 80 SIEVE (I.E., STONE, GRAVEL, ETC.) DO NOT REQUIRE SAMPLING.

FT BLS - FEET BELOW LAND SURFACE

RRSCOs - PART 375 RESTRICTED RESIDENTIAL SOIL CLEANUP OBJECTIVES

PGWSCOs - PART 375 PROTECTION OF GROUNDWATER SOIL CLEANUP OBJECTIVES



# 1 PROPOSED SITE COVER CONCRETE BUILDING FOUNDATION

NOT TO SCALE

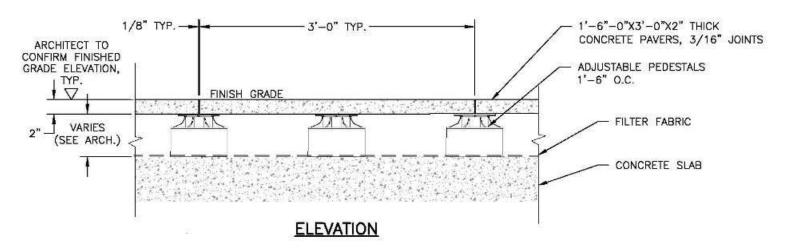
24" MIN.
GROWING
MEDIUM

FILTER FABRIC, WIRE MESH
AND/OR ORANGE SNOW
FENCE (DEMARCATION LAYER)

COMPACTED EXISTING
SITE SOIL

## 2 PROPOSED SITE COVER SYSTEM LANDSCAPED AREAS

NOT TO SCALE



# 3 PROPOSED SITE COVER CONCRETE PAVER WALKWAYS

NOT TO SCALE

SOURCE

PRELIMINARY ARCHITECTURAL SURVEY, TRUE NORTH SURVEYORS, P.C., DATED APRIL 23, 2018.

## COVER SYSTEM DETAILS

HPS PARCEL G NYSDEC BCP SITE C241226

Figure