New York State Department of Environmental Conservation Division of Environmental Remediation

Bureau of Technical Support, 11th Floor 625 Broadway, Albany, New York 12233-7020 Phone: (518) 402-9553 • FAX: (518) 402-9577 Website: www.dec.state.ny.us



MEMORANDUM

TO: See Distribution Below

FROM: Kelly Lewandowski, NYSDEC - DER Bureau of Technical Support Kyunderuski

SUBJECT: Brownfield Cleanup Program Application Greater Waterside Site, BCP #C231013 and Kips Bay Fuel Terminal Site, BCP #C231014

DATE: JUL - 2 2004

The attached Brownfield Cleanup Program Application for remedial work at the subject site has been forwarded to you for your records and/or processing according to the established Brownfield Cleanup Program procedures. If you require additional copies or the complete series of the related application's attachments, please contact me at 518-402-9553.

The Time and Activity Code for the subject site is:

Attachment(s)

Distribution

Original (with all attachments) to:

Tom Gibbons, NYSDEC - DER Remedial Bureau B

Copy (with all attachments) to:

Gary Litwin, NYSDOH - DEHI Bureau of Environmental Exposure Investigation Denise D'Ambrosio, NYSDEC Region 3

Anne Hohenstein, NYSOSC

Copy (without attachments) to:

Anthony Quartararo, NYSDEC - DEE Superfund and Voluntary Cleanup Bureau Christina Dowd, NYSDEC - DFWMR Bureau of Habitat Dan Walsh, NYSDEC Region 2

New York State Department of Environmental Conservation

Division of Environmental Remediation

Bureau of Technical Support, 11th Floor 625 Broadway, Albany, New York 12233-7020 Phone: (518) 402-9553 • FAX: (518) 402-9577 Website: www.dec.state.ny.us



June 30, 2004

Mr. Sheldon H. Solow Managing Member East River Realty Company, LLC 9 West 57th Street, Suite 1610 New York, NY 10019

Mr. Michael C. Salmon Senior Vice President TRC Companies, Inc. 1200 Wall Street West, 2nd Floor Lyndhurst, NJ 07071

Mr. Robert P. Stelben Vice President Consolidated Edison Company of New York, Inc. 4 Irving Place New York, NY 10003

> Re: Brownfield Cleanup Application Greater Waterside Site BCP #C231013

Re: Brownfield Cleanup Application Kips Bay Fuel Terminal Site BCP #C231014

Dear Messrs. Solow, Salmon, and Stelben:

The New York State Department of Environmental Conservation (DEC) is in receipt of your application for participation in the Brownfield Cleanup Program pursuant to ECL Section 27-1400 et seq. As you know, the BCP is a cooperative approach between the DEC and lenders, developers, and current and prospective owners. The program fosters private-sector remediation of brownfields and reduces development pressures on "greenfields." We are pleased to advise you that your application has been determined to be complete.

Pursuant to ECL Section 27-1407(5), a thirty-day public comment period is to be commenced upon the Department's determination that an application is complete. The party seeking to participate in the BCP is required under the BCP to notify in writing the chief executive officer and zoning board of each county, city, town and village in which the proposed brownfield site is located, as well as residents of the site, the public water supplier which services the area, any person who has requested to be placed on the brownfield site contact list, and the administrator of any school or day care facility located adjacent to or near the site. Further, the Department will publish a similar notice in the Environmental Notice Bulletin.

In order to facilitate the notifications, the Department has prepared the enclosed Public Notice for you to utilize and the instructions for placing and mailing the notifications as well as the document repository location and contents. As the applicant you are responsible for making available a copy of the application and copies of all other related attached documents such as any assessment and investigation reports and/or investigation or remedial workplans. Also, you must use this Department-approved Public Notice form and cannot provide any other or additional information when fulfilling your obligation to provide notice of the application and comment period. The enclosed form should be provided to a local newspaper servicing the area including the brownfield site for publication no later than July 7, 2004. Additionally, all of the above-mentioned mailings should be completed no later than July 6, 2004.

To the extent that the mailings and publications are not completed in accordance with these time frames, the Department will extend the comment period for a period sufficient to comply with the required thirty-day notice requirement running from the latest of the mailings or publication.

A certificate of mailing, on the enclosed form, is required to be submitted within three days of the mailing. Further, the proof of publication provided by the newspaper must be submitted within three days of your receipt of such document. These documents should be submitted to the Department's project manager at:

> New York State Department of Environmental Conservation 625 Broadway Albany, New York 12233-7016 ATTN: Thomas Gibbons

The Department will make every effort to determine your eligibility and status under the BCP by August 21, 2004. We look forward to working cooperatively with you to address the environmental conditions at these brownfield sites and to return these properties back to productive use.

Sincerely.

longhning to

Kelly A. Lewandowski Chief Site Control Section

Enclosure

ec: w/enc. T. Gibbons

G. Litwin, NYSDOH

K. Anders, NYSDOH

A. Quartararo

D. D'Ambrosio

D. Riesel, Sive, Paget & Riesel, PC

G. Port, Proskauer Rose, LLP

P. Garam, Consolidated Edison Co. of NY, Inc.

E. Malley, TRC Companies, Inc.

Instructions to Applicant Regarding Placing and Mailing of Notification Regarding Completeness Determination

1) The enclosed notice must be provided, without modification, by the applicant to a local newspaper of general circulation servicing the area including the brownfield site for publication no later than the date specified in the cover letter. The notice must be located prominently in the community bulletin section or similar local section of the newspaper. The notice must be published in English and in any other language spoken by significant numbers of people within the community.

2) The enclosed notice must be mailed, without modification, by the applicant to the brownfield site contact list as identified in the applicant's application. The mailing must be performed by the date specified in the cover letter. No other materials can be mailed with this notice.

3) The applicant must complete and submit to the Department the attached certificate of mailing within the time frame specified in the cover letter.

4) The applicant must forward to the Department proof of publication by the newspaper of the newspaper notice within the time frame specified in the cover letter.

5) The applicant must make available a copy of the application and all other related documents (i.e., Phase Assessment Reports, Remedial Investigation Work Plans and Reports and Remedial Design Work Plans.) at the document repository specified in the public notice.

Instructions to Newspapers Regarding Printing the Public Notice

The enclosed notice announces the receipt of an application by the New York State Department of Environmental Conservation to the Department's Brownfield Cleanup Program. Pursuant to ECL Section 27-1407(5), the notice must be located prominently in the community bulletin section or similar local section of the newspaper. The notice must be published in English and in any other language spoken by significant numbers of people within the community.

Instructions to Individuals Receiving the Public Notice

The enclosed notice announces the receipt of an application by the New York State Department of Environmental Conservation to the Department's Brownfield Cleanup Program (BCP). Pursuant to ECL Section 27-1407(5), upon the Department's determination that a BCP application is complete, the applicant must send notice of the application to individuals on a site contact list. Please read the enclosed notice for further information and instructions.

Brownfield Cleanup Program

<u>Greater Waterside Site</u> <u>Kips Bay Terminal Site</u> <u>Citv of New York, New York County</u> <u>State of New York</u>

NOTICE Pursuant to ECL 27-1407 and 1417

The New York State Department of Environmental Conservation (Department) administers the Brownfield Cleanup Program pursuant to ECL 27-1400 et seq. The Brownfield Cleanup Program is designed to encourage the remediation of contaminated properties known as brownfields for reuse and redevelopment. East River Realty Company, LLC, TRC Companies, Inc, and Consolidated Edison Company of New York, Inc. have jointly submitted two applications to participate in the Brownfield Cleanup Program. The properties described in these two applications are: the Greater Waterside Site, #C231013, located at (portion of) 685 First Avenue ("Parking Lot"); 700 First Avenue ("Waterside Generating Station"); and 708 First Avenue ("Office Building"), New York, New York, and the Kips Bay Fuel Terminal Site, #C231014, located at 616 First Avenue, New York, New York. These applications were determined to be complete on June 30, 2004. The applicants propose to conduct investigations and/or remedial activities at the above-mentioned sites, and that these sites will be used for commercial and residential purposes.

The Department will receive public comments concerning the applications for thirty days from July 7, 2004 through August 6, 2004. A copy of the applications as well as copies of investigation and remediation work plans, engineering reports and other site-related documents are available by contacting the Department's representative at the address listed below or in the document repositories for these sites located at the New York Public Library, Kips Bay Branch, 446 Third Avenue, New York, NY 10016 or the New York State Department of Environmental Conservation, Region 2 Office, 1 Hunters Point Plaza, 47-40 21st Street, Long Island City, NY 11101. These documents are for supplemental information and historical reference and are not subject to comment under these applications.

All citizens are encouraged to offer comments in writing to:

New York State Department of Environmental Conservation 625 Broadway Albany, New York 12233-7016 ATTN: Thomas Gibbons, Project Manager Phone #: (518) 402-9768

Project Name & Code

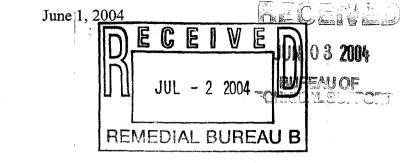
CERTIFICATION OF MAILING

I certify that I mailed on ______a copy of the attached ______by first class mail upon the person(s) on the attached mailing list, by depositing a true copy thereof, securely enclosed in a postpaid wrapper, in the Post Office box at ______in the

City of ______, New York, which box is under the exclusive care and custody of the United States Post Office Department:

Signature

Date



BY FEDERAL EXPRESS

Robert Marino Chief, Site Control Section New York State Department of Environmental Conservation 625 Broadway Albany, New York 12233-7010

> Re: Greater Waterside Site (the "Site") Portion of 685 First Avenue ("Parking Lot"), Site No. V-00429-2

700 First Avenue ("Waterside Generating Station"), Site No. V-00432-2

708 First Avenue ("Office Building"), Site No. V-00431-2 New York, New York VCO Number D2-0001-01-03

Dear Mr. Marino:

We have enclosed originals and two copies of the revised Brownfield Cleanup Program ("BCP") applications for the above-referenced Greater Waterside Site of Volunteer TRC Companies, Inc., the Remediation Contractor and respondent under Voluntary Cleanup Order Index Number D2-0001-01-03, East River Realty Company, LLC, corporate successor to FSM East River Associates LLC, a respondent under the above-referenced Voluntary Cleanup Order, and the Consolidated Edison Company of New York, Inc., the owner of the Site which is the subject of Voluntary Cleanup Order D2-0001-01-03. This application, together with the one for the Kips Bay Fuel Terminal Site being submitted under letter of the same date, supersedes our application submitted with our letter dated March 29, 2004.

Applicants respectfully request that the Greater Waterside Site, currently in the Voluntary Cleanup Program, be accepted into the Brownfield Cleanup Program.

Gail S. Port

Respectfully submitted, submitted,

Daniel Riesel

Sive, Paget & Riesel, P.C. 1815-S 460 Park Avenue New York, NY 10022 (212) 421-2150 driesel@sprlaw.com Respectfully submitted,

Proskauer Rose LLP

New York, NY 10036

gport@proskauer.com

1585 Broadway

(212) 969-3243

Respectfully

Peter Garam 4 Irving Place, Room

New York, NY 10003 (212) 460-2985 garamp@coned.com Attorney for East River Realty Company, LLC Attorney for TRC Companies, Inc. Attorney for Consolidated Edison Company of New York, Inc.

Enclosures

cc:

Denise J. D'Ambrosio, Assistant Counsel New York State Department of Environmental Conservation Eastern Field Unit 200 White Plains Road, 5th Floor Tarrytown, NY 10591-5805

Anthony Quartararo, Assistant Counsel (w/o encls.) Division of Environmental Enforcement New York State Department of Environmental Conservation 625 Broadway, 14th Floor Albany, NY 12233-5500

NEW YORK STATE DEPARTMENT OF ENVIRONMENTAL CONSERVATION

BROWNFIELD CLEANUP PROGRAM (BCP) APPLICATION ECL ARTICLE 27 / TITLE 14

Applicant Information			n an
NAME East River Realty Company, LLC			
ADDRESS 9 West 57th Street, Suite 1610			
CITY/TOWN New York, New York	· · · · · · · · · · · · · · · · · · ·	ZIP CODE 10019	
PHONE (212) 308-3800	FAX (212) 308-3877		E-MAIL
NAME OF APPLICANT'S REPRESENTATIVE	Daniel Riesel, Esq.		
ADDRESS 460 Park Avenue, 10 th Floor			
CITY/TOWN New York, New York		ZIP CODE 10022	
PHONE (212) 421-2150	FAX (212) 906-9032	-	E-MAIL driesel@sprlaw.com
THE APPLICANT MUST CERTIFY THAT IT IS CHECKING ONE OF THE BOXES BELOW:	EITHER A PARTICIPAL	NT OR VOLUNTEER IN	ACCORDANCE WITH ECL § 27-1405 (1) BY
PARTICIPANT An applicant who either 1) was the owner of the sin disposal of hazardous waste or discharge of petrole person responsible for the contamination, unless the a result of ownership, operation of, or involvement to the disposal of hazardous waste or discharge of p	um or 2) is otherwise a e liability arises solely as with the site subsequent	solely as a result of own to the disposal of hazard NOTE: By checking this appropriate care with res reasonable steps to: i) sto	a participant, including an applicant whose liability arises ership, operation of or involvement with the site subsequent ous waste or discharge of petroleum. s box, the applicant certifies that he/she has exercised spect to the hazardous waste found at the facility by taking op any continuing discharge; ii) prevent any threatened future or limit human, environmental, or natural resource exposure ed hazardous waste.
Applicant Relationship to Property (check one):			······································
	otential /Future Purchaser	Other	
Current Owner/Operator Inform			
OWNER'S NAME (if different from applicant)	Consolidated Edison Comp	any of New York, Inc.	
ADDRESS 4 Irving Place		·	
CITY/TOWN New York, New York		ZIP CODE 10003	
PHONE (212) 460-4600	FAX (212) 260-5713		E-MAIL stelbenr@coned.com
OPERATOR'S NAME (if different from applicant)	Remediation Contracto	r under the VCO: TRC C	ompanies, Inc.
ADDRESS 1200 Wall Street West, 2 nd Floor			
CITY/TOWN Lyndhurst, New Jersey		ZIP CODE 07071	
PHONE (201) 933-5541	FAX (201) 933-5601		E-MAIL emalley@trcsolutions.com

10/9/03

Site Information		
SITE NAME The Greater Waterside Site (the "Site")	,	
SITE ADDRESS (SEE ATTACHMENT A) CITY/TOWN (SE	E ATTACHMENT A) ZIP CODE (SEE ATTACH	MENT A)
COUNTY (SEE ATTACHMENT A)	SITE SIZE (ACRES) (SEE ATTACHMENT D)	
LATITUDE (SEE ATTACHMENT A)	LONGITUDE (SEE ATTACHMENT A)	· ····
PLEASE ATTACH A COUNTY TAX MAP WITH IDENTIFIER NUMI BOUNDARIES OF THE SITE. ALSO INCLUDE A USGS 7.5 MINUTH		THE LOCATION AND
1. DO THE SITE BOUNDARIES CORRESPOND TO TAX MAP METH IF NO, PLEASE ATTACH A METES AND BOUNDS DESCRIPTIO		□yes ⊠no
2. IS THE SITE PART OF A DESIGNATED BROWNFIELD OPPORT TO GML970-R? IF YES, IDENTIFY AREA (NAME)	UNITY AREA PURSUANT	□yes ⊠no
3. IS THE SITE PART OF A DESIGNATED EN-Zone PURSUANT TO IF YES, IDENTIFY AREA (NAME)	TL § 21(b)(6).	□yes ⊠no
Applicant Eligibility Information (Please refer	to ECL § 27-1407)	
1. ARE ANY ENFORCEMENT ACTIONS PENDING AGAINST THE		TYES NO
2. IS THE APPLICANT SUBJECT TO AN OUTSTANDING CLAIM B		□yes ⊠no
3. HAS THE APPLICANT VIOLATED ANY PROVISION OF ECL AR		□YES ⊠NO
4. HAS THE APPLICANT BEEN PREVIOUSLY DENIED ENTRY TO		□YES ⊠NO
5. HAS THE APPLICANT COMMITTED A NEGLIGENT OR INTEND		
WASTE OR PETROLEUM?		∐yes ⊠no
6. HAS THE APPLICANT BEEN CONVICTED OF A CRIMINAL OFF FRAUD,	FENSE THAT INVOLVES A VIOLENT FELONY, \cdot	□yes ⊠no
BRIBERY, PERJURY, THEFT, OR OFFENSE AGAINST PUBLIC A 7. HAS THE APPLICANT KNOWINGLY FALSIFIED STATEMENTS FACTS IN A MATTER RELATED TO THE DEPARTMENT?		□yes ⊠no
8. HAS THE APPLICANT, BASED ON THE PROVISIONS OF ECL A FEDERAL OR STATE LAW), COMMITTED AN ACT OR FAILED	•	TYES NO
COULD BE THE BASIS FOR DENIAL OF A BCP APPLICATION? Site Eligibility Information (Please refer to EC	L <u>§</u> 27-1405)	
1. DOES THE SITE MEET THE DEFINITION OF A BROWNFIELD S REUSE OF WHICH MAY BE COMPLICATED BY THE PRESENC WASTE, PETROLEUM, POLLUTANT, OR CONTAMINANT)?	· · · · · · · · · · · · · · · · · · ·	⊠yes □no
2. IS THE SITE LISTED ON THE NATIONAL PRIORITIES LIST?		□yes ⊠no
3. IS THE SITE LISTED ON THE NYS REGISTRY OF INACTIVE HA IF YES, PLEASE PROVIDE: SITE # CLASS #		□yes ⊠no
4. IS THE SITE SUBJECT TO A PERMIT UNDER ECL ARTICLE 27, STATUS FACILITY?	TITLE 9, OTHER THAN AN INTERIM	□yes ⊠no
5. IS THE SITE SUBJECT TO A CLEANUP ORDER UNDER NAVIGA TITLE 10? (SEE NOTE 1)	ATION LAW ARTICLE 12 OR ECL ARTICLE 17	□yes ⊠no
6. IS THE SITE SUBJECT TO A STATE OR FEDERAL ENFORCEME OR PETROLEUM? (SEE NOTE 1)	ENT ACTION RELATED TO HAZARDOUS WASTE	TYES NO
Project Description		
PLEASE ATTACH A DESCRIPTION OF THE PROJECT WHICH INC	LUDES THE FOLLOWING COMPONENTS: (SEE ATTAG	CHMENT B)
• PURPOSE AND SCOPE OF THE PROJECT		

• ESTIMATED PROJECT SCHEDULE

0

 \bigcirc

 \sum

 \sim

 \bigcirc

Site's Environmental History
TO THE EXTENT THAT EXISTING INFORMATION/STUDIES/REPORTS ARE AVAILABLE TO THE APPLICANT, PLEASE ATTACH THE
FOLLOWING:
1. ENVIRONMENTAL DATA (SEE ATTACHMENTS G AND H) A PHASE I ENVIRONMENTAL SITE ASSESSMENT REPORT PREPARED IN ACCORDANCE WITH ASTM E 1527 (American Society for Testing
and Materials: Standard Practice for Environmental Site Assessments: Phase I Environmental Site Assessment Process), AND ALL ENVIRONMENTAL
REPORTS RELATED TO CONTAMINANTS ON OR EMANATING FROM THE SITE.
IF A FINAL INVESTIGATION REPORT IS INCLUDED, INDICATE WHETHER IT MEETS THE REQUIREMENTS OF ECL ARTICLE 27-1415(2):
🛛 YES 🔲 NO
2. OWNERS (SEE ATTACHMENT H)
A LIST OF PREVIOUS OWNERS WITH NAMES, LAST KNOWN ADDRESSES AND TELEPHONE NUMBERS (DESCRIBE APPLICANT'S
RELATIONSHIP, IF ANY, TO EACH PREVIOUS OWNER LISTED. IF NO RELATIONSHIP, PUT "NONE").
3. OPERATORS (SEE ATTACHMENT H)
A LIST OF PREVIOUS OPERATORS WITH NAMES, LAST KNOWN ADDRESSES AND TELEPHONE NUMBER (DESCRIBE APPLICANT'S RELATIONSHIP, IF ANY, TO EACH PREVIOUS OPERATOR LISTED. IF NO RELATIONSHIP, PUT "NONE").
KELATIONSIII, I ANI, TO EACH TREVIOUS OF ERATOR EISTED. IF NO RELATIONSIII, TOT NOME).
Contact List Information (SEE ATTACHMENT I)
PLEASE ATTACH, AT A MINIMUM, THE NAMES AND ADDRESSES OF THE FOLLOWING:
1. THE CHIEF EXECUTIVE OFFICER AND ZONING BOARD CHAIRPERSON OF EACH COUNTY, CITY, TOWN AND VILLAGE IN WHICH THE
SITE IS LOCATED.
2. RESIDENTS, OWNERS, AND OCCUPANTS OF THE SITE AND PROPERTIES ADJACENT TO THE SITE.
3. LOCAL NEWS MEDIA FROM WHICH THE COMMUNITY TYPICALLY OBTAINS INFORMATION.
4. THE PUBLIC WATER SUPPLIER WHICH SERVICES THE AREA IN WHICH THE SITE IS LOCATED.
5. ANY PERSON WHO HAS REQUESTED TO BE PLACED ON THE SITE CONTACT LIST.
6. THE ADMINISTRATOR OF ANY SCHOOL OR DAY CARE FACILITY LOCATED ON OR NEAR THE SITE.
7. THE LOCATION OF A DOCUMENT REPOSITORY FOR THE PROJECT (E.G., LOCAL LIBRARY)

Contaminant Information (SEE ATTACHMENT J)

INDICATE KNOWN OR SUSPECTED CONTAMINANTS AND THE MEDIA WHICH ARE KNOWN OR SUSPECTED TO HAVE BEEN AFFECTED:

at "ni" i s

, 1 s.

	Recordende :				TO HAVE DEEN AITECTED.
Contaminant Category	Soil	Groundwater	Surface Water	Sediment	Soil Gas
Petroleum					
Chlorinated Solvents					
Other VOCs					
SVOCs					
Metals		· .			
Pesticides					
PCBs					
Other*					

*Please describe:_

Land Use Factors (Please refer to ECL § 27-1415(3))	
Current Use: 🗌 Residential 🔲 Commercial 🖾 Industrial 📋 Other	_
Future Use: 🛛 Residential 🖾 Commercial 🗖 Industrial 🗖 Other	
Please check the appropriate boxes and provide an explanation as an attachment if appropriate.	
	Yes No Unknown
1. Do current historical and/or recent development patterns support the proposed use?	
2. Is the proposed use consistent with applicable zoning laws/maps? (See Note 2)	

Yes No

	UIIKIIU	WIL	
3. Is the proposed use consistent with applicable brownfield opportunity area designations? (See GML 970-r)			
4. Is the proposed use consistent with applicable comprehensive community master plans, local waterfront revitalization plans, other adopted land use plans?			
5. Are there any Environmental Justice Concerns? (See §27-1415(3)(p)). (See Note 3)		\boxtimes	
6. Are there any federal or State land use designations relating to this site?		\boxtimes	
7. Do the population growth patterns and projections support the proposed use?	\boxtimes		
8. Is the site accessible to existing infrastructure?	\boxtimes		
9. Are there important cultural resources, including federal or state historic or heritage sites or Native American religious sites proximate to the site?			
10. Are there important federal, state or local natural resources, including waterways, wildlife refuges, wetlands, or critical habitats of endangered or threatened species proximate to the site? (See Note 4)	⊠		
11. Are there floodplains proximate to the site?		\boxtimes	
12. Are there any institutional controls currently applicable to the site?		\boxtimes	
13. Describe on attachment the proximity to real property currently used for residential use, and to urban, c industrial, agricultural, and recreational areas. (SEE ATTACHMENT K)	omme	ercial,	-
14. Describe on attachment the potential vulnerability of groundwater to contamination that might migrate from the site, including proximity to wellhead protection and groundwater recharge areas. (SEE ATTACHMENT L)			,
15. Describe on attachment the geography and geology of the site. (SEE ATTACHMENT M)			
(Note: the 16th criteria relates to comments from the public, which would not be received at the time of appl	icatior	1)	

Statement of Certification

(By applicant who is an individual)

I hereby affirm that information provided on this form and its attachments is true and complete to the best of my knowledge and belief. I am aware that any false statement made herein is punishable as a Class A misdemeanor pursuant to section 210.45 of the Penal Law.

Date: _____ Signature: _____ Print Name:

(By an applicant other than an individual) (SEE ATTACHED STATEMENT OF CERTIFICATION)

I certify that I am ______(title) of ______(entity); that I am authorized by that entity to make this application; that this application was prepared by me or under my supervision and direction; and that information provided on this form and its attachments is true and complete to the best of my knowledge and belief. I am aware that any false statement made herein is punishable as a Class A misdemeanor pursuant to Section 210.45 of the Penal Law.

Date:	Signature:	Print Name:	

SUBMITTAL INFORMATION:

Four (4) complete copies, one with original signatures, are required.

Three (3) of the copies, one with original signatures, must be sent to: Chief, Site Control Section New York State Department of Environmental Conservation Division of Environmental Remediation 625 Broadway Albany, NY 12233-7020

• One (1) copy must be sent to the DEC regional contact in the regional office covering the county in which the site is located. Please check our website for the address of our regional offices: <u>http://www.dec.state.ny.us/website/der/index.html</u>

FOR DEPARTMENT USE ONLY		
BCP SITE NO:	BCP SITE T&A CODE:	PROJECT MANAGER:

STATEMENT OF CERTIFICATION

EAST RIVER REALTY COMPANY, LLC

By:	Solow East River Development Company, LLC, Managing Member
By:	Sheldon H. Solow
	Managing Member
Date:	May <u>28</u> , 2004

Brownfield Cleanup Program (BCP) Application

Notes

<u>Note 1</u>: In 1994, Con Edison and NYSDEC entered into an Order on Consent, executed on November 4, 1994, modified on March 27, 1995, and supplemented on October 23, 1997 (collectively, the "1994 Consent Order") that required Con Edison to clean up spills at a number of sites throughout its service territory, including spills at the Waterside Generating Station. All spills referenced in the 1994 Consent Order pertaining to the Waterside Generating Station have been cleaned up. These spills have been closed out by NYSDEC.

Note 2: Certain potential uses of the Site are consistent with applicable zoning requirements. Furthermore, the Agreement of Sale between Con Edison and the Developer, East River Realty Company, LLC, requires the Developer to seek zoning changes to achieve an FAR of 12, which are consistent with land use patterns in the area.

<u>Note 3</u>: Applicant does not believe that the project will result in a disproportionate adverse environmental impact on the community. For a full discussion of the potential environmental impacts of the project, please see the recently completed Final Generic Environmental Impact Statement (ENB February 04, 2004).

<u>Note 4</u>: The East River is proximate to the Site.

TRC Companies, Inc.

NEW YORK STATE DEPARTMENT OF ENVIRONMENTAL CONSERVATION

BROWNFIELD CLEANUP PROGRAM (BCP) APPLICATION ECL ARTICLE 27 / TITLE 14

ć,

Applicant Information				
NAME TRC Companies, Inc.				
ADDRESS 1200 Wall Street West, 2 nd Floor		······································		
CITY/TOWN Lyndhurst, NJ		ZIP CODE 07071		
PHONE (201) 933-5541	FAX (201) 933-5601		E-MAIL <u>emalley@trcsolutions.com</u>	
NAME OF APPLICANT'S REPRESENTATIVE	Edward J. Malley			
ADDRESS 1200 Wall Street West, 2 nd Floor				
CITY/TOWN Lyndhurst, NJ		ZIP CODE 07071		
PHONE (201) 933-5541	FAX (201) 933-5601		E-MAIL emalley@trcsolutions.com	
THE APPLICANT MUST CERTIFY THAT IT IS CHECKING ONE OF THE BOXES BELOW:	EITHER A PARTICIPAN	NT OR VOLUNTEER IN	ACCORDANCE WITH ECL § 27-1405 (1) BY	
PARTICIPANT An applicant who either 1) was the owner of the sit disposal of hazardous waste or discharge of petrole person responsible for the contamination, unless the a result of ownership, operation of, or involvement to the disposal of hazardous waste or discharge of p	um or 2) is otherwise a e liability arises solely as with the site subsequent	solely as a result of owne to the disposal of hazard NOTE: By checking this appropriate care with res reasonable steps to: i) sto future release; and iii) pr	a participant, including an applicant whose liability arises ership, operation of or involvement with the site subsequent ous waste or discharge of petroleum. box, the applicant certifies that he/she has exercised spect to the hazardous waste found at the facility by taking op any continuing discharge; ii) prevent any threatened revent or limit human, environmental, or natural resource sly released hazardous waste.	
Applicant Relationship to Property (check one): Previous Owner Current Owner P	otential /Future Purchaser	Other <u>Remediati</u>	on Contractor under VCO	
Current Owner/Operator Inform				
OWNER'S NAME (if different from applicant) Consolidated Edison Company of New York, Inc.				
ADDRESS 4 Irving Place				
CITY/TOWN New York, New York	CITY/TOWN New York, New York ZIP CODE 10003			
PHONE (212) 460-4600	FAX (212) 260-5713		E-MAIL stelbenr@coned.com	
OPERATOR'S NAME (if different from applicant)	Remediation Contracto	r under the VCO: TRC Co	ompanies, Inc.	
ADDRESS Same as applicant				
CITY/TOWN Same as applicant ZIP CODE Same as applicant		pplicant		
PHONE Same as applicant	FAX Same as applican	t	E-MAIL Same as applicant	

10/9/03

		0.0	
Site Information			
SITE NAME The Greater Waterside Site (the "Site")			
	TACHMENT A)	ZIP CODE (SEE ATTACHM	IENT A)
COUNTY (SEE ATTACHMENT A)	SITE SIZE (ACRES)	(SEE ATTACHMENT D)	
LATITUDE (SEE ATTACHMENT A)	LONGITUDE (SEE A	ATTACHMENT A)	
PLEASE ATTACH A COUNTY TAX MAP WITH IDENTIFIER NUMBERS, BOUNDARIES OF THE SITE. ALSO INCLUDE A USGS 7.5 MINUTE QUA			THE LOCATION AND
1. DO THE SITE BOUNDARIES CORRESPOND TO TAX MAP METES AN IF NO, PLEASE ATTACH A METES AND BOUNDS DESCRIPTION OF		ITACHMENTS C-F)	∐yes ⊠no
2. IS THE SITE PART OF A DESIGNATED BROWNFIELD OPPORTUNITY TO GML970-R? IF YES, IDENTIFY AREA (NAME)	Y AREA PURSUANT		□yes ⊠no
3. IS THE SITE PART OF A DESIGNATED EN-Zone PURSUANT TO TL § IF YES, IDENTIFY AREA (NAME)		an in search in the design of the search	∐yes ⊠no
Applicant Eligibility Information (Please refer to E	ECL § 27-1407)		
1. ARE ANY ENFORCEMENT ACTIONS PENDING AGAINST THE APPL	ICANT REGARDING T	THIS SITE?	□YES ⊠NO
2. IS THE APPLICANT SUBJECT TO AN OUTSTANDING CLAIM BY THI	E SPILL FUND FOR TH	HIS SITE?	∐yes ⊠no
3. HAS THE APPLICANT VIOLATED ANY PROVISION OF ECL ARTICL	E 27?		∐yes ⊠no
4. HAS THE APPLICANT BEEN PREVIOUSLY DENIED ENTRY TO THE BCP?			□yes ⊠no
5. HAS THE APPLICANT COMMITTED A NEGLIGENT OR INTENTIONA WASTE OR PETROLEUM?			□yes ⊠no
6. HAS THE APPLICANT BEEN CONVICTED OF A CRIMINAL OFFENSI FRAUD, BRIBERY, PERJURY, THEFT, OR OFFENSE AGAINST PUBLIC ADMIL		VIOLENT FELONY,	∐yes ⊠no
 7. HAS THE APPLICANT KNOWINGLY FALSIFIED STATEMENTS OR C FACTS IN A MATTER RELATED TO THE DEPARTMENT? 		AL	∐yes ⊠no
8. HAS THE APPLICANT, BASED ON THE PROVISIONS OF ECL ARTIC FEDERAL OR STATE LAW), COMMITTED AN ACT OR FAILED TO A COULD BE THE BASIS FOR DENIAL OF A BCP APPLICATION?			∐yes ⊠no
Site Eligibility Information (Please refer to ECL §	27-1405)		
1. DOES THE SITE MEET THE DEFINITION OF A BROWNFIELD SITE (REUSE OF WHICH MAY BE COMPLICATED BY THE PRESENCE OR WASTE, PETROLEUM, POLLUTANT, OR CONTAMINANT)?	· · · · · · · · · · · · · · · · · · ·		⊠yes ∐no
2. IS THE SITE LISTED ON THE NATIONAL PRIORITIES LIST?			∐yes ⊠no
3. IS THE SITE LISTED ON THE NYS REGISTRY OF INACTIVE HAZARI IF YES, PLEASE PROVIDE: SITE # CLASS #	DOUS WASTE DISPOS	AL SITES?	∐yes ⊠no
4. IS THE SITE SUBJECT TO A PERMIT UNDER ECL ARTICLE 27, TITL STATUS FACILITY?	· .		∐yes ⊠no
5. IS THE SITE SUBJECT TO A CLEANUP ORDER UNDER NAVIGATION TITLE 10? (SEE NOTE 1)			∐yes ⊠no
6. IS THE SITE SUBJECT TO A STATE OR FEDERAL ENFORCEMENT A OR PETROLEUM? (SEE NOTE 1)	CTION RELATED TO	HAZARDOUS WASTE	□yes ⊠no
Project Description			
PLEASE ATTACH A DESCRIPTION OF THE PROJECT WHICH INCLUDE	ES THE FOLLOWING (COMPONENTS: (SEE ATTAC	CHMENT B)

• PURPOSE AND SCOPE OF THE PROJECT • ESTIMATED PROJECT SCHEDULE

Site's Environmental History
TO THE EXTENT THAT EXISTING INFORMATION/STUDIES/REPORTS ARE AVAILABLE TO THE APPLICANT, PLEASE ATTACH THE
FOLLOWING:
1. ENVIRONMENTAL DATA (SEE ATTACHMENTS G AND H)
A PHASE I ENVIRONMENTAL SITE ASSESSMENT REPORT PREPARED IN ACCORDANCE WITH ASTM E 1527 (American Society for Testing
and Materials: Standard Practice for Environmental Site Assessments: Phase I Environmental Site Assessment Process), AND ALL ENVIRONMENTAL REPORTS RELATED TO CONTAMINANTS ON OR EMANATING FROM THE SITE.
IF A FINAL INVESTIGATION REPORT IS INCLUDED, INDICATE WHETHER IT MEETS THE REQUIREMENTS OF ECL ARTICLE 27-1415(2):
I ATRAL REVESTIONTION REPORT IS RECEDED, REDEATE WRITTING IT MEETS THE REQUIREMENTS OF ECE ARTICLE 27 1415(2).
X YES INO
2. OWNERS (SEE ATTACHMENT H)
A LIST OF PREVIOUS OWNERS WITH NAMES, LAST KNOWN ADDRESSES AND TELEPHONE NUMBERS (DESCRIBE APPLICANT'S
RELATIONSHIP, IF ANY, TO EACH PREVIOUS OWNER LISTED. IF NO RELATIONSHIP, PUT "NONE").
3. OPERATORS (SEE ATTACHMENT H)
A LIST OF PREVIOUS OPERATORS WITH NAMES, LAST KNOWN ADDRESSES AND TELEPHONE NUMBER (DESCRIBE APPLICANT'S RELATIONSHIP, IF ANY, TO EACH PREVIOUS OPERATOR LISTED, IF NO RELATIONSHIP, PUT "NONE").
KELATIONSHIF, IF ANT, TO EACH FREVIOUS OFERATOR LISTED. IF NO RELATIONSHIF, FUT NONE).
Contact List Information (SEE ATTACHMENT I)
PLEASE ATTACH, AT A MINIMUM, THE NAMES AND ADDRESSES OF THE FOLLOWING:
1. THE CHIEF EXECUTIVE OFFICER AND ZONING BOARD CHAIRPERSON OF EACH COUNTY, CITY, TOWN AND VILLAGE IN WHICH THE SITE IS LOCATED.
2. RESIDENTS, OWNERS, AND OCCUPANTS OF THE SITE AND PROPERTIES ADJACENT TO THE SITE.
3. LOCAL NEWS MEDIA FROM WHICH THE COMMUNITY TYPICALLY OBTAINS INFORMATION.
4. THE PUBLIC WATER SUPPLIER WHICH SERVICES THE AREA IN WHICH THE SITE IS LOCATED.
5. ANY PERSON WHO HAS REQUESTED TO BE PLACED ON THE SITE CONTACT LIST.
6. THE ADMINISTRATOR OF ANY SCHOOL OR DAY CARE FACILITY LOCATED ON OR NEAR THE SITE.
7. THE LOCATION OF A DOCUMENT REPOSITORY FOR THE PROJECT (E.G., LOCAL LIBRARY)

7.	THEL	OCATIO	N OF	A DO	CUMENT	REPOS	SITORY	FOR T	HE PR	OJECT	(E.G.	, LOCAL	LIBRA	RY
_														_

Contaminant Information (SEE ATTACHMENT J)

INDICATE KNOWN OR SUSPECTED CONTAMINANTS AND THE MEDIA WHICH ARE KNOWN OR SUSPECTED TO HAVE BEEN AFFECTED:

ADJEATE ANOWA ON BODI DETED CONTINUENTION AD THE MEDIT WHEN THE ANOWA ON BODI DETED TO MAY BEEN AT PECTED.						
Contaminant Category	Soil	Groundwater	Surface Water	Sediment	Soil Gas	
Petroleum						
Chlorinated Solvents						
Other VOCs						
SVOCs						
Metals					•	
Pesticides						
PCBs						
Other*						

*Please describe:_

Land Use H	actors (Please	e refer to ECL	§ 27-1415(3)		
Current Use:	Residential	Commercial	🛛 Industrial	Other	
Future Use:	🖾 Residential	🛛 Commercial	🔲 Industrial	Other	
Please check t	he appropriate bo	exes and provide an	explanation as	an attachment if appropriate.	
					Yes No Unknown
1. Do current historical and/or recent development patterns support the proposed use?					
2. Is the propo	2. Is the proposed use consistent with applicable zoning laws/maps? (See Note 2)				

3. Is the proposed use consistent with applicable brownfield opportunity area designations? (See GML 970-r)	Yes No Unknown				
4. Is the proposed use consistent with applicable comprehensive community master plans, local waterfront revitalization plans, other adopted land use plans?					
5. Are there any Environmental Justice Concerns? (See §27-1415(3)(p)). (See Note 3)					
6. Are there any federal or State land use designations relating to this site?					
7. Do the population growth patterns and projections support the proposed use?					
8. Is the site accessible to existing infrastructure?					
9. Are there important cultural resources, including federal or state historic or heritage sites or Native American religious sites proximate to the site?					
10. Are there important federal, state or local natural resources, including waterways, wildlife refuges, wetlands, or critical habitats of endangered or threatened species proximate to the site? (See Note 4)					
11. Are there floodplains proximate to the site?					
12. Are there any institutional controls currently applicable to the site?					
13. Describe on attachment the proximity to real property currently used for residential use, and to urban, con industrial, agricultural, and recreational areas. (SEE ATTACHMENT K)					
14. Describe on attachment the potential vulnerability of groundwater to contamination that might migrate from including proximity to wellhead protection and groundwater recharge areas. (SEE ATTACHMENT L)	om the site,				
15. Describe on attachment the geography and geology of the site. (SEE ATTACHMENT M)					
(Note: the 16th criteria relates to comments from the public, which would not be received at the time of application	ation)				
	· · · · · · · · · · · · · · · · · · ·				
Statement of Certification (By applicant who is an individual) I hereby affirm that information provided on this form and its attachments is true and complete to the best of r belief. I am aware that any false statement made herein is punishable as a Class A misdemeanor pursuant to so Penal Law.					
Date: Signature: Print Name:					
(By an applicant other than an individual) (See attached Statement of Certification) I certify that I am <u>SR</u> . <u>UP</u> (title) of TRC Companies, Inc.; that I am authorized by that entity to make this application; that this application was prepared by me or under my supervision and direction; and that information provided on this form and its attachments is true and complete to the best of my knowledge and belief. I am aware that any false statement made herein is punishable as a Class A misdemeanor pursuant to Section 210.45 of the Penal Law. Date: <u>S/23/04</u> Signature: <u>Print Name</u> : <u>MicHACC</u> . Sacura					
application; that this application was prepared by me or under my supervision and direction; and that informat form and its attachments is true and complete to the best of my knowledge and belief. I am aware that any fal- herein is punishable as a Class A misdemeanor pursuant to Section 210.45 of the Penal Law.	se statement made				

One (1) copy must be sent to the DEC regional contact in the regional office covering the county in which the site is located. Please check our website for the address of our regional offices: <u>http://www.dec.state.ny.us/website/der/index.html</u>

FOR DEPARTMENT USE ONLY	ζ		
BCP SITE NO:	BCP SITE T&A CODE:	PROJECT MANAGER:	L

Brownfield Cleanup Program (BCP) Application

Notes

<u>Note 1</u>: In 1994, Con Edison and NYSDEC entered into an Order on Consent, executed on November 4, 1994, modified on March 27, 1995, and supplemented on October 23, 1997 (collectively, the "1994 Consent Order") that required Con Edison to clean up spills at a number of sites throughout its service territory, including spills at the Waterside Generating Station. All spills referenced in the 1994 Consent Order pertaining to the Waterside Generating Station have been cleaned up. These spills have been closed out by NYSDEC.

<u>Note 2</u>: Certain potential uses of the Site are consistent with applicable zoning requirements. Furthermore, the Agreement of Sale between Con Edison and the Developer, East River Realty Company, LLC, requires the Developer to seek zoning changes to achieve an FAR of 12, which are consistent with land use patterns in the area.

<u>Note 3</u>: Applicant does not believe that the project will result in a disproportionate adverse environmental impact on the community. For a full discussion of the potential environmental impacts of the project, please see the recently completed Final Generic Environmental Impact Statement (ENB February 04, 2004).

Note 4: The East River is proximate to the Site.

Consolidated Edison Company of New York, Inc.

NEW YORK STATE DEPARTMENT OF ENVIRONMENTAL CONSERVATION

BROWNFIELD CLEANUP PROGRAM (BCP) APPLICATION ECL ARTICLE 27 / TITLE 14

Applicant Information				
NAME Consolidated Edison Company of New Y	ork, Inc.	· · ·		
ADDRESS 4 Irving Place		· · ·		
CITY/TOWN New York, NY		ZIP CODE 10003		
PHONE (212) 460-4600	FAX		E-MAIL	
NAME OF APPLICANT'S REPRESENTATIVE	Robert P. Stelben			
ADDRESS 4 Irving Place				
CITY/TOWN New York, NY		ZIP CODE 10003		
PHONE (212) 460-2786	FAX (212) 260-5713		E-MAIL stelbenr@coned.com	
THE APPLICANT MUST CERTIFY THAT IT IS I ONE OF THE BOXES BELOW:	EITHER A PARTICIPAN	I OR VOLUNTEER IN AC	CCORDANCE WITH ECL § 27-1405 (1) BY CHECKING	
PARTICIPANT An applicant who either 1) was the owner of the site disposal of hazardous waste or discharge of petroleu person responsible for the contamination, unless the a result of ownership, operation of, or involvement v to the disposal of hazardous waste or discharge of pe	im or 2) is otherwise a liability arises solely as with the site subsequent	 VOLUNTEER An applicant other than a participant, including an applicant whose liability arises solely as a result of ownership, operation of or involvement with the site subsequent to the disposal of hazardous waste or discharge of petroleum. NOTE: By checking this box, the applicant certifies that he/she has exercised appropriate care with respect to the hazardous waste found at the facility by taking reasonable steps to: i) stop any continuing discharge; ii) prevent any threatened future release; and iii) prevent or limit human, environmental, or natural resource exposure to any previously released hazardous waste. 		
Applicant Relationship to Property (check one):				
	ential /Future Purchaser	Other		
Current Owner/Operator Inform	nation.	Contraction of the second s		
OWNER'S NAME (if different from applicant) (S	ame as above)			
ADDRESS (Same as above)				
CITY/TOWN (Same as above)		ZIP CODE (Same as at	pove)	
PHONE (Same as above)	FAX (Same as above)		E-MAIL (Same as above)	
OPERATOR'S NAME (if different from applicant)	Remediation Contractor	under the VCO: TRC Corr	ipanies, Inc.	
ADDRESS 1200 Wall Street West, 2 nd Floor		<u> </u>	·	
CITY/TOWN Lyndhurst, NJ		ZIP CODE 07071		
PHONE (201) 933-5541	FAX (201) 933-5601	••••••••••••••••••••••••••••••••••••••	E-MAIL emalley@trcsolutions.com	

10/9/03

Starting and a starting of the			and the second			
Site Information						
SITE NAME The Greater Waterside Site (the "Site")						
SITE ADDRESS (SEE ATTACHMENT A) C COUNTY (SEE ATTACHMENT A)	CITY/TOWN (SEE AT	SITE SIZE (ACRES) (S	ZIP CODE (SEE ATTACHM	ENTA)		
LATITUDE (SEE ATTACHMENT A)	·	LONGITUDE (SEE AT	,, ,, ,,,			
			ala de la constitue de la const			
	PLEASE ATTACH A COUNTY TAX MAP WITH IDENTIFIER NUMBERS, ALONG WITH ANY FIGURES NEEDED TO SHOW THE LOCATION AND BOUNDARIES OF THE SITE. ALSO INCLUDE A USGS 7.5 MINUTE QUAD MAP IN WHICH THE SITE IS LOCATED.					
1. DO THE SITE BOUNDARIES CORRESPOND TO IF NO, PLEASE ATTACH A METES AND BOUN			ACHMENTS C-F)	□YES	⊠NO	
2. IS THE SITE PART OF A DESIGNATED BROWN TO GML970-R? IF YES, IDENTIFY AREA (NAMI	E)			□YES	⊠NO	
3. IS THE SITE PART OF A DESIGNATED EN-Zone IF YES, IDENTIFY AREA (NAME)	PURSUANT TO TL §	21(b)(6).		☐ YES	⊠NO	
Applicant Eligibility Information (Please refer to l	ECL § 27-1407)				
1. ARE ANY ENFORCEMENT ACTIONS PENDING	AGAINST THE APPLI	CANT REGARDING TH	IS SITE? (SEE NOTE 1)	YES	⊠NO	
2. IS THE APPLICANT SUBJECT TO AN OUTSTAN	NDING CLAIM BY THE	E SPILL FUND FOR THIS	SITE?	YES		
3. HAS THE APPLICANT VIOLATED ANY PROVIS	SION OF ECL ARTICLI	E 27? (SEE NOTE 5)		⊠ YES		
4. HAS THE APPLICANT BEEN PREVIOUSLY DEM	NIED ENTRY TO THE	BCP?	20 c	□YES	⊠NO	
5. HAS THE APPLICANT COMMITTED A NEGLIG WASTE OR PETROLEUM?	ENT OR INTENTIONA	LLY TORTIOUS ACT RI	EGARDING HAZARDOUS	YES	⊠NO	
6. HAS THE APPLICANT BEEN CONVICTED OF A BRIBERY, PERJURY, THEFT, OR OFFENSE AGA				⊠YES	□ NO	
7. HAS THE APPLICANT KNOWINGLY FALSIFIEI FACTS IN A MATTER RELATED TO THE DEPA		ONCEALED MATERIAL		□YES	⊠NO	
8. HAS THE APPLICANT, BASED ON THE PROVIS FEDERAL OR STATE LAW), COMMITTED AN A COULD BE THE BASIS FOR DENIAL OF A BCP	ACT OR FAILED TO A			YES	⊠NO	
Site Eligibility Information (Please	refer to ECL §	27-1405)				
1. DOES THE SITE MEET THE DEFINITION OF A REUSE OF WHICH MAY BE COMPLICATED BY WASTE, PETROLEUM, POLLUTANT, OR CONT	THE PRESENCE OR I	,		⊠YES	□NO	
2. IS THE SITE LISTED ON THE NATIONAL PRIO	RITIES LIST?			□YES	⊠no	
3. IS THE SITE LISTED ON THE NYS REGISTRY C IF YES, PLEASE PROVIDE: SITE #	DF INACTIVE HAZARI	OUS WASTE DISPOSAI	L SITES?	□YES	⊠NO	
4. IS THE SITE SUBJECT TO A PERMIT UNDER EC STATUS FACILITY?	CL ARTICLE 27, TITLE	E 9, OTHER THAN AN IN	TERIM	□YES	⊠NO	
5. IS THE SITE SUBJECT TO A CLEANUP ORDER TITLE 10? (SEE NOTE 1)	UNDER NAVIGATION	LAW ARTICLE 12 OR H	ECL ARTICLE 17	□YES	⊠NO	
6. IS THE SITE SUBJECT TO A STATE OR FEDERA OR PETROLEUM? (SEE NOTE 1)	AL ENFORCEMENT A	CTION RELATED TO HA	ZARDOUS WASTE	□YES	⊠NO	
Project Description						
PLEASE ATTACH A DESCRIPTION OF THE PROJ	ECT WHICH INCLUDE	ES THE FOLLOWING CO	MPONENTS: (SEE ATTACHN	MENT B)		

• PURPOSE AND SCOPE OF THE PROJECT • ESTIMATED PROJECT SCHEDULE

	· · · · · · · · · · · · · · · · · · ·				• Manual Andrews and Manual Andrews and Annual Manual Andrews and Annual Andrews Andrews Andrews Andrews Andrew
Site's Environm	ental History				
TO THE EXTENT THA	T EXISTING INFORMAT	ION/STUDIES/REPORTS	ARE AVAILABLE TO T	HE APPLICANT, PLEASE	ATTACH THE
FOLLOWING:					
	ADATA (SEE ATTACHN NMENTAL SITE ASSESSI		ED IN ACCORDANCE W	/ITH ASTM E 1527 (Ameri	can Society for Testing
and Materials: Standar	d Practice for Environment	al Site Assessments: Phase	I Environmental Site Asse	ssment Process), AND ALL	
	TO CONTAMINANTS O			REQUIREMENTS OF ECL	ADTICIE 27 1415(2).
IF A FINAL INVESTI	GATION REPORT IS INC	LUDED, INDICATE WIT	EINERII MEEIS INET	CEQUIREMENTS OF ECL	ARTICLE 27-1413(2):
🖾 YES 📋 NO					
2. OWNERS (SEE AT			PESSES AND TELEPHON	E NUMBERS (DESCRIBI	ADDI ICANT'S
	ANY, TO EACH PREVIOU				SAIT LICANT 5
3. OPERATORS (SEE	E ATTACHMENT H)			·	
				HONE NUMBER (DESCR)	BE APPLICANT'S
,	ANY, TO EACH PREVIOU		,	201 "NUNE").	
Contact List Inf	formation (SEE	ATTACHMEN	C.D.		
PLEASE ATTACH, AT	A MINIMUM, THE NAM	ES AND ADDRESSES OF	THE FOLLOWING:		
	FIVE OFFICER AND ZON	ING BOARD CHAIRPER	SON OF EACH COUNTY	, CITY, TOWN AND VIL	LAGE IN WHICH THE
SITE IS LOCATED.		· <u>·······················</u> ············	· · · · · · · · · · · · · · · · · · ·	<u> </u>	
2. RESIDENTS, OWNE	RS, AND OCCUPANTS O	F THE SITE AND PROPE	ERTIES ADJACENT TO T	HE SITE.	
3. LOCAL NEWS MED	IA FROM WHICH THE C	OMMUNITY TYPICALL	Y OBTAINS INFORMATI	ION	
4. THE PUBLIC WATE	R SUPPLIER WHICH SER	VICES THE AREA IN W	HICH THE SITE IS LOCA	ATED.	
5. ANY PERSON WHO	HAS REQUESTED TO B	E PLACED ON THE SITE	CONTACT LIST.		
6. THE ADMINISTRAT	OR OF ANY SCHOOL OF	R DAY CARE FACILITY	LOCATED ON OR NEAR	R THE SITE.	
7. THE LOCATION OF	A DOCUMENT REPOSIT	ORY FOR THE PROJECT	(E.G., LOCAL LIBRAR	Y)	
Contaminant In	formation (SEI	E ATTACHMEN	ТЛ		an an an an an an
INDICATE KNOWN OF	R SUSPECTED CONTAM	INANTS AND THE MED	IA WHICH ARE KNOWN	OR SUSPECTED TO HA	VE BEEN AFFECTED:
Contaminant Category	Soil	Groundwater	Surface Water	Sediment	Soil Gas
Petroleum				· · · · · · · · · · · · · · · · · · ·	
Chlorinated Solvents		· · · · · · · · · · · · · · · · · · ·	<u> </u>		
Other VOCs	<u> </u>				
				<u> </u>	

Contaminant Category	Soil	Groundwater	Surface Water	Sediment	Soil Gas		
Petroleum							
Chlorinated Solvents							
Other VOCs							
SVOCs							
Metals							
Pesticides							
PCBs							
Other*							

*Please describe:

Land Use Factors (Please refer to ECL § 27-1415(3))				
Current Use: Residential Commercial Industrial Other				
Future Use: 🛛 Residential 🖾 Commercial 🔲 Industrial 🔲 Other				
Please check the appropriate boxes and provide an explanation as an attachment if appropriate.				
	Yes No Unknown			
1. Do current historical and/or recent development patterns support the proposed use?				
2. Is the proposed use consistent with applicable zoning laws/maps? (See Note 2)				

	Yes No	Unknown		
3. Is the proposed use consistent with applicable brownfield opportunity area designations? (See GML 970-r)				
4. Is the proposed use consistent with applicable comprehensive community master plans, local waterfront revitalization plans, other adopted land use plans?				
5. Are there any Environmental Justice Concerns? (See §27-1415(3)(p)). (See Note 3)				
6. Are there any federal or State land use designations relating to this site?				
7. Do the population growth patterns and projections support the proposed use?				
8. Is the site accessible to existing infrastructure?				
9. Are there important cultural resources, including federal or state historic or heritage sites or Native American religious sites proximate to the site?				
10. Are there important federal, state or local natural resources, including waterways, wildlife refuges, wetlands, or critical habitats of endangered or threatened species proximate to the site? (See Note 4)				
11. Are there floodplains proximate to the site?				
12. Are there any institutional controls currently applicable to the site?				
13. Describe on attachment the proximity to real property currently used for residential use, and to urban, commercial, industrial, agricultural, and recreational areas. (SEE ATTACHMENT K)				
14. Describe on attachment the potential vulnerability of groundwater to contamination that might migrate from the site, including proximity to wellhead protection and groundwater recharge areas. (SEE ATTACHMENT L)				

15. Describe on attachment the geography and geology of the site. (SEE ATTACHMENT M)

(Note: the 16th criteria relates to comments from the public, which would not be received at the time of application)

Statement of Certification

(By applicant who is an individual)

I hereby affirm that information provided on this form and its attachments is true and complete to the best of my knowledge and belief. I am aware that any false statement made herein is punishable as a Class A misdemeanor pursuant to section 210.45 of the Penal Law.

Date: _____ Signature: ____

Print Name:

(By an applicant other than an individual)

I certify that I am Vice President of Consolidated Edison Company of New York, Inc.; that I am authorized by that entity to make this application; that this application was prepared by me or under my supervision and direction; and that information provided on this form and its attachments is true and complete to the best of my knowledge and belief. I am aware that any false statement made herein is punishable as a Class A misdemeanor pursuant to Section 210.45 of the Penal Law.

Print Name: Robert P. Stelben

SUBMITTAL INFORMATION:

Four (4) complete copies, one with original signatures, are required.

- Three (3) of the copies, one with original signatures, must be sent to: Chief, Site Control Section New York State Department of Environmental Conservation Division of Environmental Remediation 625 Broadway Albany, NY 12233-7020
- One (1) copy must be sent to the DEC regional contact in the regional office covering the county in which the site is located. Please check our website for the address of our regional offices: <u>http://www.dec.state.ny.us/website/der/index.html</u>

FOR DEPARTMENT USE ONLY	<u>/</u>	· · · · · · · · · · · · · · · · · · ·	
BCP SITE NO:	BCP SITE T&A CODE:	PROJECT MANAGER:	

Brownfield Cleanup Program (BCP) Application

Notes

<u>Note 1</u>: In 1994, Con Edison and NYSDEC entered into an Order on Consent, executed on November 4, 1994, modified on March 27, 1995, and supplemented on October 23, 1997, (collectively, the "1994 Consent Order") that required Con Edison to clean up spills at a number of sites throughout its service territory, including spills at the Waterside Generating Station. All spills referenced in the 1994 Consent Order pertaining to the Waterside Generating Station have been cleaned up. These spills have been closed out by NYSDEC.

<u>Note 2</u>: Certain potential uses of the Site are consistent with applicable zoning requirements. Furthermore, the Agreement of Sale between Con Edison and the Developer, East River Realty Company, LLC, requires the Developer to seek zoning changes to achieve an FAR of 12, which are consistent with land use patterns in the area.

<u>Note 3</u>: Applicant does not believe that the project will result in a disproportionate adverse environmental impact on the community. For a full discussion of the potential environmental impacts of the project, please see the recently completed Final Generic Environmental Impact Statement (ENB February 04, 2004).

Note 4: The East River is proximate to the Site.

<u>Note 5</u>: Con Edison has in the past been charged by NYSDEC with violations of Article 27 of the ECL. However, these violations have been resolved or are being resolved to NYSDEC's satisfaction. Further, NYSDEC has not relied on these violations as a basis for denying Con Edison permits under Article 27 of the ECL or any other provision of the ECL.

<u>Note 6</u>: In 1995, Con Edison pleaded guilty in 1995 to four counts involving the failure to report the release of asbestos from an August 1989 steam explosion in the Gramercy Park section of Manhattan, making false statements in connection therewith, and conspiracy to defraud the United States. Con Edison paid the fine and completed the probation to which it was sentenced by the United States District Court for the Southern District of New York. Con Edison has disclosed this conviction in its past application to NYSDEC for Waste Transporter Permits under Article 27 of the ECL and NYSDEC has not relied on these violations as a basis for denying Con Edison such permits.

Attachment A

Property Addresses and VCP Numbers

ATTACHMENT A

PROPERTY ADDRESSES AND VCP NUMBERS

COLLECTIVELY, THE GREATER WATERSIDE SITE

I. Property Name and Location -- Voluntary Cleanup Program Index No. D2-0001-01-03

- Parking Lot 685 First Avenue Manhattan, New York County, New York 10016 Block 945, Lot 33 (partial) Latitude N40° 44.822' Longitude W73° 58.261' VCP Site Number: V-00-429-2
- 2. 708 Office Building 708 First Avenue Manhattan, New York County, New York 10017 Block 970, Lot 1 (partial) Latitude N40° 44.847' Longitude W73° 58.210' VCP Site Number: V-00-432-2
- Waterside Generating Station 700 First Avenue Manhattan, New York County, New York 10017 Block 970, Lot 1 (partial) Latitude N40° 44.837' Longitude W73° 58.203' VCP Site Number: V-00-431-2

Attachment B

Project Description

ATTACHMENT B

PROJECT DESCRIPTION

1. <u>Project Purpose and Scope</u>

The purpose of the project is to transfer from the Voluntary Cleanup Program to the Brownfield Cleanup Program in order to complete a remedial scope of work at each property comprising the Greater Waterside Site. The scope of work for the Site is specified in the referenced NYSDEC-approved Remediation Work Plans for the Site for the properties located at 685, 700 and 708 First Avenue.

The objective of the work is to ready the Site for unrestricted development for residential and commercial use to a depth which is the higher of: the top of competent rock, the mean high water table, or a depth of 16 feet below grade ("Development Depth"). At and above that depth, site conditions will be remediated such that no deed restrictions, institutional or engineering controls or further consents, approvals or authorizations will be required by NYSDEC.

It is the further objective that, following completion of the site remediation activities and subject to any ground water monitoring that may be required, the Site will be in a condition to be improved to the Development Depth, including the installation of piles to the top of bedrock or caissons and dewatering as necessary, without the need for any special worker health and safety precautions or equipment during construction activities conducted above the Development Depth.

2. Estimated Project Schedule

The estimated project schedule is provided in the above-mentioned NYSDEC-approved Remediation Work Plans for the properties comprising the Greater Waterside Site, and in the monthly updates provided by TRC to NYSDEC.

Attachment C (Site Information)

Site Surveys

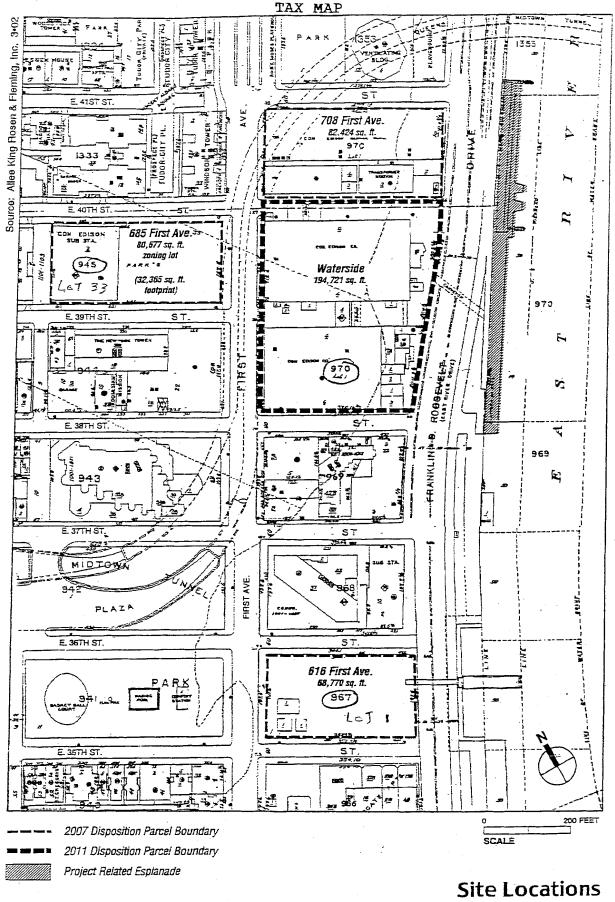
Attachment D (Site Information)

 \overline{r}

Tax Map

 \bigcirc

 $\langle \rangle$



Case No. 01-E-0377

1

Figure S-2

Attachment E (Site Information)

Metes and Bounds

 $\frac{1}{2}$

ATTACHMENT E

708 FIRST AVENUE

PROPERTY DESCRIPTION

ALL that certain plot, piece or parcel of land, situate, lying and being in the Borough of Manhattan, City, County and State of New York, bounded and described as follows:

BEGINNING at the corner formed by the intersection of the southerly line of East 41st Street with the easterly line of First Avenue;

RUNNING THENCE easterly, along the southerly line of East 41st Street, 422'-10" to the corner formed by the intersection of the southerly line of East 41st Street with the westerly line of Franklin D. Roosevelt Drive;

THENCE southerly, along the westerly line of Franklin D. Roosevelt Drive, 161'- 9 5/8" to a point of curvature therein;

THENCE southerly, still along the westerly line of Franklin D. Roosevelt Drive on the arc of a circle curving to the right having a radius of 2431'-8" and a central angle of 0°-50'-55", 36'-0¹/4";

THENCE westerly, parallel with the southerly line of East 41st Street, 411'-7 3/8" to a point in the easterly line of First Avenue;

THENCE northerly, along the easterly line of First Avenue, 197'-6" to the point or place of BEGINNING.

ATTACHMENT E

700 FIRST AVENUE (WATERSIDE)

PROPERTY DESCRIPTION

ALL that certain plot, piece or parcel of land, situate, lying and being in the Borough of Manhattan, City, County and State of New York, bounded and described as follows:

BEGINNING at the corner formed by the intersection of the northerly line of East 38th Street with the easterly line of First Avenue;

RUNNING THENCE northerly along the easterly line of First Avenue, 515'-0";

THENCE easterly, along with the northerly line of East 38th Street, 411'-7 3/8" to a point in the westerly line of Franklin D. Roosevelt Drive;

THENCE southerly, along the westerly line of Franklin D. Roosevelt Drive on the arc of a circle curving to the right having a radius of 2431'-8" and a central angle of 6°-13'-3", 264'-2 5/8";

THENCE southerly, still along the westerly line of Franklin D. Roosevelt Drive, 56'-41/4" to an angle point therein;

THENCE easterly, still along the westerly line of Franklin D. Roosevelt Drive and parallel with the northerly line of East 38th Street, 1'-2 3/8" to an angle point therein.

THENCE southerly, still along the westerly line of Franklin D. Roosevelt Drive, 200'-3 1/8" to the corner formed by the intersection of the northerly line of East 38th Street with the westerly line of Franklin D. Roosevelt Drive;

THENCE westerly, along the northerly line of East 38th Street, 336'-10 3/8" to the point or place of BEGINNING.

ATTACHMENT E

PORTION OF 685 FIRST AVENUE¹

PROPERTY DESCRIPTION

ALL that certain plot, piece or parcel of land, situate, lying and being in the Borough of Manhattan, County, City and State of New York, bounded and described as follows:

BEGINNING at the corner formed by the intersection of the northerly line of East 39th Street with the westerly line of First Avenue;

RUNNING THENCE westerly, along the northerly line of East 39th Street, 163'-101/2";

THENCE northerly, parallel with the westerly line of First Avenue, 197'-6" to a point in the southerly line of East 40th Street;

THENCE easterly, along the southerly line of East 40^{th} Street, $163'-10\frac{1}{2}$ " to the corner formed by the intersection of the southerly line of East 40^{th} Street with the westerly line of First Avenue;

THENCE southerly, along the westerly line of First Avenue, 197'-6" to the point or place of BEGINNING.

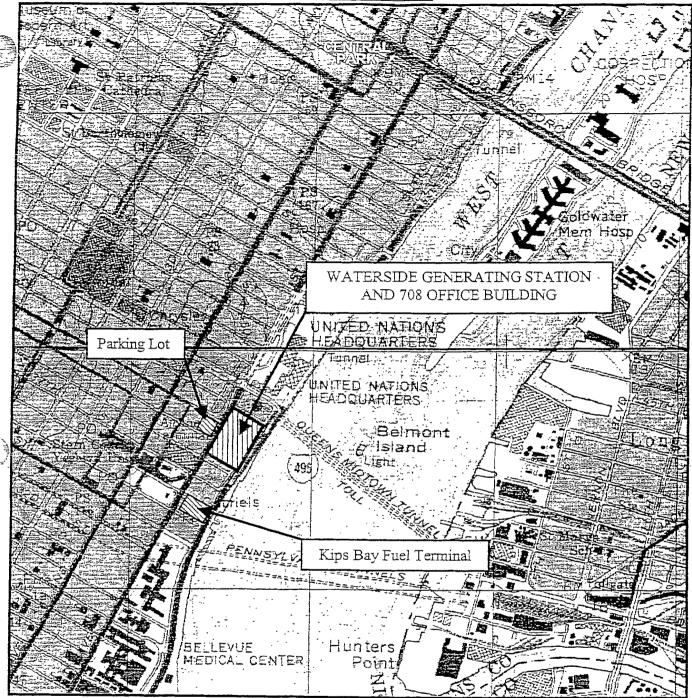
¹ This does <u>not</u> include the portion of 685 First Avenue to be retained by Con Edison under the Sale Agreement.

Attachment F (Site Information)

USGS 7.5 Minute Quad Maps

ATTACHMENT F

USGS QUAD MAP



<u>SOURCE:</u> 3-D Topoquads, Copyright 1999, DeLorme Yarmouth, ME 04096. Source Data: USGS 7.5-minute topographic map quadrangles for Brooklyn, NY and Central Park, NY-NJ.

A	
वर	h

*	First Avenue Properties	
	General Location Map	
	Figure 1	

<u>SCALE:</u> 1:14,000



Attachment G

Voluntary Cleanup Program Agreement

NEW YORK STATE DEPARTMENT OF ENVIRONMENTAL CONSERVATION

VOLUNTARY CLEANUP ORDER /INDEX NUMBER: D2-0001-01-03

In the Matter of the Implementation of a Remedial Response Program for:

TRC East Side Properties (Four Sites), N.Y. County (Manhattan), City of New York

by:

TRC Companies, Inc. (RESPONDENT TRC) and, FSM East River Associates LLC (RESPONDENT FSM)

Site Numbers	V-00429-2
	V-00430-2
	V-00431-2
	V-00432-2
	EDMS 25308 v3

WHEREAS, the Department is responsible for enforcement of the ECL and the NL and _such laws provide the Department authority to enter into this Order;

WHEREAS, the Department has established a Voluntary Cleanup Program to address the environmental, legal and financial barriers that hinder the redevelopment and reuse of contaminated properties;

WHEREAS, Respondent TRC represents, and the Department relied upon such representations in entering into this Order, that Respondent TRC's involvement with the sites is limited to the following: Respondent TRC has or expects to take a possessory interest in the four related Sites subject to this Order from the current owner for the purpose of conducting only activities pursuant to the work plans or in preparation for or association with those; and, Respondent TRC will not undertake any redevelopment on the Sites and will be considered a responsible party as an innocent operator with respect to existing contamination upon taking a possessory interest in a site;

WHEREAS, Respondent FSM represents that it is expected to become the fee owner of the Sites referenced herein contingent upon the occurrence of certain future events;

WHEREAS, Respondent TRC represents, and the Department relied upon such representations in entering into this Order, that (A) portions of the Sites are subject to obligations imposed under the following Administrative Orders on Consent between the current owner of the Sites and the Department: (i) NYSDEC Index No. R2-1023-88-06 et seq., dated November 4, 1994 and (ii) NYSDEC Index No. D2-0003-96-12 et seq., dated October 23, 1997 (the "Existing

Consent Orders") and (B) Respondent TRC will perform the outstanding investigation, remedial and reporting obligations imposed under the Existing Consent Orders with regard to the Sites as part of the work under this Order. Nothing contained herein constitutes a release for the named Respondent in the above referenced Existing Consent Orders from any obligations incurred pursuant to those Orders;

WHEREAS, the parties are entering into this Order in order to set forth a process through which the Department will approve and the Volunteer will implement activities designed to address in whole or in part environmental contamination at the Site; and,

WHEREAS, the Department has determined that it is in the public interest to enter into this Order as a means to address environmental issues at the sites with private funds while ensuring the protection of human health and the environment;

NOW, THEREFORE, IN CONSIDERATION OF AND IN EXCHANGE FOR THE MUTUAL COVENANTS AND PROMISES, THE PARTIES AGREE TO THE FOLLOWING AND IT IS SO ORDERED:

I. <u>Site Specific Definitions</u>

For purposes of this Order, the terms set forth in the Glossary attached to, and made a part of, this Order shall have the meanings ascribed to them in that Glossary. In addition, for purposes of this Order, the following terms shall have the following meanings:

A. "Contemplated Use": Unrestricted uses for each of the Sites.

B. "Existing Contamination": Existing contamination is described as follows for each Site subject to this Order:

1. <u>Parking Lot, 685 First Avenue</u>, (V-00429-2); soil and groundwater contaminants including, but not limited to, lead, petroleum, gasoline and associated breakdown products associated with the operation of a former underground storage tank ("UST") and fleet fueling, including separate phase hydrocarbons ("SPH") and benzene, toluene, ethylbenzene and xylene ("BTEX"), as set forth in,

- "Phase I Environmental Site Assessment, 40th Street and First Avenue Property," Foster Wheeler, September 1998;

-"Underground Storage Tank Closure Report, East 40th Street," Clean Venture, Inc., December 1998;

- "Investigation Report 39th Street Parking Lot, Roy F. Weston, Inc.", June 1999;

- "Site Investigation Report, 1st Avenue & 39th Street," Jacques Whitford Companies, Inc., June 2000;

2. <u>Kips Bay Fuel Terminal, 616 First Avenue</u>, (V-00430-2); Soil and groundwater contaminants including, but not limited to, petroleum and associated breakdown products, including non-aqueous phase liquid ("NAPL") derived from fuel oil UST and pipeline operations, polychlorinated biphenyls ("PCB") from transformers in soil, polynuclear aromatic hydrocarbons ("PAH") from historic fill materials in site soils as set forth in,

- "Phase I Environmental Site Assessment, Kips Bay Fuel Oil Terminal," Foster Wheeler Environmental Corp., September 1998;

- "Phase II Environmental Site Assessment, Kips Bay Oil Terminal," GZA GeoEnvironmental, Inc., March 2000;

- "Well Gauging Monitoring Report, Kips Bay Fuel Oil Terminal," Jacques Whitford Company, November 2000;

3. <u>708 Office Bldg.</u>, <u>708 First Avenue</u>, (V-00431-2); Soil and groundwater contaminants including but not limited, mercury, barium, PAH, VOC and petroleum related compounds including but not limited to, BTEX from manufactured gas plant ("MGP") operations and petroleum and antifreeze spills as set forth in,

- "Phase I Environmental Site Assessment, 708 First Avenue," Foster Wheeler Environmental Corp., December 1998;

- "Phase II Environmental Site Assessment, Waterside Generating Station and 708 First Avenue Properties," Foster Wheeler Environmental Corp., March 2000; and,

4. <u>Waterside Generating Station, 700 First Avenue</u>, (V-00432-2), soil contamination including but not limited to BTEX, PAH, napthalene and PCB AND groundwater contamination including but not limited to BTEX, PAH, volatile organic compounds ("VOC") and heavy metals as set forth in,

- "Phase I Environmental Site Assessment, Waterside Generating Station," Foster Wheeler Environmental Corp., January 2000;

- "Phase II Environmental Site Assessment, Waterside Generating Station and 708 First Avenue Properties, foster Wheeler Environmental Corp., March 2000.

The term also includes contamination encountered during the course of this Order's implementation, the nature and extent of which were unknown or inadequately characterized as of the effective date of this Order, but which shall have been fully characterized to the Department's satisfaction.

C. "Site": EACH OF those four properties described below shall be a Site:

1. <u>Parking Lot, 685 FIRST AVENUE</u>, partial Block 945, Lot 33 (V-00429-2). The Site is bordered by East 40th Street to the north, First Avenue to the east, East 39th Street to the south and a Con Ed substation to the west;

2. <u>Kips Bay Fuel Terminal, 616 First Avenue</u>, Block 967, Lot 1 (V-00430-2). The Site is bordered by East 36th street to the north, the Franklin D. Roosevelt ("FDR") Drive to the east, East 35th Street to the south, and First Avenue to the west;

3. <u>708 Office Bldg.</u>, <u>708 First Avenue</u>, Block 970, Lot 1 (partial) (V-00431-2). The Site is bordered by East 41st Street to the north, the FDR Drive to the east, the Waterside generating station (East 40th Street) to the south, and First Avenue to the west; and,

4. <u>Waterside Generating Station</u>, Block 970, Lot I (partial) (V-00432-2). The Site is bordered by East 40th Street and buildings associated with Con Edison's 708 first Avenue Site to the north, FDR Drive to the east, 38th Street to the south, and First Avenue to the west.

5. The parties to this Order understand that each property described in Section I.C, herein, will be treated as a "Site", and a separate Remediation Work Plan, within the meaning of Section II.A.3 herein, will be submitted for each Site, and a separate final report, pursuant to Section II.D corresponding to each Remediation Work Plan will be submitted for Department approval, the parties have agreed that each such Remediation Work Plan will be subject to the provisions of Section II.E.1.

6. Exhibit "A" of this Order is a map of the Sites showing the general locations.

D. "RESPONDENT TRC": TRC Companies, Inc. is a Delaware Corporation doing business in the State of Connecticut with offices located at 5 Waterside Crossing, Windsor, Connecticut 06095.

E. "Respondent FSM": Respondent FSM Associates LLC is a New York limited liability company with offices located at 299 Park Avenue, New York, N.Y. 10171.

F. "Volunteer": Respondent TRC and Respondent FSM, collectively and individually.

II. <u>Development</u>, Performance and Reporting of Work Plans

A. <u>Work Plan Labels</u>

The work plans ("Work Plan" or "Work Plans") under this Order shall be captioned as follows:

1. "Investigation Work Plan" if the Work Plan provides for the investigation of the nature and extent of contamination at the Site;

2. "IRM Work Plan" if the Work Plan provides for an interim remedial measure:

3. "Remediation Work Plan" if the Work Plan provides for the Site's remediation to cleanup levels sufficient to allow the Contemplated Use of the Site to proceed; or
4. "OM&M Work Plan" if the Work Plan provides for post-remedial

construction operation, monitoring and maintenance.

B. <u>Submission/Implementation of Work Plans</u>

1. Proposed Work Plans shall be submitted for the Department's review and approval and shall include, at a minimum, a chronological description of the anticipated activities, a schedule for performance of those activities, and sufficient detail to allow the Department to evaluate a Work Plan. A Professional Engineer must prepare, sign, and seal all Work Plans other than an Investigation Work Plan. Upon the Department's written approval of a Work Plan, such Department-approved Work Plan shall be incorporated into and become an enforceable part of this Order and shall be implemented in accordance with the schedule contained therein. If a proposed Work Plan is rejected by the Department, Volunteer shall elect in writing within 10 Days to: (i) modify or expand it; (ii) complete any other Departmentapproved Work Plan(s); (iii) invoke the dispute resolution provisions of this Order pursuant to Paragraph XIII; or (iv) terminate this Order pursuant to the provisions set forth in Paragraph XII.

2. During all field activities, Volunteer shall have on-site a representative who is qualified to supervise the activities undertaken and who may be an outside consultant retained by Volunteer to perform such supervision.

C. <u>Revisions to Work Plans</u>

If revisions to a Work Plan are required to satisfy the objectives of such Work Plan, the parties will negotiate revisions which shall be attached to and incorporated into the relevant Work Plan and enforceable under this Order. If the parties cannot agree upon revisions to the relevant Work Plan, then unless the Volunteer invokes the dispute resolution provisions of this Order pursuant to Paragraph XIII, either party may terminate this Order pursuant to Paragraph XII.

D. <u>Submission of Final Reports</u>

In accordance with the schedule contained in a Work Plan, Volunteer shall submit a final report containing on the cover page the caption of that Work Plan as set forth in Subparagraph II.A of this Order. The final report pertaining to that Work Plan's implementation shall include but not be limited to: all data generated relative to the Site and all other information obtained as part of the implementation of the subject Work Plan; all of the assessments and evaluations required by the subject Work Plan; a statement of any additional data that must be collected; "asbuilt" drawings, to the extent necessary, showing all changes made during construction. Additionally, the final report relative to the Investigation Work Plan shall contain a certification by the person with primary responsibility for the day to day performance of the activities under

this Order that those activities were performed in full accordance with the Investigation Work Plan and all other final reports must contain such certification made by a professional engineer with primary responsibility for the day to day performance of the activities under this Order.

An OM&M Work Plan, if necessary, shall be submitted with the final report relative to an IRM Work Plan or a Remediation Work Plan.

E. <u>Review of Submittals</u>

1. The Department shall timely notify Volunteer in writing of its approval or disapproval of each submittal. All Department-approved submittals shall be incorporated into and become an enforceable part of this Order.

2. If the Department disapproves a submittal, it shall specify the reasons for its disapproval and may request Volunteer to modify or expand the submittal. Within 30 Days after receiving written notice that Volunteer's submittal has been disapproved, Volunteer shall either make a revised submittal that corrects the stated deficiencies or elect to terminate the Order pursuant to Paragraph XII. If the Volunteer submits a revised submittal and it is disapproved, the Department and Volunteer may pursue whatever remedies may be available under this Order or under law.

3. Within 30 Days of the Department's approval of a final report, such report must be submitted to the Department in an electronic format acceptable to the Department.

F. Department's Determination of Need for Remediation

In addition to the Department's approval of the final report, the Department will determine upon its approval of each final report dealing with the investigation of the Site whether remediation, or additional remediation as the case may be, is needed to allow the Site to be used for the Contemplated Use.

1. If the Department determines that remediation, or additional remediation, is not needed to allow the Site to be used for the Contemplated Use, the Department shall provide Volunteer with the Release described in Subparagraph II.H.

2. If the Department determines that remediation, or additional remediation, is needed to allow the Site to be used for the Contemplated Use, Volunteer may, at its sole discretion, submit for review and approval a proposed Work Plan (or a revision to an existing Remediation Work Plan for the Site) which addresses the remediation of Existing Contamination. Such proposed Work Plan shall include, among other requirements, an evaluation of the proposed remedy considering the factors set forth in 6 NYCRR 375-1.10(c). At a minimum, the remedial activities contemplated by the proposed Work Plan must eliminate or mitigate all significant threats to the public health or environment and must be protective for the safe implementation of the Site's contemplated Use. The Department will notice a proposed Work Plan addressing the Site's remediation for public comment in accordance with

Subparagraph II.G of this Order. If Volunteer elects not to develop a Work Plan under this Subparagraph or either party concludes that a mutually acceptable Work Plan under this Subparagraph cannot be negotiated, then this Order shall terminate in accordance with Paragraph XII.

G. Notice of Proposed Work Plan for the Site's Remediation

Whenever a Work Plan for the Site's remediation (other than an IRM Work Plan) is proposed, the Department will publish a notice in the Environmental Notice Bulletin to inform the public of the opportunity to submit comments on the proposed Work Plan within 30 Days after the date of the issue in which the notice appears. The Department shall mail an equivalent notice to the City of New York. The Department will notify Volunteer following the close of the public comment period whether the proposed Work Plan needs to be revised. If the Department determines that revisions are necessary to protect human health or the environment for the Contemplated Use, Volunteer agrees to negotiate revisions to the proposed Work Plan in accordance with Paragraph II.C. If the Department determines that no revisions are required, then the Work Plan shall be attached hereto as Exhibit "B."

H. <u>Release and Covenant Not to Sue</u>

Upon the Department's determination that i) it is satisfied with the implementation of the Order; ii) no remedial activities other than those conducted at the Site, if any, are necessary for the Contemplated Use to proceed with protection of human health and the environment; and iii) Volunteer has complied, if required, with Paragraph X, the Department shall provide Volunteer with a Release and Covenant Not to Sue which is substantially similar to the one attached hereto as Exhibit "C," subject to the terms and conditions stated therein.

III. <u>Progress Reports</u>

Volunteer shall submit written monthly progress reports to the parties identified in Subparagraph XI.A.1. by the 10th day of each month commencing with the month subsequent to the approval of the first Work Plan and ending with the Termination Date. Such reports shall, at a minimum, include: all actions taken pursuant to this Order during the previous month and those anticipated for the next month; all results of sampling and tests and all other data received or generated by Volunteer or Volunteer's contractors or agents, whether under this Order or otherwise, in the previous month, including quality assurance/quality control information; and information regarding percentage of completion, unresolved delays encountered or anticipated that may affect the future schedule, and efforts made to mitigate such delays.

IV. Enforcement.

This Order shall be enforceable as an order under the laws of the State of New York. Volunteer shall not suffer any penalty or be subject to any proceeding or action if it cannot comply with any requirement of this Order as a result of a Force Majeure Event provided it notifies the Department in writing within 10 business days of when it obtains knowledge of any

such event. Volunteer shall include in such notice the measures taken and to be taken to prevent or minimize any delays and shall request an appropriate extension or modification of this Order. Volunteer shall have the burden of proving by a preponderance of the evidence that an event qualifies as a defense to compliance pursuant to this Paragraph.

V. <u>Entry upon Site</u>

Volunteer hereby consents, upon reasonable notice under the circumstances presented, to entry upon the Site or areas in the vicinity of the Site which may be under the control of Volunteer, by any duly designated officer or employee of the Department or any State agency having jurisdiction with respect to the matters addressed in a Department-approved Work Plan, and any agent, consultant, contractor or other person so authorized by the Commissioner, all of whom shall abide by the health and safety rules in effect for the Site. Upon request, Volunteer shall permit the Department full access to all non-privileged records relating to matters addressed by this Order and to job meetings. Raw data is not considered privileged and that portion of any privileged document containing raw data must still be provided to the Department.

VI. <u>Payment of State Costs</u>

Within 30 Days after receipt of an itemized invoice from the Department, Volunteer shall pay to the Department a sum of money which shall represent reimbursement for the State's expenses for work performed at or in connection with the Site prior to the effective date of this Order, as well as for negotiating this Order and all costs associated with this Order, but not including any expenses incurred by the State after the Termination Date. Each such payment shall be made by certified check payable to the Department of Environmental Conservation and shall be sent to: Bureau of Program Management, Division of Environmental Remediation, New York State Department of Environmental Conservation, 50 Wolf Road, Albany, NY 12233-7010.

Personal service costs shall be documented by reports of Direct Personal Service, which shall identify the employee name, title, biweekly salary, and time spent (in hours) on the project during the billing period, as identified by an assigned time and activity code. Non-personal service costs shall be summarized by category of expense (*e.g.*, supplies, materials, travel, contractual) and shall be documented by expenditure reports.

VII. <u>Reservation of Rights</u>

A. Except as provided in the Release and Covenant Not to Sue (Exhibit "C") after its issuance, nothing contained in this Order shall be construed as barring, diminishing, adjudicating, or in any way affecting any of the Department's or the Trustee's rights including, but not limited to, the right to recover natural resource damages, the right to take any investigatory or remedial action deemed necessary, and the right to exercise summary abatement powers with respect to any party, including Volunteer.

B. Except as otherwise provided in this Order, Volunteer specifically reserves all defenses under applicable law respecting any Departmental assertion of remedial liability against

Volunteer, and further reserves all rights respecting the enforcement of this Order, including the rights to notice, to be heard, to appeal, and to any other due process. The existence of this Order or Volunteer's compliance with it shall not be construed as an admission of liability, fault or wrongdoing by Volunteer, and shall not give rise to any presumption of law or finding of fact which shall inure to the benefit of any third party.

C. Except as provided in Subparagraph XIV.M, Volunteer reserves such rights as it may have to seek and obtain contribution and/or indemnification from its insurers and from other potentially responsible parties or their insurers for past or future response/cleanup costs or such other costs or damages arising from the contamination at the Site as provided under applicable State and federal law.

VIII. Indemnification

Volunteer shall indemnify and hold the Department, the State of New York, and their representatives and employees harmless for all claims, suits, actions, damages, and costs of every name and description arising out of or resulting from the fulfillment or attempted fulfillment of this Order prior to the Termination Date except for liability arising from willful, wanton or malicious acts or acts constituting gross negligence by the Department, the State of New York, and/or their representatives and employees during the course of any activities conducted pursuant to this Order.

IX. Notice of Sale or Conveyance

A. Within 30 Days after the effective date of this Order, Volunteer shall cause to be filed the Notice of Order, which is attached to this Order as Exhibit "D," with the County Clerk in the county in which the Site is located and provide evidence of such filing to the Department. Volunteer may terminate such Notice on or after the Termination Date.

B. If Volunteer proposes to convey the whole or any part of Volunteer's ownership interest in the Site, Volunteer shall, not fewer than 60 Days before the date of conveyance, notify the Department in writing of the identity of the transferee and of the nature and proposed date of the conveyance and shall notify the transferee in writing, with a copy to the Department, of the applicability of this Order. However, such obligation shall not extend to the granting of any rights under any mortgage, deed, trust, assignment, judgment, lien, pledge, security agreement, lease or any other right accruing to a person to secure the repayment of money or the performance of a duty or obligation by a person not affiliated with Volunteer.

X. <u>Deed Restriction</u>

Within 60 Days of the Department's approval of a Remediation Work Plan which relies upon institutional controls, Volunteer shall, unless otherwise authorized by the Department in writing, cause to be recorded a Department-approved instrument to run with the land with the County Clerk in the county in which the Site is located which is substantially similar to Exhibit

"E" attached to this Order, and shall provide the Department with a copy of such instrument certified by such County Clerk to be a true and faithful copy. The Volunteer may petition the Department to terminate the deed restriction filed pursuant to this Paragraph when the Site is protective of human health and the environment for residential uses without reliance upon the restrictions set forth in such instrument. The Department will not unreasonably withhold its approval of such petition.

XI. <u>Communications</u>

A. All written communications required by this Order shall be transmitted by United States Postal Service, by private courier service, or hand delivered.

1. Communication from shall be sent to:

Thomas Gibbons, P.E.

DER

N.Y.S. Department of Environmental Conservation

50 Wolf Road

Albany, New York 12233

Note: four copies (one unbound) of work plans are required to be sent.

Kevin Carpenter, Central Office VCP Coordinator DER N.Y.S. Department of Environmental Conservation 50 Wolf Road Albany, New York 12233

Richard Gardineer Region 2 Office N.Y.S. Department of Environmental Conservation One Hunter's Point Plaza 47-40, 21st Street Long Island City, N.Y. 11101-5407

Gary Litwin

Bureau of Environmental Exposure Investigation New York State Department of Health Flanigan Square 547 River Street Troy, New York 12180-2216 Note: two copies of work plans are required to be sent, and

Michael J. Lesser, Esq. DEE N.Y.S. Department of Énvironmental Conservation

50 Wolf Road Albany, New York 12233

2. Communication from the Department to Volunteer shall be sent to:

For TRC:

Robert O. Harris, M.P.H. Senior TRC Vice President 1200 Wall Street West 2nd Fl. Lyndhurst, N.J. 07071

Gail S. Port, Esq. Proskauer Rose LLP 1585 Broadway New York, N.Y. 10036-8299, and,

For FSM:

Susan E. Fine, Esq. Executive Vice President FSM East River Associates LLC 299 Park Avenue 42^{nd} Floor New York, N.Y. 10171, and,

Martin L. Edelman, Esq. Paul, Hastings, Janofsky & Walker LLP 75 East 55th Street New York, N.Y. 10022

B. The Department and Volunteer reserve the right to designate additional or different addressees for communication on written notice to the other.

XII. Termination of Order

Either party may elect to terminate this Order, in which event this Order shall terminate effective the 5th Day after the written notification terminating this Order, except that such termination shall not affect the provisions contained in Paragraphs IV, VI and VIII and in Subparagraph XIV.M, nor Volunteer's obligation to ensure that it does not leave the Site in a condition, from the perspective of human health and environmental protection, worse than that which prevailed before any activities were commenced under this Order, which provisions and obligation shall survive the termination of this Order.

XIII. <u>Dispute Resolution</u>

Volunteer may commence dispute resolution within 20 Days of Volunteer's receipt of the Department's notice of disapproval of a submittal or proposed Work Plan, disapproval of a final report, or termination of this Order pursuant to Subparagraph XIV.A.2. Disputes regarding Work Plan development and revision shall be heard by the Bureau Director of the Division of Environmental Remediation's remedial bureau within which the Site is located. All other disputes subject to dispute resolution shall be heard by the Assistant Division Director of the Division of Environmental Remediation. Volunteer shall serve upon the Department a request for dispute resolution and a written statement of the issues in dispute, the relevant facts upon which the dispute is based, factual data, analysis or opinion supporting its position, and all supporting documentation upon which Volunteer relies (hereinafter called the "Statement of Position"). The Department shall serve its Statement of Position no later than 20 Days after receipt of Volunteer's Statement of Position. Volunteer shall have the burden of proving that the Department's position should not prevail. A meeting or telephone conference can be scheduled if it will promote a resolution of the issues. A final decision resolving the dispute will be issued timely. The final decision shall constitute a final agency action and Volunteer shall have the right to seek judicial review of the decision pursuant to Article 78 of the CPLR if Volunteer commences such proceeding no later than 30 Days after receipt of a copy of the decision. The invocation of dispute resolution shall not extend, postpone or modify Volunteer's obligations under this Order with respect to any item not in dispute unless or until the Department agrees or a court determines otherwise. The Department shall keep an administrative record which shall be available consistent with Article 6 of the Public Officers Law.

XIV. <u>Miscellaneous</u>

A. 1. Volunteer hereby certifies that all information known to Volunteer and all information in the possession or control of Volunteer and its agents which relates in any way to the contamination existing at the Site on the effective date of this Order, and to any past or potential future release of hazardous substances, pollutants, or contaminants at or from the Site, and to its application for this Order, has been fully and accurately disclosed to the Department.

2. If the information provided and certifications made by Volunteer are not materially accurate and complete, this Order, except with respect to the provisions of Paragraphs-IV, VI and VIII and Subparagraph XIV.M, at the sole discretion of the Department, and shall be null and void *ab initio* 15 Days after the Department's notification of such inaccuracy or incompleteness and the Department shall reserve all rights that it may have, unless, however, Volunteer submits information within that 15 Day time period indicating that the information provided and the certifications made were materially accurate and complete.

C. Each party shall have the right to take samples and to obtain split samples, duplicate samples, or both, of all substances and materials sampled by the other party.

D. Volunteer shall allow the Department to attend and shall notify the Department at least 5 business days in advance of any field activities to be conducted pursuant to this Order as

well as any prebid meetings, job progress meetings, substantial completion meeting and inspection, and final inspection and meeting.

E. Volunteer shall obtain all permits, easements, rights-of-way, rights-of-entry, approvals, or authorizations necessary to perform Volunteer's obligations under this Order, except that the Department may exempt Volunteer from the requirement to obtain any permit issued by the Department for any activity that is conducted on the Site and that the Department determines satisfies all substantive technical requirements applicable to like activity conducted pursuant to a permit.

F. Volunteer shall not be considered an operator of the Site solely by virtue of having executed and/or implemented this Order.

G. Volunteer shall provide a copy of this Order to each contractor and subcontractor hired to perform work required by this Order and to each person representing Volunteer with respect to the Site and shall condition all contracts entered into in order to carry out the obligations identified in this Order upon performance in conformity with the terms of this Order.

H. The paragraph headings set forth in this Order are included for convenience of reference only and shall be disregarded in the construction and interpretation of any provisions of this Order.

I. 1. The terms of this Order shall constitute the complete and entire Order between the Department and Volunteer concerning the implementation of the work plan(s) attached to this Order. No term, condition, understanding or agreement purporting to modify or vary any term of this Order shall be binding unless made in writing and subscribed by the party to be bound. No informal advice, guidance, suggestion, or comment by the Department regarding any report, proposal, plan, specification, schedule, or any other submittal shall be construed as relieving Volunteer of Volunteer's obligation to obtain such formal approvals as may be required by this Order. In the event of a conflict between the terms of this Order and any Work Plan submitted pursuant to this Order, the terms of this Order shall control over the terms of the Work Plan(s) attached as Exhibit "B." Volunteer consents to and agrees not to contest the authority and jurisdiction of the Department to enter into or enforce this Order.

2. If Volunteer desires that any provision of this Order be changed, Volunteer shall make timely written application to the Commissioner with copies to the partieslisted in Subparagraph XI.A and the Commissioner or his designee shall timely respond. This Subparagraph shall not extend to revisions to any Work Plan.

J. The activities to be undertaken under the terms of this Order are not subject to review under the State Environmental Quality Review Act, ECL Article 8, and its implementing regulations.

K. If there are multiple parties, the term "Volunteer" shall be read in the plural where required to give meaning to this Order. Further, the obligations of the Volunteers under this

Order are joint and several and the "bankruptcy" or inability to continue by any Volunteer shall not affect the obligations of the remaining Volunteer(s) to carry out the obligations under this Order.

L. Except as provided in Subparagraph XIV.M., and to the extent authorized under 42 U.S.C. Section 9613 and any other applicable law, Volunteer shall not be liable for any claim, now or in the future, in the nature of contribution by potentially responsible parties concerning the alleged contamination which is the subject matter of this Order. In any future action brought by Volunteer against a potentially responsible party under the Comprehensive Environmental Response, Compensation and Liability Act of 1980, as amended, the provisions of 42 U.S.C. Section 9613(f)(3) shall apply.

M. Volunteer and its employees, servants, agents, lessees, sublessees, successors, and assigns hereby waive any right to pursue reimbursement of monies expended by Volunteer prior to the Termination Date as against the State or the Spill Fund, and agree to indemnify and hold harmless the Spill Fund from any and all legal or equitable claims, suits, causes of action, or demands whatsoever with respect to the Site that any of same has or may have as a result of Volunteer's entering into or fulfilling the terms of this Order with respect to the Site.

N. Volunteer, Volunteer's lessees, sublessees, successors, and assigns shall be bound by this Order. Any change in ownership of Volunteer including, but not limited to, any transfer of assets or real or personal property, shall in no way alter Volunteer's responsibilities under this Order. Volunteer's successors and assigns shall provide to the Department a certification that they agree to be bound by this Order within 30 Days of becoming a successor or assign.

O. The effective date of this Order shall be the date it is signed by the Commissioner or his designee.

DATED: JUNE 27, 2001

ERIN M. CROTTY, COMMISSIONER NEW YORK STATE DEPARTMENT OF ENVIRONMENTAL CONSERVATION AND TRUSTEE OF THE STATE'S NATURAL RESOURCES

CONSENT BY RESPONDENT TRC

Volunteer hereby consents to the issuing and entering of this Order, waives Volunteer's right to a hearing herein as provided by law, and agrees to be bound by this Order.

TRC Companies, Inc. almon

Title: Senior Vice President

Date: May 25, 2001

ornia STATE OF N) s.s.: COUNTY OF Change

On the <u>K</u> day of <u>May</u>, in the year 2001, before me, the undersigned, personally appeared <u>Michael Salmer</u>, personally known to me or proved to me on the basis of satisfactory evidence to be the individual(s) whose name is (are) subscribed to the within instrument and acknowledged to me that he/she/they executed the same in his/her/their capacity(ies), and that by his/her/their signature(s) on the instrument, the individual(s), or the person upon behalf of which the individual(s) acted, executed the instrument.

Signature and Office of individual taking acknowledgment

THICH VAN PHUNG Commission # 114'' Notary Public - C Orange Cc. viv Comm. Expires Juli Li

CONSENT BY RESPONDENT FSM

Volunteer hereby consents to the issuing and entering of this Order, waives Volunteer's right to a hearing herein as provided by law, and agrees to be bound by this Order.

FSM EAST RIVER ASSOCIATES LLC Executive Vice President Title: (Date:

STATE OF NEW YORK)) s.s.: COUNTY OF NEW YORK)

On the <u>246</u> day of <u>May</u>, in the year 2001, before me, the undersigned, personally appeared <u>Susay</u> <u>Finc</u>, personally known to me or proved to me on the basis of satisfactory evidence to be the individual(s) whose name is (are) subscribed to the within instrument and acknowledged to me that he/she/they executed the same in his/her/their capacity(ies), and that by his/her/their signature(s) on the instrument, the individual(s), or the person upon behalf of which the individual(s) acted, executed the instrument.

Signature and Office of individual taking acknowledgment

CHERYL BLOOM Notary Public, State of New York No. 31-4755382 Qualified in New York County Commission Expires 4/30/2022

EXHIBIT "A"

.

£.)

Map of Site




EXHIBIT "B"

Department-Approved Work Plan(s)

EXHIBIT "C" Release and Covenant Not to Sue

Unless otherwise specified in this letter, all terms used in this letter shall have the meaning assigned to them under the terms of the Voluntary Order entered into between the New York State Department of Environmental Conservation (the "Department") and ______ ("Volunteer"), Index No. ______ (the "Order").

The Department is pleased to report that the Department is satisfied that the Order's Work Plan(s) relative to the Site, located at_____

has been successfully implemented.

The Department and the Trustee of New York State's natural resources ("Trustee"), therefore, hereby release, covenant not to sue, and shall forbear from bringing any action, proceeding, or suit against Volunteer and Volunteer's lessees and sublessees, successors and assigns, and their respective secured creditors, for the further investigation and remediation of the Site, and for natural resource damages based upon the release or threatened release of Covered Contamination, provided that (a) timely payments of the amounts specified in Paragraph VI of the Order continue to be or have been made to the Department, (b) appropriate deed restrictions remain recorded in accordance with Paragraph X of the Order, and (c) Volunteer and/or its' lessees, sublessees, successors, or assigns promptly commence and diligently pursue to completion the Work Plan providing for OM&M, if any. Nonetheless, the Department and the Trustee hereby reserve all of their respective rights concerning, and such release, covenant not to sue, and forbearance shall not extend to any further investigation or remedial action the Department deems necessary:

- due to off-Site migration of petroleum;
- due to environmental conditions or information related to the Site which were unknown at the time this Release and Covenant not to Sue was issued and which indicate that the Contemplated Use cannot be implemented with sufficient protection of human health and the environment;
- due to Volunteer's failure to implement the Order to the Department's satisfaction; or
 - due to fraud committed by Volunteer in entering into or implementing this Order.

Additionally, the Department and the Trustee hereby reserve all of their respective rights concerning, and any such release, covenant not to sue, and forbearance shall not extend to Volunteer nor to any of Volunteer's lessees, sublessees, successors, or assigns who cause or allow a release or threat of release at the Site of any hazardous substance (as that term is defined at 42 USC 9601[14]) or petroleum (as that term is defined in Navigation Law § 172[15]), other than Covered Contamination; or cause or allow the use of the Site to change from the Contemplated Use to one requiring a lower level of residual contamination before that use can be implemented with sufficient protection of human health and the environment; nor to any of

Volunteer's lessees, sublessees, successors, or assigns who is otherwise a party responsible under law for the remediation of the Existing Contamination independent of any obligation that party may have respecting same resulting solely from the Order's execution.

Notwithstanding the above, however, with respect to any claim or cause of action asserted by the Department or the Trustee the one seeking the benefit of this release, covenant not to sue, and forbearance shall bear the burden of proving that the claim or cause of action, or any part thereof, is attributable solely to Covered Contamination.

Notwithstanding any other provision in this release, covenant not to sue, and forbearance,

- if with respect to the Site there exists or may exist a claim of any kind or nature on the part of the New York State Environmental Protection and Spill Compensation Fund against any party, nothing in this letter shall be construed or deemed to preclude the State of New York from recovering such claim.
- except as provided in this letter and in Order, nothing contained in the Order or in this letter shall be construed as barring, diminishing, adjudicating, or in any way affecting any of the Department's or the Trustee's rights (including, but not limited to, the right to recover natural resources damages) with respect to any party, including Volunteer.
- nothing contained in this letter shall prejudice any rights of the Department or the Trustee to take any investigatory or remedial action it deems necessary if Volunteer fails to comply with the Order or if contamination other than Existing Contamination is encountered at the Site.
- nothing contained in this letter shall be construed to prohibit the Commissioner or his duly authorized representative from exercising any summary abatement powers.
- nothing contained in this letter shall be construed to affect the Department's right to terminate the Order under the terms of the Order at any time during its implementation if Volunteer fails to comply substantially with the Order's terms and conditions.

In conclusion, the Department is pleased to be part of this effort to return the Site to productive use of benefit to the entire community.

NEW YORK STATE DEPARTMENT OF ENVIRONMENTAL CONSERVATION AND TRUSTEE OF THE NEW YORK STATE'S NATURAL RESOURCES

By:

Appendix "A"

(to Exhibit "C")

Map of the Site

Exhibit "D"

NOTICE OF ORDER

This Notice is made as of the	e day of	, 2001 by	regarding
a parcel of real property located at	· · · · · · · · · · · · · · · · · · ·	bearing [Гах Мар
Number	(the "Property"); and		_

WHEREAS, ______("Volunteer"), entered into an Order with the Department, Index #______(the "Order"), concerning the remediation of contamination present on the Property, which Order was signed by the Commissioner of Environmental Conservation on ______; and

WHEREAS, in return for the remediation of the Property pursuant to the Order to the satisfaction of the Department, the Department will provide Volunteer and its lessees and sublessees, successors and assigns, including their respective secured creditors, with a release, covenant not to sue, and forbearance from bringing any action, proceeding, or suit related to the Site's further investigation or remediation, subject to certain reservations set forth in the Order; and

WHEREAS, pursuant to the Order, Volunteer agreed to give notice of the Order to all parties who may acquire any interest in the Property by filing this Notice with the County Clerk,

NOW, THEREFORE, Volunteer, for itself and for its successors and assigns, declares that:

1. This Notice of the Order is hereby given to all parties who may acquire any interest in the Property; and

2. This Notice shall terminate upon the filing by Volunteer, or its successors and assigns, of a termination of notice of Order after having first received approval to do so from the New York State Department of Environmental Conservation or having terminated the Order pursuant to its Paragraph XII.

IN WITNESS WHEREOF, Volunteer has executed this Notice of Order by its duly authorized representative.

By:

Dated:

STATE OF NEW YORK

COUNTY OF

On the _____ day of _____, in the year 2001, before me, the undersigned, personally appeared ______, personally known to me or proved to me on the basis of satisfactory evidence to be the individual(s) whose name is (are) subscribed to the within instrument and acknowledged to me that he/she/they executed the same in his/her/their capacity(ies), and that by his/her/their signature(s) on the instrument, the individual(s), or the person upon behalf of which the individual(s) acted, executed the instrument.

) ss:

)

Signature and Office of individual taking acknowledgment

Appendix "A" (to Exhibit "D")

ĺ

Map of the Property

Exhibit "E"

DEED RESTRICTION

shall prohibit the Site from ever being used for purposes other than for the Contemplated Use without the express written waiver of such prohibition by the Department, or if at such time the Department shall no longer exist, any New York State department, bureau, or other entity replacing the Department;

shall prohibit the use of the groundwater underlying the Site without treatment rendering it safe for drinking water or industrial purposes, as appropriate, unless the user first obtains permission to do so from the Department, or if at such time the Department shall no longer exist, any New York State department, bureau, or other entity replacing the Department;

shall require Volunteer and Volunteer's successors and assigns to continue in full force and effect any institutional and engineering controls the Department requires Volunteer to put into place and maintain; and

shall provide that Volunteer, on behalf of itself and its successors and assigns, hereby consents to the enforcement by the Department, or if at such time the Department shall no longer exist; any New York State department, bureau, or other entity replacing the Department, of the prohibitions and restrictions that this Paragraph X requires to be recorded, and hereby covenants not to contest such enforcement.

Glossary of Terms

The following terms shall have the following meanings:

"ALF": Administrative Law Judge

"Covered Contamination": the concentrations of Existing Contamination remaining on the Site on the date that the Department issues the Release set forth in Exhibit "C."

"ECL": the Environmental Conservation Law.

"Force Majeure Event": an event which is brought on as a result of fire, lightning, earthquake, flood, adverse weather conditions, strike, shortages of labor and materials, war, riot, obstruction or interference by adjoining landowners, or any other fact or circumstance beyond Volunteer's reasonable control.

"Day": a calendar day unless otherwise specified.

"Department": the New York State Department of Environmental Conservation.

"IRM": an interim remedial measure which is a discrete set of activities which can be undertaken without extensive investigation and evaluation to prevent, mitigate, or remedy environmental damage or the consequences of environmental damage attributable to a Site.

"NL": the Navigation Law

"OM&M WORK Plan": the Department-approved work plan detailing post-remedial operation, maintenance, and monitoring at the Site that Volunteer shall implement.

"Professional engineer": an individual registered as a professional engineer in accordance with Article 145 of the New York State Education Law. If such individual is a member of a firm, that firm must be authorized to offer professional engineering services in the State of New York in accordance with Article 145 of the New York State Education Law.

"Spill Fund": the New York State Environmental Protection and Spill Compensation Fund

"State Costs": all the State's expenses including, but not limited to, direct labor, fringe benefits, indirect costs, travel, analytical costs, and contractor costs incurred by the State of New York for negotiating, implementing, and administering this Order. Approved agency fringe benefit and indirect cost rates will be applied.

"Termination Date": the date upon which (i) the Release (Exhibit "C") is issued or the Department approves the final report relative to the OM&M at the Site, whichever is later; or (ii) the Order terminates pursuant to Paragraph XII. or Subparagraph XIV.A.2.

"Trustee": the Trustee of New York State's natural resources.

"Work Plan": a Department-approved work plan, as may be modified, pertaining to the Site that Volunteer shall implement and that is attached to this Order.

Attachment H

Site's Environmental History

ATTACHMENT H

SITE'S ENVIRONMENTAL HISTORY

1. ENVIRONMENTAL DATA:

Please refer to the following principal environmental reports and plans previously submitted to NYSDEC in accordance with the Voluntary Cleanup Program application and under the VCO:

a. 685 First Avenue - Parking Lot - VCP Site Number V-00-429-2

- 1. Phase I Environmental Site Assessment, 40th Street and First Avenue Property, Foster Wheeler Environmental Corporation, September 1998.
- 2. Underground Storage Tank Closure Report, East 40th Street, Manhattan, New York, December 1998.
- 3. Investigation Report, 39th Street Parking Lot, New York, New York, Roy F. Weston, Inc., June 1999.

4. UST Closure & Soil Remediation Summary, East 39th Street Parking Lot, Con Edison, January 18, 2000.

- 5. Site Investigation Report, First Avenue & 39th Street, Manhattan, New York, Jacques Whitford, June, 2000.
- 6. Well Gauging Monitoring Report, Table 1: First Avenue & 39th Street, Jacques Whitford Company, December 2000.
- 7. Supplemental Soil Investigation Work Plan, First Avenue Properties, New York, New York, TRC, February 2001.
- 8. Interim Remedial Measures (IRM) Work Plan, Parking Lot Property, 685 First Avenue, New York, New York, TRC, July 2001.
- 9. IRM Work Plan Supplement 1, Parking Lot Property, 685 First Avenue, New York, New York, TRC, October 18, 2001.
- 10. Interim Remedial Measures (IRM) Work Plan Supplement 2, Parking Lot Property, 685 First Avenue, New York, New York, October 21, 2001.
- 11. Final Report for Interim Remedial Measures (IRM) Work Plans and Parking Lot Remediation Work Plan, Parking Lot Property, 685 First Avenue, New York, New York, TRC, July 2002. (Approved November 14, 2002 (approval letter attached)).
- b. 700 First Avenue Waterside Generating Station VCP Site Number V-00-432-2
 - 1. Phase I Environmental Site Assessment, Waterside Generating Station, 700 First Avenue Property, Foster Wheeler, January 2000.
 - 2. Phase II Environmental Site Assessment, Waterside No. 1 & No. 2 Generating Stations and 708 First Avenue Properties, Foster Wheeler, March 2000.

Attachment H (cont'd)

- 3. Supplemental Soil Investigation Work Plan, First Avenue Properties, New York, New York, TRC, February 2001.
- Draft Supplemental Soil Investigation Final Report and Remediation Work Plan, Waterside Generating Station, 700 First Avenue, New York, New York, TRC, February 2003.
- 5. First Avenue Vaults Supplemental Investigation Addendum Final Report and IRM Work Plan, Waterside Generating Station, 700 First Avenue, New York, New York, TRC, November 2003. (Approved June 5, 2002 (approval letter attached)).

c. 708 First Avenue Office Building, VCP Site Number V-00-431-2

- 1. Phase I Environmental Site Assessment, 708 First Avenue Property, Foster Wheeler, December 1998.
- 2. Phase II Environmental Site Assessment, Waterside No. 1 & No. 2 Generating Stations and 708 First Avenue Properties, Foster Wheeler, March 2000.
- 3. Supplemental Soil Investigation Work Plan, First Avenue Properties, New York, New York, TRC, February 2001.
- 4. Supplemental Soil Investigation Final Report and Remediation Work Plan, 708 Office Building Property, 708 First Avenue, New York, New York, TRC, June 2002.

OWNERS:

2.

Present owner of the Site: Consolidated Edison Company of New York, Inc. formerly known as Edison Electric Illuminating Co. of New York, The New York Edison Company, Equitable Gas Light Company of New York and the New York Steam Corporation (by Certificate of Merger). As to a small portion of 700 First Avenue (Waterside): The City of New York pursuant to a 1,000-year lease with The Consolidated Edison Company of New York, Inc.

PREVIOUS OWNERS:

685 First Avenue (Parking Lot): United Parcel Service General and Longpat Corp. (each as to certain portions of the site)

Relationship to Co-Applicants: None

708 First Avenue (708 Office Building): Walter C. Cutting, sole qualified executor under The Last Will and Testament of Gertrude Cutting dated July 17, 1883 Relationship to Co-Applicants: None

700 First Avenue (Waterside): James Parker Dodd, The City of New York and New Amsterdam Gas Company (each as to certain portions of the site)

Relationship to Co-Applicants: None

Attachment H (cont'd)

3. OPERATORS:

Consolidated Edison Company of New York, Inc. 4 Irving Place New York, New York 10003

Relationship to Co-Applicant:

TRC Companies, Inc. is the remediation contractor to under the VCO pursuant to the Exit Strategy® Contract between TRC Companies, Inc. and previous operator Consolidated Edison Company of New York, Inc.

East River Realty Company, LLC is the contract vendee and future developer of the Site.

Attachment I

 \odot

Contact List Information

ATTACHMENT I

CONTACT LIST INFORMATION

1. THE CHIEF EXECUTIVE OFFICER AND ZONING BOARD CHAIRPERSON OF EACH COUNTY, CITY, TOWN AND VILLAGE IN WHICH THE SITE IS LOCATED.

- A. <u>Chief Executive Officer</u> Mayor Michael R. Bloomberg City Hall New York, New York 10007
- B. <u>City of New York, Director of Zoning Department</u> Michael Weil Department of City Planning 22 Reade Street New York, New York 10007
- C. <u>Manhattan Borough Office</u> Vishaan Chakrabarti 22 Reade Street, 6th Floor West New York, New York 10007-1216 Tel: (212) 720-3480
- 2. RESIDENTS, OWNERS, AND OCCUPANTS OF THE SITE AND PROPERTIES ADJACENT TO THE SITE.

616 First Avenue: North is Manhattan Place apartment building (630 First Avenue); east is FDR Drive; south is Rivergate apartments (606 First Avenue); west is St. Vartan's Park.

3. LOCAL NEWS MEDIA FROM WHICH THE COMMUNITY TYPICALLY OBTAINS INFORMATION.

Newspapers: Daily News, New York Post, Our Town (c/o Manhattan Media) Television: NY1

4. THE PUBLIC WATER SUPPLIER WHICH SERVICES THE AREA IN WHICH THE SITE IS LOCATED.

New York City Department of Environmental Protection 59-17 Junction Boulevard Corona, New York 11368

5.

C

ANY PERSON WHO HAS REQUESTED TO BE PLACED ON THE SITE CONTACT LIST.

DEPARTMENT OF PUBLIC SERVICE KEVIN LANG, ESQ.

Three Empire State Plaza Albany, NY 12223-1350 Phone: 518-473-1140 Fax: 518-486-5710 Email: <u>Kevin Lang@dps.state.nv.us</u>

CONSOLIDATED EDISON COMPANY OF NEW YORK, INC.

4 Irving Place, Room 1815-S New York, NY 10003 CHANOCH LUBLING, ESQ. Phone: 212-460-3302 212-677-5850 Fax: Email: LublingC@coned.com CANDIDA L. CANIZIO, ESQ. Phone: 212-460-3188 Fax: 212-260-8627 Email: CanizioC@coned.com MARY KRAYESKE, ESQ. Phone: 212-460-1340 Fax: 212-677-5850 Email: KrayeskeM@coned.com

ALAN M. BERMAN, ESQ.

LEBOEUF, LAMB, GREENE & MACRAE, L.L.P. 125 West 55th Street New York, NY 10019-5389 Phone: 212-424-8215 Fax: 212-424-8500 Email: <u>aberman@llgm.com</u>

EAST RIVER REALTY COMPANY, LLC

9 West 57th Street, Suite 1610 New York, NY 10019 JAMES A. SCHMIDT Phone: 212-308-0163 Fax: 212-308-3877 Email: jschmidt@eastriverrealty.com MARILYN B. SELIG Phone: 212-308-5198 Fax: 212-308-3877 Email: mselig@eastriverrealty.com

DANIEL RIESEL, ESQ. MICHAEL S. BOGIN, ESQ. SIVE, PAGET & RIESEL, P.C.

460 Park Avenue, 10th Floor New York, NY 10022-1906 Phone: 212-421-2150 Fax: 212-421-1891 Email: <u>driesel@sprlaw.com</u> <u>mbogin@sprlaw.com</u>

TRC COMPANIES, INC.

1200 Wall Street West, 2nd Floor Lyndhurst, New Jersey, 07071 EDWARD J. MALLEY MICHAEL A. SKIRKA, CHMM Phone: 201-933-5541 Fax: 201-933-5601 Email: <u>emalley@trcsolutions.com</u> mskirka@trcsolutions.com GAIL S. PORT ESQ. Proskauer Rose, LLP

1585 Broadway New York, NY 10036-8299 Phone: 212-969-3243 Fax: 212-969-2900 Email: <u>gport@proskauer.com</u>

GIL QUINONES NEW YORK CITY ECONOMIC DEVELOPMENT CORPORATION

110 William Street, 4th Floor New York, NY 10038 Phone: 212-312-3762 Fax: 212-312-3915 Email: <u>gquinones@nycedc.com</u>

EDAN G. UNTERMAN EAST MIDTOWN COALITION FOR SENSIBLE DEVELOPMENT

527 Third Avenue - #139 New York, NY 10016 Phone: 212-699-4599 Fax:

Email: <u>Eunterman@aol.com</u>

HON. C. VIRGINIA FIELDS MANHATTAN BOROUGH PRESIDENT

Attn: Len Chong Director Land Use Housing and Development One Centre Street, 19th Fl. S. New York, NY 10008 Phone: 212-669-8130 Fax: 212-669-7862 Email: <u>lghong@manhattanbp.org</u>

HON. EVA S. MOSKOWITZ COUNCIL MEMBER, 4TH DISTRICT

Attn: Josh Karetny 370 Lexington Avenue Suite 2001A New York, NY 10017 Phone: 212-818-0580 Fax: 212-860-0704 Email: moskowitz@council.ny.cny.us j.karetny@inetmail.att.net

HON. MARTIN CONNOR SENATOR, 25TH DISTRICT

270 Broadway, Suite 2011 New York, NY 10007 Phone: 212-298-5565 Fax: 212-298-5574 Email: <u>connor@senate.state.ny.us</u>

HON. THOMAS K. DUANE SENATOR, 27TH DISTRICT

Attn: Brian Sogol 494 Eighth Avenue, #503 New York, NY 10001 Phone: 212-414-0200 Fax: 212-414-2156 Email: <u>duane@senate.state.ny.us</u>

HON. RICHARD N. GOTTFRIED ASSEMBLYMAN, 64TH DISTRICT

Attn: Michael Rabinowitz 242 West 27th Street New York, NY 10001 Phone: 212-807-7900 Fax: 212-243-2035 Email: <u>msrabiniowitz@pobox.com</u>

HON. JONATHAN BING ASSEMBLYMAN, 73RD DISTRICT

360 East 57th Street Mezzanine Level New York, NY 10022 Phone: 212-605-0937 Fax: Email: <u>bingi@assembly.state.ny.us</u>

HON. STEVEN SANDERS ASSEMBLYMAN, 63RD DISTRICT

Attn: Burt Nusbacher 201 East 16th Street, 4th Floor New York, NY 10003 Phone: 212-979-9696 Fax: 212-979-0594 Email: <u>sanders@assembly.state.ny.us</u>

OUR TOWN

63 West 38th Street, Suite 206 New York, NY 10018 Website: <u>www.manhattanmedia.com</u>

HON. CAROLYN B. MALONEY CONGRESSWOMAN, 14TH DISTRICT

Attn: Philip Craft 1651 Third Avenue, Suite 311 New York, NY 10128 Phone: 212-860-0606 Fax: 212-860-0704 Email: Philip.craft@mail.house.gov

DEPARTMENT OF CITY PLANNING

22 Reade Street, 4E New York, NY 10007-1216 **ROBERT DOBRUSKIN, DIRECTOR ENVIRONMENTAL ASSESSMENT & REVIEW** Phone: 212-720-3423 Fax: 212-720-3495 Email: <u>rdobrus@planning.nyc.gov</u> **BARRY DINERSTEIN** Phone: 212-720-3324 Fax: 212-720-3324 Fax: 212-720-3495 Email: <u>bdiners@planning.nyc.gov</u>

MANHATTAN CONMMUNITY BOARD #6 JOHN P. WEST, III

5 West 37th Street New York, NY 10018 Phone: 212-869-5300, Ext. 566 Fax: 212-997-2572 Email: <u>jwest@communityp.com</u>

CHARLES BUCHWALD

300 East 40th Street New York, NY 10016 Phone: 212-634-8338 Fax: 212-687-7030 Email: <u>cbuch@aya.vale.edu</u>

LOU SEPERSKY, PRESIDENT COMMUNITY BOARD #6

866 UN Plaza, Suite 308 New York, NY 10017 Phone: 212-319-3750 Fax: 212-319-3772 Email: cb6chair@aol.com

GEORGE R. BROWN V, PRESIDENT TUDOR CITY A'SSOCIATION, INC.

5 Tudor City Place, #5-E New York, NY 10017-6881 Phone: 212-471-2990 Fax: Email:

SUSAN STEINBERG, PRESIDENT EAST RIVER ENVIRONMENTAL COALITION

P.O. Box 1619, Peter Stuyvesant Station New York, NY 10009 Phone: 212-606-4040 Fax: 212-420-4792 Email: <u>steinberg@go2wasa.com</u>

GARY LITWIN

STATE OF NEW YORK DEPARTMENT OF HEALTH

Flanigan Square, 547 River Street Troy, NY 12180-2216 Phone: 718-482-4973 Fax: 718-482-4043 Email:

MARY CLARE BERGIN, PRESIDENT SUTTON AREA COMMUNITY, INC.

60 Sutton Place South New York, NY 10022 Phone: Fax: Email:

FRED ARCARO, PRESIDENT MANHATTAN EAST COMMUNITY ASSOCIATION

415 East 37th Street, Suite 10G New York, NY 10016-3211 Phone: 212-855-2390 Fax: 212-855-2345 Email: <u>FredtheT@aol.com</u>

Ĉ

DIVISION OF ENVIRONMENTAL REMEDIATION NEW YORK STATE DEPARTMENT OF ENVIRONMENTAL CONSERVATION

625 Broadway Albany, NY 12233-7016 **MICHAEL LESSER** Phone: 518-402-2794

HON. LIZ KRUEGER SENATOR, 26TH DISTRICT 211 East 43rd Street, Suite 1300

211 East 43rd Street, Suite 1300 New York, NY 10017 Phone: Fax: Email:

KAY S. XANTHAKOS

630 First Avenue, 21D New York, NY 10016 Phone: 212-689-1345 Fax: Email: <u>xanthakos@aol.com</u>

ROBERT COZZY

Division of Environmental Remediation New York State Department of Environmental Conservation 625 Broadway Albany, NY 12233-7016 Phone: 518-457-7924 Fax: 518-457-4198 Email: <u>rjcozzy@gw.dec.state.ny.us</u>

JANE O'CONNELL

New York State Department of Environmental Conservation 1 Hunter's Point Plaza, 47-40 21st Street Long Island City, NY 11101-5407 Phone: 718-482-4973 Fax: 718-482-4043 Email: jhoconne@gw.dec.state.ny.us

KRISTA ANDERS

State of New York Department of Health Flanigan Square, Room 300 547 River Street Troy, NY 12180-2216 Phone: 518-402-7880 Fax: 518-402-7859 Email: <u>kma06@health.state.ny.us</u>

MARK LOWERY

Chief Bureau of Public Out Reach Div. of Environmental Remediation New York State Department of Environmental Conservation 625 Broadway Albany, NY 12233-7016 Phone: 518-402-8027 Fax: 518-402-9036 Email:

THOMAS KUNKEL, Regional Director

NY State Dept. of Environmental Conservation 1 Hunter's Point Plaza, 47-40 21st Street Long Island City, NY 11101-5407 Phone: 718-482-4900 Fax: 718-482-4954 Email:

6. THE ADMINISTRATOR OF ANY SCHOOL OR DAY CARE FACILITY LOCATED ON OR NEAR THE SITE.

The following day care center is located near the site:

Pre-School Development 400 East 34th Street New York, New York 10016

The following schools are located near the site:

- P.S. 116 Mary L. Murray School 210 East 33rd Street New York, New York 10016 Principal: Jane Hsu Tel: (212) 685-4366
- Norman Thomas High School 111 East 33rd Street New York, New York 10016 Principal: Steven M. Satin Tel: (212) 576-0500
- United Nations International School 24-50 FDR Drive New York, New York 10010 Director: Dr. Kenneth Wyre Tel: (212) 684-7400
- The Family School
 323 East 4th Street
 New York, New York 10017
 Director: Lesley Nan Haberman
 Tel: (212) 688-5950
- The Beekman School and Tutoring Center 220 East 50th Street New York, New York 10022 Headmaster: George Higgins Tel: (212) 755-6666

7. THE LOCATION OF A DOCUMENT REPOSITORY FOR THE PROJECT (E.G., LOCAL LIBRARY)

Dan Walsh New York State Department of Environmental Conservation Region 2 1 Hunter's Point Plaza 47-40 21st Street Long Island City, New York 11101

New York Public Library Kips Bay Branch 446 Third Avenue New York, New York 10016

Attachment J

Contaminant Information

ATTACHMENT J

CONTAMINANT INFORMATION

Please refer to the documents listed in Attachments G and H. These documents present the environmental contaminant information for each property comprising the Greater Waterside Site.

Attachment K

Land Use Factors Question 13

0

(

ATTACHMENT K

LAND USE FACTORS QUESTION 13

QUESTION: Describe the proximity to real property currently used for residential use, and to urban, commercial, industrial, agricultural and recreational areas.

ANSWER: The properties comprising the Greater Waterside Site are located at the edge of the densely-built urban area of Midtown Manhattan. The area around the Site contains residential, commercial, industrial and recreational areas.

Several residential neighborhoods are located in the area of the subject properties. Each of these neighborhoods contains a mixture of residential towers, smaller residential buildings, ground-floor retail uses, and smaller office buildings. Residential areas are to the north and south of the 685 First Avenue parcel. The Waterside parcel, on the other hand, has residential areas to the west and south. Finally, the 708 First Avenue parcel has residential areas immediately to the west.

In the immediate vicinity of the subject properties, there are a variety of commercial areas that tend to be neighborhood oriented – shops, restaurants and delis, and local commercial establishments and services.

One of the subject properties is the present location of the Consolidated Edison Company's Waterside electric generating facility, an industrial use. Other industrial or related infrastructure uses include a New York City Department of Environmental Protection ("NYCDEP") water maintenance facility directly south of the Waterside electric generating facility and two Consolidated Edison substations, one just south of the NYCDEP facility and one adjacent to the 685 First Avenue parcel.

There are several recreation spaces in the area of the subject properties: Robert Moses playground, located just north of the 708 First Avenue site between East 41st and 42nd Streets; a stretch of the East River Esplanade, from south of East 38th Street to East 40th Street (with a few interruptions); and St. Vartan's Park between East 35th Street and East 36th Streets, and First and Second Avenues. There are also several public plazas associated with residential buildings in the area.

Attachment L

Land Use Factors Question 14

7 × 5.2

ATTACHMENT L

LAND USE FACTORS QUESTION 14

QUESTION: Describe the potential vulnerability of groundwater to contamination that might migrate from the site, including proximity to wellhead protection and groundwater recharge areas.

ANSWER: The site investigations and NYSDEC comments to date have not indicated any issues at any of the properties comprising the Site with respect to contaminant migration that might adversely impact potential ground water receptors. There are no significant wellhead protection zones, ground water recharge areas or other sensitive receptors located within the geographic domain covered under the completed site investigations or the associated Remediation Work Plans.

In addition, the aforementioned NYSDEC-approved Remediation Work Plans address the required complete remediation of ground water contamination sources and monitoring of any related ground water contamination until NYSDEC grants approval for no further action.

Attachment M

 \bigcirc

25

Land Use Factors Question 15

ATTACHMENT M

LAND USE FACTORS QUESTION 15

QUESTION: Describe the geography and geology of the Site.

ANSWER: This information is contained in the NYSDEC-approved Remediation Work Plans for each property comprising the Site previously submitted under the Voluntary Cleanup Program. The site geography, regional geology/hydrogeology, and site-specific geology/hydrogeology are thoroughly described for each such property in Section 3.0 of the respective approved Remediation Work Plan for such property.