LOT 60 N/F REPUTED OWNER WILLIAM F. BROWN DR. 228 PG. 827 INV=.32 8.38(1 <u>S 12°37'50" E</u> 7777777777 HIGH STOCKADE BLOCK 2341 LOT 55 N/F REPUTED OWNER HOUSING PRESERVATION BLDG OVE 3 STORY BRICK BUILDING BLØCK 2341 LOT 54 N/F REPUTED OWNER PEDRO A. VASQUE GONZALES 1 STORY MASONRY BLDG. "BP FOOD MART" DR. 444 PG. 462 BUILDING HEIGHT = 15.9'± - GRT=38. 198 INV=33.948(A) INV=34.098(B) BLDG OVER *P.O.B.* -OLD LOT 49 & THIS SURVEY **4' HIGH_IRON_FENCE** 3' CHAIN LINK FENC GE OF <u>CONC. WALK</u> 119.90 Re VALVE MH ELEC. RIM=35.958 UNCONFIRMED LOC. U.G. GAS LINE PER UTILITY MARKOUT (SEE NOTE

..........

1 STORY MASONRY BUILDING BLOCK 2341

LEGEND

X 123.45	EXISTING SPOT ELEVATION		
X TC 123.45	EXIST. TOP OF CURB ELEVATION		
X G 122.95	EXIST. GUTTER ELEVATION		
X TW 123.45	EXIST. TOP OF WALL ELEVATION		
X BW 122.95			
X TI 123.45			
X BI 122.95	EXIST. BOTTOM OF ISLAND ELEVATION		
[LG 0.00]			
V	HYDRANT		
\mathbb{X}	WATER VALVE		
GV	GAS VALVE		
MALVE 🖂			
	OVERHEAD WIRES		
	UNCONFIRMED LOC. UNDERGROUND GAS LINE		
	UNCONFIRMED LOC. UNDERGROUND ELEC. LINE		
	UNCONFIRMED LOC. UNDERGROUND SAN. LINE		
-	UNCONFIRMED LOC. UNDERGROUND TEL. LINE		
	UNCONFIRMED LOC. UNDERGROUND WATER LINE		
	UTILITY POLE		
0	UTILITY POLE/LIGHT POLE		
	LIGHT POLE		
	GUY WIRE		
¥	TRAFFIC SIGNAL POLE		
	TRAFFIC SIGNAL		
۵	MONITORING WELL		
G	GAS METER		
E	ELECTRIC METER		
-	SIGN		
	MAIL BOX		
•	BOLLARD		
-	U-BOLLARD		
<u> </u>	METAL GUIDE RAIL		
L.S.A.	LANDSCAPED AREA		
	AREA LIGHT		
Ī	PAY PHONE		
A	AIR STATION		
∇	VACUUM		
▫៙ᢉ			
	CLEAN OUT		
	PAINTED ARROWS		
₩ KE \ (D)			
\wedge			
<u>/10\</u>	DENOTES PARKING SPACE COUNT		
	SOLID WHITE LINE		
	SOLID YELLOW LINE		
	DASHED WHITE LINE		
DAYL	DASHED YELLOW LINE		

NOTES:

1. PROPERTY KNOWN AS LOT 42, BLOCK 2341 AS ON THE TAX MAP OF THE BOROUGH OF BRONX, BRONX COUNTY, CITY & STATE OF NEW YORK. 2. TOTAL AREA = 31,045 S.F. OR 0.713 AC.

3. LOCATION OF ALL UNDERGROUND UTILITIES ARE APPROXIMATE. ALL LOCATIONS AND SIZES ARE BASED ON UTILITY MARK-OUTS, ABOVE GROUND STRUCTURES THAT WERE VISIBLE & ACCESSIBLE IN THE FIELD, AND THE MAPS AS LISTED IN THE REFERENCES AVAILABLE AT THE TIME OF THE SURVEY. BEFORE ANY EXCAVATION IS TO BEGIN, ALL UNDERGROUND UTILITIES SHOULD BE VERIFIED AS TO THEIR LOCATION, SIZE, AND TYPE BY THE PROPER UTILITY COMPANIES

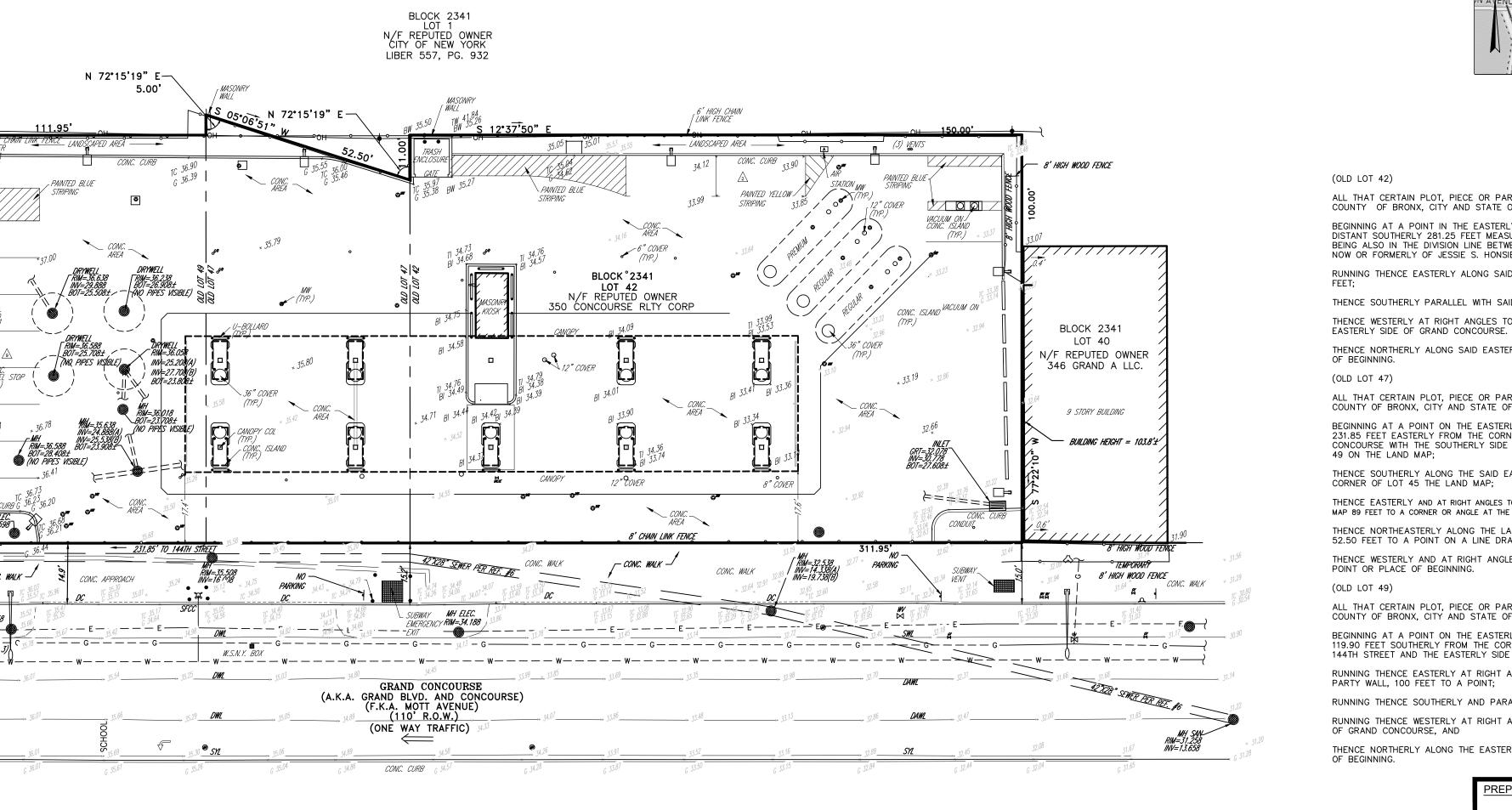
4. THIS PLAN IS BASED ON INFORMATION PROVIDED BY A SURVEY PREPARED IN THE FIELD BY CONTROL POINT ASSOCIATES, INC. AND OTHER REFERENCE MATERIAL AS LISTED HEREON.

5. THIS SURVEY IS PREPARED WITH REFERENCE TO A TITLE REPORT PREPARED BY KENSINGTON VANGUARD NATIONAL LAND SERVICES AS AGENT FOR STEWART TITLE INSURANCE COMPANY, COMMITMENT NO. 575417-S-NY-CP-KV, WITH AN EFFECTIVE DATE OF 02/26/21. WHERE THE FOLLOWING SURVEY RELATED EXCEPTIONS APPEAR IN SCHEDULE B:

- 5 AGREEMENT RECORDED IN LIBER 966, PAGE 48. (LIBER NOT AVAILABLE)
- 6 SEWER AGREEMENT RECORDED IN LIBER 1317, PAGE 269. BLANKET IN NATURE
- AGREEMENT RECORDED IN LIBER 1819, PAGE 391. BLANKET RIGHTS TO THE RAILROAD FOR GRADING & CONSTRUCTIONS (8) TERMS, COVENANTS, CONDITIONS, PROVISIONS AND AGREEMENTS (OPTION TO PURCHASE/RIGHT OF FIRST
- REFUSAL/EASEMENTS) AS SET FORTH IN A LEASE DATED JUNE 13, 2001, AS EVIDENCED BY A MEMORANDUM OF LEASE MADE BY AND BETWEEN 131 REALTY CORP., AS LESSOR, AND AMOCO OIL COMPANY, AS LESSEE, DATED SEPTEMBER 5, 2001 AND RECORDED NOVEMBER 5, 2001 IN REEL 1925, PAGE WITH REGARD THERETO:

ASSIGNMENT AND ASSUMPTION AGREEMENT BY AND BETWEEN BP PRODUCTS NORTH AMERICA INC., F/K/A AMOCO OIL COMPANY AND SUCCESSOR IN INTEREST TO BP EXPLORATION & OIL INC., ASSIGNOR, AND ATLANTIS MANAGEMENT GROUP II, LLC, ASSIGNEE DATED OCTOBER 23, 2008 RECORDED NOVEMBER 7, 2008 IN CRFN 2008000434662. – BLANKET USE RESTRICTION

- 6. UNDERGROUND TANK SIZES WERE OBTAINED FROM INFORMATION RECEIVED FROM STATION MANAGER OR EMPLOYEE. ALL SIZES AND LOCATIONS ARE APPROXIMATE & ARE SUBJECT TO FIELD VERIFICATION.
- 7. ELEVATIONS REFER TO THE NORTH AMERICAN VERTICAL DATUM OF 1988 (NAVD88), BASED ON REF. #3, CONVERTED TO NAVD 88 (TO CONVERT TO BRONX HIGHWAY DATUM SUBTRACT 1.51' FROM THE ELEVATIONS SHOWN. TO CONVERT TO NGVD 1929 ADD 1.10' TO ELEVATIONS SHOWN.) TEMPORARY BENCH MARK SET TBM-A: DRILL HOLE SET IN CONCRETE WALKWAY
- ELEVATION= 32.28' PRIOR TO CONSTRUCTION IT IS THE CONTRACTOR'S RESPONSIBILITY TO VERIFY THAT THE BENCHMARKS ILLUSTRATED ON THIS SKETCH HAVE NOT BEEN DISTURBED AND THEIR ELEVATIONS HAVE BEEN CONFIRMED. ANY CONFLICTS MUST BE REPORTED PRIOR TO CONSTRUCTION.



REFERENCES:

- 1. THE OFFICIAL TAX MAP OF THE BOROUGH OF BRONX, BRONX COUNTY, CITY & STATE OF NEW YORK, SHEET 11. 2. MAP ENTITLED "RECORD MAP SECTION 1" AMENDED AND CORRECTED TO OCT. 27, 1992,
- OBTAINED FROM THE BRONX TOPOGRAPHIC BUREAU
- 3. MAP ENTITLED "GRADE SECTION 7" ORIGINAL SECTION FILED NOV 2, 1895, AMMENDED AND CORRECTED TO OCT. 6, 1993, OBTAINED FROM THE BRONX TOPOGRAPHIC BUREAU
- 4. MAP ENTITLED "RECORD MAP SECTION 7" AMENDED AND CORRECTED TO OCT. 5, 1993 OBTAINED FROM THE BRONX TOPOGRAPHIC BUREAU
- 5. WATER DISTRIBUTION MAPS PROVIDED BY THE CITY OF NEW YORK DEPARTMENT OF ENVIRONMENTAL PROTECTION, BUREAU OF WATER & SEWER OPERATIONS, DDM 133-12 & DDM 133-17.
- 6. SEWER MAP PROVIDED BY THE NEW YORK DEPT. OF ENVIRONMENTAL PROTECTION, BUREAU OF WATER & SEWER OPERATIONS.
- 7. MAP ENTITLED "SITE PLAN (BUILDING APPLICATION), 350/370 GRAND CONCOURSE, BRONX, NEW YORK, STORE #17782," PREPARED BY BOHLER ENGINEERING, P.C., DATED 10/19/01, LAST REVISED 5/9/02, SHEET NO. SP-1 OF 5.
- 8. MAP ENTITLED "GRADING/DRAINAGE/UTILITY PLAN, 350/370 GRAND CONCOURSE, BRONX, NEW YORK, STORE #17782," PREPARED BY BOHLER ENGINEERING, P.C., DATED 10/19/01, LAST REVISED 5/9/02, SHEET NO. SP-3 OF 5.
- 9. MAP ENTITLED "ALTA/ACSM LAND TITLE & TOPOGRAPHIC SURVEY, BP AMOCO CORPORATION, 350-358 GRAND CONCOURSE, LOTS 42 & 47, BLOCK 2341, SECTION 9, BOROUGH OF BRONX, COUNTY OF BRONX, STATE OF NEW YORK," PREPARED BY CONTROL POINT ASSOCIATES, INC., DATED 7-9-2001, LAST REVISED 7-19-2001, FILE NO. C02431.

SURVEYOR'S DESCRIPTION

ALL THAT CERTAIN PLOT, PIECE OR PARCEL OF LAND, SITUATES, LYING AND BEING IN THE BOROUGH AND COUNTY OF BRONX, CITY AND STATE OF NEW YORK, BOUNDED AND DESCRIBED AS FOLLOWS: BEGINNING AT A POINT ON THE EASTERLY SIDE OF GRAND CONCOURSE, FORMERLY MOTT AVENUE, DISTANT 119.90 FEET SOUTHERLY FROM THE CORNER FORMED BY THE INTERSECTION OF THE SOUTHERLY SIDE OF EAST 144TH STREET AND THE EASTERLY SIDE OF GRAND CONCOURSE;

RUNNING THENCE EASTERLY AT RIGHT ANGLES TO GRAND CONCOURSE AND PART OF THE DISTANT THROUGH A PARTY WALL, 100 FEET TO A POINT;

RUNNING THENCE SOUTHERLY AND PARALLEL WITH GRAND CONCOURSE 111.95 FEET TO A POINT; RUNNING THENCE EASTERLY AT RIGHT ANGLES TO GRAND CONCOURSE 5 FEET TO A POINT;

THENCE SOUTHWESTERLY ALONG THE LAND NOW OR LATE OF CATHERINE E. SINCLAIR KNOWN AS PARCEL 22, FORMING AN INTERIOR ANGLE OF 72 DEGREES 15 MINUTES 19 SECONDS, 52.50 FEET TO A POINT; RUNNING THENCE EASTERLY FORMING AN EXTERIOR ANGLE OF 72 DEGREES 15 MINUTES 19 SECONDS, 11 FEET TO A

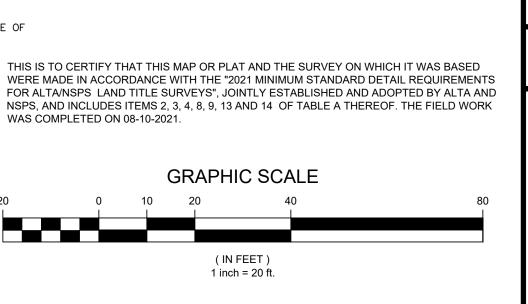
THENCE SOUTHERLY PARALLEL WITH SAID EASTERLY SIDE OF GRAND CONCOURSE; 150 FEET;

OF GRAND CONCOURSE. THENCE NORTHERLY ALONG THE EASTERLY SIDE OF GRAND CONCOURSE, 311.95 FEET TO THE POINT OR PLACE OF BEGINNING



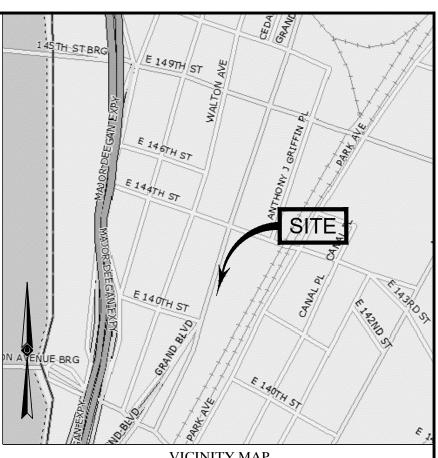


THENCE WESTERLY AT RIGHT ANGLES TO SAID EASTERLY SIDE OF GRAND CONCOURSE, 100 FEET TO SAID EASTERLY SIDE



UNAUTHORIZED ALTERATION OR ADDITION TO A SURVEY MAP BEARING A LICENSED LAND SURVEYOR'S SEAL IS A VIOLATION OF SECTION 7209, SUB-DIVISION 2, OF THE NEW YORK STATE EDUCATION LAW.

ONLY COPIES FROM THE ORIGINAL OF THIS SURVEY MARKED WITH AN ORIGINAL OF THE LAND SURVEYOR'S EMBOSSED SEAL SHALL BE CONSIDERED TO BE VALID TRUE COPIES.



VICINITY MAP ©2008 DeLorme. Street Atlas USA (NOT TO SCALE)

SCHEDULE A DESCRIPTION

ALL THAT CERTAIN PLOT, PIECE OR PARCEL OF LAND, SITUATED, LYING AND BEING IN THE BOROUGH AND COUNTY OF BRONX, CITY AND STATE OF NEW YORK BOUNCED AND DESCRIBED AS FOLLOWS: BEGINNING AT A POINT IN THE EASTERLY SAID OF GRAND CONCOURSE (FORMERLY KNOWN AS MOTT AVENUE) DISTANT SOUTHERLY 281.25 FEET MEASURE ALONE SAID EASTERLY SIDE OF EAST 144TH STREET SAID POINT BEING ALSO IN THE DIVISION LINE BETWEEN AND OF THE PARTY OF THE FIRST PART ON THE SOUTH AND LAND NOW OR FORMERLY OF JESSIE S. HONSIER ON THE NORTH;

RUNNING THENCE EASTERLY ALONG SAID DIVISION LINE AND THE EASTERLY PROLONGATION THEREOF 100 THENCE SOUTHERLY PARALLEL WITH SAID EASTERLY SIDE OF GRAND CONCOURSE; 150 FEET;

THENCE WESTERLY AT RIGHT ANGLES TO SAID EASTERLY SIDE OF GRAND CONCOURSE, 100 FEET TO SAID

THENCE NORTHERLY ALONG SAID EASTERLY SIDE OF GRAND CONCOURSE, 150 FEET TO THE POINT OR PLACE

ALL THAT CERTAIN PLOT. PIECE OR PARCEL OF LAND, SITUATED, LYING AND BEING IN THE BOROUGH AND COUNTY OF BRONX, CITY AND STATE OF NEW YORK BOUNDED AND DESCRIBED AS FOLLOWS: BEGINNING AT A POINT ON THE EASTERLY SIDE OF GRAND CONCOURSE (FORMERLY MOTT AVENUE) DISTANT 231.85 FEET EASTERLY FROM THE CORNER FORMED BY THE INTERSECTION OF THE SOUTHERLY SIDE OF GRAND CONCOURSE WITH THE SOUTHERLY SIDE OF EAST 144TH STREET BEING THE SOUTHWESTERLY CORNER OF LOT

THENCE SOUTHERLY ALONG THE SAID EASTERLY SIDE OF GRAND CONCOURSE, 50 FEET TO THE NORTHWESTERLY


THENCE EASTERLY AND AT RIGHT ANGLES TO GRAND CONCOURSE AND ALONG THE NORTHERLY SIDE OF LOT 45 ON THE LAND MAP 89 FEET TO A CORNER OR ANGLE AT THE SOUTHEASTERLY CORNER OF LOT 47 ON THE LAND MAP; THENCE NORTHEASTERLY ALONG THE LAND NOW OR LATE OF CATHERINE E. SINCLAIR KNOWN AS PARCEL 22, 52.50 FEET TO A POINT ON A LINE DRAWN FROM THE POINT OF BEGINNING; THENCE WESTERLY AND AT RIGHT ANGLES TO THE EASTERLY SIDE OF GRAND CONCOURSE, 105 FEET TO THE

ALL THAT CERTAIN PLOT, PIECE OR PARCEL OF LAND, SITUATES, LYING AND BEING IN THE BOROUGH AND COUNTY OF BRONX, CITY AND STATE OF NEW YORK, BOUNDED AND DESCRIBED AS FOLLOWS: BEGINNING AT A POINT ON THE EASTERLY SIDE OF GRAND CONCOURSE, FORMERLY MOTT AVENUE, DISTANT 119.90 FEET SOUTHERLY FROM THE CORNER FORMED BY THE INTERSECTION OF THE SOUTHERLY SIDE OF EAST 144TH STREET AND THE EASTERLY SIDE OF GRAND CONCOURSE;

RUNNING THENCE EASTERLY AT RIGHT ANGLES TO GRAND CONCOURSE AND PART OF THE DISTANT THROUGH A RUNNING THENCE SOUTHERLY AND PARALLEL WITH GRAND CONCOURSE 111.95 FEET TO A POINT;

RUNNING THENCE WESTERLY AT RIGHT ANGLES TO GRAND CONCOURSE 100 FEET TO THE SAID EASTERLY SIDE

THENCE NORTHERLY ALONG THE EASTERLY SIDE OF GRAND CONCOURSE, 111.95 FEET TO THE POINT OR PLACE



PROJECT NAME


LOT 42, BLOCK 2341 350-358 GRAND CONCOURSE

BOROUGH & COUNTY OF BRONX CITY AND STATE OF NEW YORK

DRAWING TITLE

BOUNDARY & TOPOGRAPHIC

SEAL & SIGNATURE



NEW YORK PROFESSIONAL LAND SURVEYOR #50765-

SURVEY			
	FIELD DATE:	08-10-2021	
	FIELD BK:	21-17	
	F. B. PAGE:	65	
	DATE:	08-25-2021	
	SCALE:	1"=20'	
	PROJECT No:	01-210331-00	
	DRAWING BY	: Z.B./E.B.	
	CHK BY:	J.J.W.	
	APPROVED B	BY: J.C.W.	
	DWG No:		
V-001.0.0			
	CAD FILE No:	PAGE No:	
	01-210331-00	1 OF 1	