



DATE: 4/15/2013

Site Code: 932036 Site Name: Carborundum Company, Globar

City:NiagaraTown:NiagaraRegion:9County:Niagara

Current Classification: 02 Proposed Classification: 04

Estimated Size (acres): 7.00 Disposal Area:

**Significant Threat:** Previously **Site Type:** 

**Priority ranking Score:** 230 **Project Manager:** Michael Hinton

**Summary of Approvals** 

Originator/Supervisor: Greg Sutton 01/23/2013

RHWRE: Gregory Sutton / Martin Doster: 02/21/2013

BEEI of NYSDOH: 03/18/2013

CO Bureau Director: Michael Cruden, Director, Region 9: 03/18/2013

Assistant Division Director: Michael J. Ryan, P.E.: 03/20/2013

#### **Basis for Classification Change**

IRMs performed in 1999 and 2004 in Operable Unit 1(OU#1) and Operable Unit 3 (OU#3) removed soil contamination. NFA RODs were signed in October 2000 for OU1/OU2 and August 2004 for OU#3. Groundwater (OU#2) contamination requires long term groundwater monitoring to assess the monitored natural attenuation process. Pilot studies to enhance the natural groundwater attenuation were performed in 2009 and efforts to stimulate the attenuation process were made. An Environmental Notice was filed March 2012 that restricts site and groundwater use and requires soil vapor intrusion evaluation if the facility is reoccupied. SVI ICAR memo signed November 29, 2012

#### Site Description - Last Review: 03/18/2013

#### Location:

The former Carborundum Globar facility is located in a mixed industrial/residential area in the northern section of the Town of Niagara. The site is located on Hyde Park Blvd at the northeast corner of Rhode Island Street and consists of a large former industrial complex. There are residential areas to the south and east of the site and mixed industrial properties to the north. Hyde Park Boulevard, which is the boundary between the Town of Niagara and the City of Niagara Falls, is immediately to the west and contains a mix of residential and commercial facilities.

#### Site Features:

The 7 acre site consists of a former manufacturing plant building and the former parking/storage area east of



## NEW YORK STATE DEPARTMENT OF ENVIRONMENTAL CONSERVATION DIVISION OF ENVIRONMENTAL REMEDIATION

**Site Classification Report** 



DATE: 4/15/2013

**Site Code:** 932036 Site Name: Carborundum Company, Globar

the building structure.

#### Current Zoning:

The property is currently zoned Heavy Industry in the Town of Niagara Zoning Ordinance.

#### Historical Uses:

The Carborundum Company purchased the plant from the Globar Company in 1936 and manufactured heating elements and electronic components from silicon carbide. The Carborundum Company was purchased by BP America and the Globar facility was subsequently sold to CESWID, Inc. in 1993.

BP America retained the responsibility for pre-existing conditions when they sold the facility to CESIWID.

#### Remedial History:

In 1992 and under an order on consent (legal agreement) with the NYSDEC, the Carborundum Company performed a Preliminary Site Assessment (PSA) of the facility. This study determined that hazardous waste was present on the site and the site was listed as a Class 2 Inactive Hazardous Waste Disposal site in the State's registry. In 1993, the Carborundum Company completed another Preliminary Site Assessment of the facility and found the presence of hazardous waste resulting from past spills and leaks from bulk chemical storage generally located in the gravel portion of the former storage area of the plant site contaminating site soils and underlying groundwater.

In September 1995, BP America and the New York State Department of Environmental Conservation executed an Order on Consent to undertake a Remedial Investigation/Feasibility Study (RI/FS) to assess the nature and extent of contamination at the facility and evaluate remedial alternatives for site cleanup.

The Remedial Investigation began in August 1995 and the Remedial Investigation Report (RI) was issued in January 1997. A supplemental investigation was undertaken, with the findings published in the Phase 2 Remedial Investigation Report dated May 1998. As a result of the Remedial Investigations an Interim Remedial Measure (IRM) was undertaken in the summer of 1999 to remove the source of groundwater contamination found on the facility. A Feasibility Study (FS) was then completed in January 2000 that discussed the results of the IRM program and evaluated the options available to address the groundwater contamination.

The majority of the soil contamination was removed and disposed off-site during the performance of two Interim Remedial Measures in 1999 and 2002. Groundwater monitoring wells were installed to monitor natural attenuation of residual groundwater contamination. Records of Decision were issued in October 2000 and August 2004 that determined no further action is necessary to address the site's soil and groundwater contamination. An OM and M plan was subsequently approved by the Department to monitor the natural attenuation of the contaminants found in the groundwater.

In order to expedite groundwater remediation, BP America conducted a pilot study in 2008 to assess the feasibility of enhancing the bio-degradation of the groundwater contaminates in the overburden soils. The study was continued in 2009 with the evalution of the bedrock zones. Results showed increased degradation of contaminants and a final report on the Pilot Study submitted in September 2010. The report recommended continued groundwater monitoring and development of a work plan for additional full scale substrate



## NEW YORK STATE DEPARTMENT OF ENVIRONMENTAL CONSERVATION DIVISION OF ENVIRONMENTAL REMEDIATION





DATE: 4/15/2013

**Site Code:** 932036 Site Name: Carborundum Company, Globar

injections. A work plan was submitted and approved by DEC in August 2011 and is currently being implemented at the site.

A Soil Vapor Intrusion Assessment was conducted in 2006/2007 and resulted in reports dated May 24, 2007 and a supplemental SVI report dated September 14, 2007. The results of the SVI investigations support that there is no concern for soil vapor intrusion in structures adjacent to the site.

The Department placed a Deed Notice on the property which was filed with the Niagara County Clerk on March 6, 2012 (Inst #2012-04904). The notice identifies the future use of the site is restricted to industrial use and that any change of use, re-occupancy of site buildings or new construction on the site requires an evaluation of the potential for soil vapor intrusion.

#### Operable Units:

The site was divided into three operable units.

An operable unit represents a portion of a remedial program for a site that for technical or administrative reasons can be addressed separately to investigate, eliminate or mitigate a release, threat of a release or exposure pathway resulting from the site contamination.

Operable Unit #1 (OU #1) Soil: The NYSDEC issued a Record of Decision for OU#1 in October 2000 and selected a No Further Remedial Action remedy for the on-site soil. An interim remedial measure (IRM) completed in August 1999 removed most of the contaminated soil from the site. The remaining soil contamination is at depth (10-24 feet below the ground surface) and does not pose an exposure concern for those using the site or the nearby residents.

Operable Unit #2 (OU #2) Groundwater: The NYSDEC issued a Record of Decision for OU#2 in October 2000 and selected a No Further Remedial Action remedy with a groundwater monitoring program to assess the effectiveness of the soil removal IRM that removed most of the source of groundwater contamination at the Carborundum Globar site. It is expected since the contamination source has been removed, that natural attenuation will continue and will effectively reduce the concentrations of contaminants in the groundwater, and eventually attain the remedial goals for groundwater.

Operable Unit #3 (OU#3) Soil East of Site: Soil contamination was found to extend off-site to the east during the performance of the IRM on OU #l. The investigation determined that contamination found at OU#3 was limited and easily excavated and disposed. An IRM Work Plan was prepared by BP America and approved in August 2002. Excavation to remove the identified contamination in OU#3 began in December 2002 and a completion report was approved in February 2004. A Record of Decision was issued in August 2004 indicating that No Further Action was required in OU#3.

#### Geology/Hydrology:

General geology in the area consists of Glaciolacustrine sediments and glacial till 17-32 feet in thickness overlying Middle Silurian Dolostone bedrock of the Lockport Dolomite. Groundwater is present in both the glacial till (overburden) and underlying rock (bedrock) at the site. The water table in the vicinity of the site occurs at depths ranging from 3 to 7 feet below ground surface with perched conditions reported at the northeast edge of the site. Flow directions are southwesterly across the site for both overburden groundwater and the deeper bedrock groundwater.



### NEW YORK STATE DEPARTMENT OF ENVIRONMENTAL CONSERVATION DIVISION OF ENVIRONMENTAL REMEDIATION





DATE: 4/15/2013

**Site Code:** 932036 Site Name: Carborundum Company, Globar

#### **Contaminants of Concern (Including Materials Disposed)**

**Quantity Disposed** 

#### **OU 01**

TRICHLOROETHENE (TCE) 1,2-DICHLOROETHANE VINYL CHLORIDE **ACETONE** 

XYLENE (MIXED)

**TOLUENE** 

**ETHYLBENZENE** 

**NAPHTHALENE** 

**FLUORENE** 

**ANTHRACENE** 

BENZ(A)ANTHRACENE

BENZO(B)FLUORANTHENE

BENZO(A)PYRENE

**ACENAPTHYLENE** 

**PHENANTHRENE** 

**PYRENE** 

Chrysene

BENZO[K]FLUORANTHENE

indeno(1,2,3-cd)pyrene

#### **OU 02**

TRICHLOROETHENE (TCE) 1,2-DICHLOROETHANE VINYL CHLORIDE **BENZENE** 

#### **OU 03A**

TRICHLOROETHENE (TCE) 1.2-DICHLOROETHANE

Groundwater, Soil, Soil Vapor **Analytical Data Available for:** 

**Applicable Standards Exceeded for:** Groundwater, Soil

#### **Site Environmental Assessment-**Last Review: 03/18/2013

#### Prior to Remediation:

Documented disposal of hazardous waste (spent solvents) had caused significant soil contamination, shallow overburden groundwater contamination, bedrock groundwater contamination and off-site migration of contaminated groundwater.

#### Post Remediation:

Environmental impacts have been mitigated by the removal of contaminated soil and natural attenuation of impacted groundwater. Long-term monitoring of groundwater is ongoing.

An Environmental Notice has been filed (March 2012) to restrict site use to industrial and require a soil vapor assessment of site buildings if change of use, re-occupancy or new construction occurs.





DATE: 4/15/2013

Site Code: 932036 Site Name: Carborundum Company, Globar

#### Site Health Assessment - Last Update: 08/20/2012

Since some contaminated soils remain at the site below concrete or clean backfill, people will not come in contact with contaminated soils unless they dig below the surface materials. People are not drinking contaminated groundwater because the area is served by a public water supply that is not affected by this contamination. Volatile organic compounds in the groundwater may move into the soil vapor (air spaces within the soil), which in turn may move into overlying buildings and affect the indoor air quality. This process, which is similar to the movement of radon gas from the subsurface into the indoor air of buildings, is referred to as soil vapor intrusion. Currently there are no occupied buildings on the site. An evaluation of the potential for soil vapor intrusion will be completed should the current use of the site change.

|  | Start    |     | End      |     |
|--|----------|-----|----------|-----|
| OU 00  |          |     |          |     |
| OGC Docket - Environmental Notice              | 11/7/11  | ACT | 3/6/12   | ACT |
| Remedial System Optimization - Site Management | 6/30/08  | ACT | 10/4/10  | ACT |
| Site Management                                | 4/1/13   | ACT | 4/1/43   | PLN |
| OU 01  |          |     |          |     |
| Reclass Pkg.                                   | 3/1/05   | ACT | 3/26/13  | ACT |
| Remedial Investigation                         | 9/1/95   | ACT | 10/27/00 | ACT |
| Site Characterization                          | 5/1/92   | ACT | 8/1/93   | ACT |
| VI Evaluation                                  | 11/8/06  | ACT | 11/29/12 | ACT |
| OU 01A   |          |     |          |     |
| Remedial Action                                | 5/1/99   | ACT | 2/28/00  | ACT |
| Remedial Design                                | 3/1/99   | ACT | 4/1/99   | ACT |
| OU 02  |          |     |          |     |
| Remedial Action                                | 10/23/00 | ACT | 10/30/00 | ACT |
| OU 03  |          |     |          |     |
| Remedial Investigation                         | 8/31/01  | ACT | 8/23/04  | ACT |
| OU 03A   |          |     |          |     |
| Remedial Action                                | 12/16/02 | ACT | 12/31/02 | ACT |
| Remedial Design                                | 4/15/02  | ACT | 8/26/02  | ACT |
|  |          |     |          |     |

## **Remedy Description and Cost**

#### Remedy Description for Operable Unit 01

No further action with on-site soils, GW remedy is MNA with long term monitoring

#### **Total Cost**





DATE: 4/15/2013

Site Code: 932036 Site Name: Carborundum Company, Globar

### Remedy Description for Operable Unit 01A

Excavation and off-site disposal of identified source area soil contamination.

**Total Cost** 





DATE: 4/15/2013

Site Code: 932036 Site Name: Carborundum Company, Globar

#### Remedy Description for Operable Unit 02

Development of a groundwater monitoring program and preparation and submittal to the NYSDEC of an annual report

- -Installation of required monitoring wells
- -Periodic collection and analysis of groundwater and sewer samples
- -Evaluation of the progress of the natural attenuation process in achieving the remedial goals for the site groundwater. If this evaluation indicates insufficient progress, then additional or a more aggressive action will be required; and
- -Evaluation of the necessity for deed restrictions should the site zoning change. (A deed notice was filed in March 2012 restricting the future site use to industrial and that with any change of use, re-occupancy of site buildings or new construction on the site requiring an evaluation of the potential for soil vapor intrusion)

#### **Total Cost**





DATE: 4/15/2013

Site Code: 932036 Site Name: Carborundum Company, Globar

#### Remedy Description for Operable Unit 03

Remedial Investigation in the OU#3 off-site area to the east was completed in February 2002 and based on the results of the RI contaminated soil in OU#3 was excavated and disposed off-site.

Total Cost \$0





DATE: 4/15/2013

**Site Code:** 932036 Site Name: Carborundum Company, Globar

#### Remedy Description for Operable Unit 03A

The IRM to excavated contaminated soil in the off-site area east of the site was begun in December 2002. A No Further Action Record of Decision was issued in August 2004.

#### **Total Cost**

**OU** 00 Status: ACT Site Management Plan Approval: 04/01/2013

#### NEW YORK STATE DEPARTMENT OF ENVIRONMENTAL CONSERVATION **Site Management Form**

4/15/2013

SITE DESCRIPTION

SITE NO. 932036

**SITE NAME Carborundum Company, Globar** 

SITE ADDRESS: 3425 Hyde Park Blvd. ZIP CODE: 14305

CITY/TOWN: Niagara

COUNTY: Niagara

ALLOWABLE USE: Industrial

#### SITE MANAGEMENT DESCRIPTION

SITE MANAGEMENT PLAN INCLUDES: YES NO

G } IC/EC Certification Plan Monitoring Plan G

Operation and Maintenance (O&M) Plan

} Periodic Review Frequency: once a year

Periodic Review Report Submittal Date:



## NEW YORK STATE DEPARTMENT OF ENVIRONMENTAL CONSERVATION DIVISION OF ENVIRONMENTAL REMEDIATION

#### **Site Classification Report**



DATE: 4/15/2013

Site Code: 932036 Site Name: Carborundum Company, Globar

#### **Description of Institutional Control**

3425 Hyde Park Blvd, LLC

1608 N. 43rd. St.

3425 Hyde Park Blvd

Environmental Notice Block: 002 Lot: 001

Sublot: 000

Section: 130

Subsection: 019

S\_B\_L Image: 130.19-2-1
Building Use Restriction
Ground Water Use Restriction

Landuse Restriction

Monitoring Plan

Ε

**STEMCOR CORPORATION** 

3425 HYDE PARK BLVD

Other Controls Block: 0002 Lot: 001

Sublot: 000 Section: 130

Subsection: 019

S\_B\_L Image: 130.19-2-1 Zoning Restriction

**Description of Engineering Control** 

Not Applicable/No EC's



#### New York State Department of Environmental Conservation

### PUBLIC NOTICE

## State Superfund Program

\*Receive Site Information by *Email*. See **For More Information** to learn how.

Site Name: Carborundum Company, Globar

Tax Map No. 130.19-2-1

Site No. 932036

Site Location: 3425 Hyde Park Blvd., Town of Niagara, Niagara County 14305

April 15, 2013

#### Inactive Hazardous Waste Disposal Site Classification Notice

The Inactive Hazardous Waste Disposal Site Program (the State Superfund Program) is the State's program for identifying, investigating, and cleaning up sites where the disposal of hazardous waste may present a threat to public health and/or the environment. New York State Department of Environmental Conservation (DEC) maintains a list of these sites in the Registry of Inactive Hazardous Waste Disposal Sites (the "Registry"). The site identified above, and located on a map on the reverse side of this page, was recently reclassified on the Registry as a Class 4site as it no longer presents a significant threat to public health and/or the environment for the following reasons:

Several remedial actions were implemented to address volatile organic and semi volatile organic contamination in soil and groundwater. However, contamination remains in soil, groundwater, and possibly soil vapor. Through continued site management, human exposures to this residual contamination will be addressed as follows:

- Soil: Residual soil contamination remains on site. The majority of the site is paved or covered with existing concrete and buildings. Use and development of this site is restricted to industrial uses. Future excavations at the site will be conducted in accordance with an approved excavation plan to ensure that human exposures to contaminated soil are properly managed.
- Groundwater: Groundwater use at the site is restricted without necessary water quality treatment.
- Soil Vapor: If existing buildings are reoccupied or new buildings are constructed on the site, a soil vapor intrusion evaluation will be completed and, if necessary, appropriate actions will be taken to address exposures.

Periodic reviews will be completed to certify that these elements of the remedy are being implemented and remain effective.

If you own property adjacent to this site and are renting or leasing your property to someone else, please share this information with them. If you no longer wish to be on the contact list for this site or otherwise need to correct our records, please contact DEC's Project Manager listed below.

#### FOR MORE SITE INFORMATION

Additional information about this site can be found using DEC's "Environmental Site Remediation Database Search" engine which is located on the internet at:

http://www.dec.ny.gov/cfmx/extapps/derexternal/haz/details.cfm?pageid=3&progno=932036

Comments and questions are always welcome and should be directed as follows:

Project Related Ouestions Michael Hinton, Project Manager NYS Department of Env. Conservation Div of Environmental Remediation 270 Michigan Ave. Buffalo, NY 14203 mjhinton@gw.dec.state.ny.us

716-851-7220

DEC is sending you this notice in accordance with Environmental Conservation Law Article 27, Title 13 and its companion regulation (6 NYCRR 375-2.7(b)(6)(ii)) which requires DEC to notify all parties on the contact list for this site of this recent action.

## Approximate Site Location

Carborundum Company, Globar Site ID: 932036 3425 Hyde Park Blvd.



## FOR MORE INFORMATION

#### Receive Site Updates by Email

Have site information such as this public notice sent right to your email inbox. DEC invites you to sign up with one or more contaminated sites county email listservs available at the following web page: <a href="https://www.dec.ny.gov/chemical/61092.html">www.dec.ny.gov/chemical/61092.html</a>. It's quick, it's free, and it will help keep you better informed.

As a listsery member, you will periodically receive site-related information/announcements for all contaminated sites in the county(ies) you select.

You may continue also to receive paper copies of site information for a time after you sign up with a county listsery, until the transition to electronic distribution is complete.

Note: Please disregard if you received this notice by way of a county email listserv.



#### **Electronic copies:**

- R. Schick, Director, Division of Environmental Remediation
- A. English, Director, Bureau of Technical Support
- K. Lewandowski, Chief, Site Control Section
- M. Cruden, Director, Remedial Bureau E
- G. Sutton, RHWRE, Region 9
- D. Denk, Regional Permit Administrator, Region 9
- M. Gollwitzer, Regional CPS, Region 9
- K. Davidson, Regional CPS, Region 9
- K. Anders, NYSDOH
- L. Ennist, DER, Bureau of Program Management
- M. Hinton, Project Manager
- James DeVald, Niagara County Health Dept. (james.devald@niagaracounty.com)
- B. Anderson, Site Control Section

3425 Hyde Park Boulevard, LLC 3425 Hyde Park Blvd Niagara Falls, NY 14305 Seven Grand Properties, LLC 3455 Hyde Park Blvd Niagara Falls, NY 14305 Specialized Equipment Sales 3465 Hyde Park Blvd Niagara Falls, NY 14305

Niagara Vest inc 3505 Hyde Park Blvd Niagara Falls, NY 14305 Resident 2996 Rhode Island Ave Niagara Falls, NY 14305 Niagara County Water District 5450 Ernest Rd PO Box 315 Lockport, NY 14095-0315

Town of Niagara 7105 Lockport Rd Niagara Falls, NY 14305 Town of Niagara Zoning Board Chairman 7105 Lockport Rd Niagara Falls, NY 14305 Niagara County Manager 59 Park Ave Lockport, NY 14094

Niagara County Legislature Chairman 59 Park Ave Lockport, NY 14094 Niagra County Legislature 6th District 59 Park Ave Lockport, NY 14094 Niagara County Planning Board 6311 Inducon Corporate Drive Sanborn, NY 14132



New York State Department of Environmental Conservation

Albany, NY 12233 7020 625 Broadway

RETURN SERVICE REQUESTED



BUREAU OF TECHNICAL SUPPORT

3425 Hyde Park Boulevard LLC Attn: Mr. John Simon or

Current Owner/Occupant

3425 Hyde Park NIXIE

Niagara Falls, N

146 DE 1

00 04/09/13

NOT DELIVERABLE AS ADDRESSED UNABLE TO FORWARD BC: 122337020

## **New York State Department of Environmental Conservation**

Division of Environmental Remediation Bureau of Technical Support, 11<sup>th</sup> Floor

625 Broadway, Albany, NY 12233-7020

Phone: (518) 402-9543 • Fax: (518) 402-9547

Website: www.dec.ny.gov



March 26, 2013

3425 Hyde Park Boulevard LLC Attn: Mr. John V. Simon, Jr. 1608 N. 43<sup>rd</sup> Street Tampa, FL 33605

3425 Hyde Park Boulevard LLC Attn: Mr. John Simon or Current Owner/Occupant 3425 Hyde Park Blvd. Niagara Falls, NY 14302

Dear Mr. Simon:

As mandated by Section 27-1305 of the Environmental Conservation Law (ECL), the New York State Department of Environmental Conservation (Department) must maintain a Registry of all inactive disposal sites suspected or known to contain hazardous waste. The ECL also mandates that this Department notify the owner of all or any part of each site or area included in the Registry of Inactive Hazardous Waste Disposal Sites as to changes in site classification.

Our records indicate that you are the owner or part owner of the site listed below. Therefore, this letter constitutes notification of change in the classification of such site in the Registry of Inactive Hazardous Waste Disposal Sites in New York State.

**DEC Site No.:** 932036

Site Name: Carborundum Company, Globar

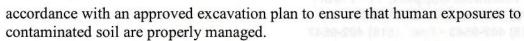
Site Address: 3425 Hyde Park Blvd., Niagara, NY 14305

Classification change: Class 2 to 4

The reason for the change is as follows:

Several remedial actions were implemented to address volatile organic and semi volatile organic contamination in soil and groundwater. However, contamination remains in soil, groundwater, and possibly soil vapor. Through continued site management, human exposures to this residual contamination will be addressed as follows:

Soil: Residual soil contamination remains on site. The majority of the site is paved
or covered with existing concrete and buildings. Use and development of this site
is restricted to industrial uses. Future excavations at the site will be conducted in



- Groundwater: Groundwater use at the site is restricted without necessary water quality treatment.
- Soil Vapor: If existing buildings are reoccupied or new buildings are constructed on the site, a soil vapor intrusion evaluation will be completed and, if necessary, appropriate actions will be taken to address exposures.

Periodic reviews will be completed to certify that these elements of the remedy are being implemented and remain effective.

Enclosed is a copy of the Department's Inactive Hazardous Waste Disposal Site Report form as it appears in the Registry. An explanation of the site classifications is available at <a href="http://www.dec.ny.gov/chemical/8663.html">http://www.dec.ny.gov/chemical/8663.html</a>. The Law allows the owner and/or operator of a site listed in the Registry to petition the Commissioner of the New York State Department of Environmental Conservation for deletion of such site, modification of site classification, or modification of any information regarding such site, by submitting a written statement setting forth the grounds of the petition.

Such petition may be addressed to:

Honorable Joseph J. Martens Commissioner New York State Department of Environmental Conservation 625 Broadway Albany, New York 12233-1010

For additional information, please contact Mr. Michael Hinton, the project manager at (716) 851-7220.

Sincerely,

for Ke

Kelly A. Lewandowski, P.E.

Chief

Site Control Section

BA/sls Enclosure

ec:

R. Schick

L. Zeppetelli

A. English

M. Hinton

K. Lewandowski

bec: w/Enc.

K. Anders, NYSDOH

M. Cruden, Director, Remedial Bureau E

M. Brady, Regional Attorney, Region 9

D. Denk, Regional Permit Administrator, Region 9

G. Sutton, RHWRE, Region 9

J. Devald, Niagara County Health Department (james.devald@niagaracounty.com)

B. Anderson, Site Control Section



# NEW YORK STATE DEPARTMENT OF ENVIRONMENTAL CONSERVATION DIVISION OF ENVIRONMENTAL REMEDIATION Inactive Hazardous Waste Disposal Report



Site Code

932036

Site Name

Carborundum Company, Globar

Address

3425 Hyde Park Blvd.

Classification

04

City

Niagara

Zip 14305

Region

9

County Niagara

Town Niagara

ii Niagara

Latitude

43 degrees, 7 minutes, 9.32 seconds

Estimated Size

7.0000

Longitude

-79 degrees, 1 minutes, 57.97 seconds

Site Type

Disposal Area

#### Site Description

#### Location:

The former Carborundum Globar facility is located in a mixed industrial/residential area in the northern section of the Town of Niagara. The site is located on Hyde Park Blvd at the northeast corner of Rhode Island Street and consists of a large former industrial complex. There are residential areas to the south and east of the site and mixed industrial properties to the north. Hyde Park Boulevard, which is the boundary between the Town of Niagara and the City of Niagara Falls, is immediately to the west and contains a mix of residential and commercial facilities.

#### Site Features:

The 7 acre site consists of a former manufacturing plant building and the former parking/storage area east of the building structure.

#### Current Zoning:

The property is currently zoned Heavy Industry in the Town of Niagara Zoning Ordinance.

#### Historical Uses:

The Carborundum Company purchased the plant from the Globar Company in 1936 and manufactured heating elements and electronic components from silicon carbide. The Carborundum Company was purchased by BP America and the Globar facility was subsequently sold to CESWID, Inc. in 1993.

BP America retained the responsibility for pre-existing conditions when they sold the facility to CESIWID.

#### Remedial History:

In 1992 and under an order on consent (legal agreement) with the NYSDEC, the Carborundum Company performed a Preliminary Site Assessment (PSA) of the facility. This study determined that hazardous waste was present on the site and the site was listed as a Class 2 Inactive Hazardous Waste Disposal site in the State's registry. In 1993, the Carborundum Company completed another Preliminary Site Assessment of the facility and found the presence of hazardous waste resulting from past spills and leaks from bulk chemical storage generally located in the gravel portion of the former storage area of the plant site contaminating site soils and underlying groundwater.

In September 1995, BP America and the New York State Department of Environmental Conservation executed an Order on Consent to undertake a Remedial Investigation/Feasibility Study (RI/FS) to assess the nature and extent of contamination at the facility and evaluate remedial alternatives for site cleanup.

The Remedial Investigation began in August 1995 and the Remedial Investigation Report (RI) was issued in January 1997. A supplemental investigation was undertaken, with the findings published in the Phase 2 Remedial Investigation Report dated May 1998. As a result of the Remedial Investigations an Interim Remedial Measure (IRM) was undertaken in the summer of 1999 to remove the source of groundwater contamination found on the facility. A Feasibility Study (FS) was then completed in January 2000 that discussed the results of the IRM program and evaluated the options available to address the groundwater contamination.

The majority of the soil contamination was removed and disposed off-site during the performance of two Interim Remedial Measures in 1999 and 2002. Groundwater monitoring wells were installed to monitor natural attenuation of residual groundwater contamination. Records of Decision were issued in October 2000 and August 2004 that determined no further action is necessary to address the site's soil and groundwater contamination. An OM and M plan was subsequently approved by the Department to monitor the natural attenuation of the contaminants found in the groundwater.

In order to expedite groundwater remediation, BP America conducted a pilot study in 2008 to assess the feasibility of enhancing the bio-degradation of the groundwater contaminates in the overburden soils. The study was continued in 2009 with the evalution of the

#### 3/26/2013

bedrock zones. Results showed increased degradation of contaminants and a final report on the Pilot Study submitted in September 2010. The report recommended continued groundwater monitoring and development of a work plan for additional full scale substrate injections. A work plan was submitted and approved by DEC in August 2011 and is currently being implemented at the site.

A Soil Vapor Intrusion Assessment was conducted in 2006/2007 and resulted in reports dated May 24, 2007 and a supplemental SVI report dated September 14, 2007. The results of the SVI investigations support that there is no concern for soil vapor intrusion in structures adjacent to the site.

The Department placed a Deed Notice on the property which was filed with the Niagara County Clerk on March 6, 2012 (Inst #2012-04904). The notice identifies the future use of the site is restricted to industrial use and that any change of use, re-occupancy of site buildings or new construction on the site requires an evaluation of the potential for soil vapor intrusion.

#### Operable Units:

The site was divided into three operable units.

An operable unit represents a portion of a remedial program for a site that for technical or administrative reasons can be addressed separately to investigate, eliminate or mitigate a release, threat of a release or exposure pathway resulting from the site contamination.

Operable Unit #1 (OU #1) Soil: The NYSDEC issued a Record of Decision for OU#1 in October 2000 and selected a No Further Remedial Action remedy for the on-site soil. An interim remedial measure (IRM) completed in August 1999 removed most of the contaminated soil from the site. The remaining soil contamination is at depth (10-24 feet below the ground surface) and does not pose an exposure concern for those using the site or the nearby residents.

Operable Unit #2 (OU #2) Groundwater: The NYSDEC issued a Record of Decision for OU#2 in October 2000 and selected a No Further Remedial Action remedy with a groundwater monitoring program to assess the effectiveness of the soil removal IRM that removed most of the source of groundwater contamination at the Carborundum Globar site. It is expected since the contamination source has been removed, that natural attenuation will continue and will effectively reduce the concentrations of contaminants in the groundwater, and eventually attain the remedial goals for groundwater.

Operable Unit #3 (OU#3) Soil East of Site: Soil contamination was found to extend off-site to the east during the performance of the IRM on OU #1. The investigation determined that contamination found at OU#3 was limited and easily excavated and disposed. An IRM Work Plan was prepared by BP America and approved in August 2002. Excavation to remove the identified contamination in OU#3 began in December 2002 and a completion report was approved in February 2004. A Record of Decision was issued in August 2004 indicating that No Further Action was required in OU#3.

Geology/Hydrology:

General geology in the area consists of Glaciolacustrine sediments and glacial till 17-32 feet in thickness overlying Middle Silurian Dolostone bedrock of the Lockport Dolomite. Groundwater is present in both the glacial till (overburden) and underlying rock (bedrock) at the site. The water table in the vicinity of the site occurs at depths ranging from 3 to 7 feet below ground surface with perched conditions reported at the northeast edge of the site. Flow directions are southwesterly across the site for both overburden groundwater and the deeper bedrock groundwater.

#### Contaminants of Concern (Including Materials Disposed)

Quantity

#### OU 01

TRICHLOROETHENE (TCE)

1,2-DICHLOROETHANE

VINYL CHLORIDE

**ACETONE** 

XYLENE (MIXED)

TOLUENE

ETHYLBENZENE

**NAPHTHALENE** 

FLUORENE

**ANTHRACENE** 

BENZ(A)ANTHRACENE

BENZO(B)FLUORANTHENE

BENZO(A)PYRENE

**ACENAPTHYLENE** 

PHENANTHRENE

**PYRENE** 

3/26/2013

Chrysene

BENZO[K]FLUORANTHENE

indeno(1,2,3-cd)pyrene

OU 02

TRICHLOROETHENE (TCE) 1,2-DICHLOROETHANE VINYL CHLORIDE

BENZENE

**OU 03A** 

TRICHLOROETHENE (TCE)
1,2-DICHLOROETHANE

Analytical Data Available for :

Groundwater, Soil, Soil Vapor

Applicable Standards Exceeded for:

Groundwater, Soil

#### Site Environmental Assessment

Prior to Remediation:

Documented disposal of hazardous waste (spent solvents) had caused significant soil contamination, shallow overburden groundwater contamination, bedrock groundwater contamination and off-site migration of contaminated groundwater.

#### Post Remediation:

Environmental impacts have been mitigated by the removal of contaminated soil and natural attenuation of impacted groundwater. Long-term monitoring of groundwater is ongoing.

An Environmental Notice has been filed (March 2012) to restrict site use to industrial and require a soil vapor assessment of site buildings if change of use, re-occupancy or new construction occurs.

#### Site Health Assessment

Since some contaminated soils remain at the site below concrete or clean backfill, people will not come in contact with contaminated soils unless they dig below the surface materials. People are not drinking contaminated groundwater because the area is served by a public water supply that is not affected by this contamination. Volatile organic compounds in the groundwater may move into the soil vapor (air spaces within the soil), which in turn may move into overlying buildings and affect the indoor air quality. This process, which is similar to the movement of radon gas from the subsurface into the indoor air of buildings, is referred to as soil vapor intrusion. Currently there are no occupied buildings on the site. An evaluation of the potential for soil vapor intrusion will be completed should the current use of the site change.

#### **Owners**

#### Current Owner(s)

JOHN V. SIMON JR.

3425 HYDE PARK BLVD.LLC

1608 N. 43RD. STREET

TAMPA

FL 33605

**Operators** 

#### **Current Operator(s)**

CARBORUNDUM CORPORATION

6600 WALMORE ROAD

NIAGARA FALLS

NY

14204

John Simon

3425 Hyde Park Boulevard LLC

3425 Hyde Park Blvd

Niagara Falls

NY 14302

#### Previous Owner(s)

CARBORUNDUM CORPORATION, GLOBAR

HYDE PARK BLVD.

NIAGARA FALLS

NY I

#### Disposal Owner(s)

CARBORUNDUM CORPORATION, GLOBAR



Nirav R. Shah, M.D., M.P.H. Commissioner

HEALTH Executive Deputy Commissioner

Sue Kelly

March 18, 2013

Mr. Michael Cruden Division of Environmental Remediation NYS Department of Environmental Conservation 625 Broadway Albany, New York 12233

> **Reclassification Package** Re:

> > Carborundum Company, Globar Site #932036 Niagara (T), Niagara County

Dear Mr. Cruden:

At your request, we have reviewed the New York State Department of Environmental Conservation's (NYSDEC's) proposal to reclassify the above-referenced site from Class 2 to Class 4 on the NYSDEC's Registry of Inactive Hazardous Waste Disposal Sites. Specifically, we reviewed the proposal to determine whether this reclassification is protective of public health. I understand that several remedial actions were implemented to address volatile organic and semi volatile organic contamination in soil and groundwater. However, contamination remains in soil, groundwater, and possibly soil vapor. Through continued site management, human exposures to this residual contamination will be addressed as follows.

- Soil: Residual soil contamination is beneath a site cover system, which will be maintained. Use and development of this site is restricted to industrial uses. Future excavations at the site will be conducted in accordance with an approved excavation plan to ensure that human exposures to contaminated soil are properly managed.
- Groundwater: Groundwater use at the site is restricted without necessary water quality treatment.
- Soil Vapor: If existing buildings are reoccupied or new buildings are constructed on the site, a soil vapor intrusion evaluation will be completed and, if necessary, appropriate actions will be taken to address exposures.

Periodic reviews will be completed to certify that these elements of the remedy are being implemented and remain effective. Based on this information, I believe the proposal is protective of public health and concur with the Class 4 (requires continued site management) classification. If you have any questions, please contact Ms. Deanna Ripstein or me at (518) 402-7880.

Sincerely,

Krista M. Anders, Acting Director

Kiista H. anders

Bureau of Environmental Exposure Investigation

**HEALTH.NY.GOV** facebook.com/NYSDOH twitter.com/HealthNYGov ec: A. Salame-Alfie, Ph.D.

D. Ripstein / e-File

R. Van Houten / M. Forcucci – NYSDOH WRO

J. Devald – NCHD

M. Ryan / K. Lewandowski – NYSDEC Central Office

G. Sutton / M. Hinton – NYSDEC Region 9

 $P:\ Bureau\ Sites\ Region\_9\ NIAGARA\ 932036\ Reclass\_DOHC on cur\_031813\_932036.pdf$ 

|      | UIS CHECKLIST FOR COMPLETING RECLASSIF   | ICATIONS FROM CLASS 2/3 TO CLASS 4  |
|------|--|---|
| SITE | NAME: Carborundum Globar   | SITE ID # <u>932036</u>   |
| 1.   | <ul> <li>Verify/Update Remedial Site Information – For first http://internal.dec.state.ny.us/der/der274.html</li> <li>☑ Basis for Classification Change (in Class History appropriate for the type of reclass)</li> <li>☑ Site Description (on main site page)</li> <li>☑ Site Environmental Assessment (on main site page):</li> <li>☑ Site Health Assessment (on main site page): required Site Name, Address, &amp; Size (on main site page):</li> <li>☑ Contacts (on main site page): verify that all affiliate accurate (addressees on PRR 45-Day Reminder Notate Site Contact List (SCL) as defined in Passella, got to http://internal.dec.state.ny.us/der/der30</li> </ul>   | File for proposed action. Use standard language  ge) ested from DOH by the DER PM, entered by SCS verify and notify SCS to make adjustments ution information needed for Class 4 is complete and utice) art 375-1.2(as). For additional guidance in preparing |
| 2.   | IC/EC Module  ☑ Verify that property information is complete and accomplete and | eck "No Controls Needed" in site property details) ol In Place" date (= date filed with County Clerk)   |
| 3.   | UIS Projects (verify start and end dates, status (PLN/A)  Remedial Investigation/Design/Action  □ Certificate of Completion  □ Site Management  □ Periodic Review  □ Create next OU and projects for BCP off-site contains   |   |
| 4.   | eDocs or Documentum (verify that all applicable document)  Magreement/Order/SAC (e.g., order.hw130058.20c)  Magreement/Order/SAC (e.g., order.hw130058.20c)  Magreement/Deed Restriction/Deed (e.g., easement.hw130058.2006-01-01.pdf)  Final Engineering Report (e.g., report.hw130058)  Magreement Plan (e.g., workplan.hw130058)  Magreement Plan (e.g., workplan.hw130058)  Site Boundaries - Provide site drawing, tax map, or boundaries and sufficient surrounding features such locate and define site.  | 06-01-01.RIFS.pdf)  1 Notice filed with County Clerk  .2006-01-01.FER.pdf) .2006-01-01.SMP.pdf) or aerial photograph that <u>clearly</u> indicates the site   |
| 5.   | Site Reclassification (when all of the items listed above Reviewer Signoffs - Dates are entered in signoff border ADD Signoff - ADD approval indicated by date in Supervisory Review Complete checkbox - checkers  | oxes for all needed reviewers ADD signoff box   |



#### NIAGARA COUNTY - STATE OF NEW YORK WAYNE F. JAGOW - NIAGARA COUNTY CLERK P.O. BOX 461, LOCKPORT, NEW YORK 14095-0461

COUNTY CLERK'S RECORDING PAGE \*\*\*THIS PAGE IS PART OF THE DOCUMENT - DO NOT DETACH\*\*\*



RECEIPT NO.: 2012111615

Clerk: LJ

Instr #: 2012-04904

Rec Date: 03/06/2012 03:25:28 PM

Doc Grp: DEED

Descrip: **MISCELLANEOUS** 

Num Pgs:

Party1: NYS DEPT OF ENVIRONMENTAL

CONSERVATION

Party2: NYS DEPT OF ENVIRONMENTAL

CONSERVATION

Town: **NIAGARA** 

#### Recording:

| Cover Page                | 8.00  |
|---------------------------|-------|
| Recording Fee             | 17.00 |
| Cultural Ed               | 14.25 |
| Records Management - Coun | 1.00  |
| Records Management - Stat | 4.75  |
| Sub Total:                | 45.00 |

Total: 45.00 \*\*\*\* NOTICE: THIS IS NOT A BILL \*\*\*\*

45.00

Record and Return To:

FRONTIER ABSTRACT & RESEARCH SERVICES 30 W BROAD ST ROCHESTER NY 14614

#### ENVIRONMENTAL NOTICE

THIS ENVIRONMENTAL NOTICE is made the Hay day of Hogy + 2011, by the New York State Department of Environmental Conservation (Department), having an office for the transaction of business at 625 Broadway, Albany, New York 12233

WHEREAS, a parcel of real property located at 3425 Hyde Park Boulevard in the Town of Niagara, County of Niagara, State of New York, which is part of lands conveyed by Kanthal Corporation, a Connecticut corporation, to 3425 Hyde Park Boulevard, LLC by deed dated June 25, 2008 and recorded in Niagara County Clerk's Office on July 30, 2008 in Book 3444 of Deeds at Page 404 and which is identified by tax parcel numbers 130.19-2-1 (the "Property"); and being more particularly described in Appendix "A," attached to this notice and made a part hereof, and hereinafter referred to as "the Property," is the subject of a Consent Order executed by Elm Holdings Inc., as part of the Department's State Superfund Program: and

WHEREAS, the Department approved a cleanup to address contamination disposed at the Property and such cleanup was conditioned upon certain limitations.

NOW, THEREFORE, the Department provides notice that:

**FIRST**, the Property subject to this Environmental Notice is as shown on a map attached to this Notice as Appendix "B" and made a part hereof.

**SECOND**, unless prior written approval by the Department or, if the Department shall no longer exist, any New York State agency or agencies subsequently created to protect the environment of the State and the health of the State's citizens, hereinafter referred to as "the Relevant Agency," is first obtained, where contamination remains at the Property there shall be no disturbance or excavation of the Property which threatens the integrity of the engineering controls, which will, or is reasonably anticipated to, interfere significantly with any proposed, ongoing, or completed remedial program at the site, or which results or may result in a significantly increased threat of harm or damage at the site. A violation of this provision is a violation of 6 NYCRR 375-1.11(b)(2).

**THIRD,** no person shall disturb, remove, or otherwise interfere with the installation, use, operation, and maintenance of engineering controls required for the Remedy or with performance of the <u>Groundwater Monitoring Work Plan for Operable Unit 2</u>, DE&S, August 2000, including letter modifications of September 28, 2005, unless in each instance they first obtain a written waiver of such prohibition from the Department or Relevant Agency.

**FOURTH,** the remedy was designed to be protective for the following use: industrial use. Therefore, any use for purposes other than for industrial use without the express written waiver of such prohibition by the Relevant Agency may result in a significantly increased threat of harm or damage at any site.

FIFTH, no person shall use the groundwater underlying the Property without treatment rendering it safe for drinking water or industrial purposes, as appropriate, unless the user first

2012111615

**2012-04904** 03/06/2012 03:25:28 PM 5 Pages MISCELLANEOUS

#### APPENDIX "A"

ALL THAT TRACT OR PARCEL OF LAND situate in the Town of Niagara, County of Niagara and State of New York, being part of Lot No. 23, Township 13, Range 9 of the Holland Land Company's Survey and being more fully bounded and described as follows:

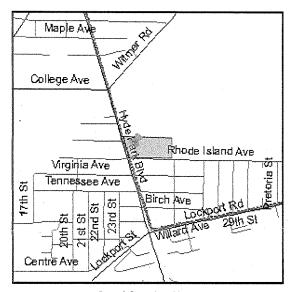
BEGINNING at the intersection of the east highway boundary of Hyde Park Boulevard, formerly known as Sugar Street, as it existed in 1993, which east line is the east line of Map No. 179, Parcel 179 of property acquired by the New York State Department of Public Works with the north right of way line of Rhode Island Avenue (60 feet wide), formerly known as Pennsylvania Avenue; thence northerly along the east highway boundary of Hyde Park Boulevard, a distance of 209.10 feet to an angle point in said right of way line; continuing thence along said east right of way line of Hyde Park Boulevard and at an interior angle of 178° 38; 28: with the previous course, a distance of 172.94 feet to a point in the south line of the Cheers II Subdivision as filed in the Niagara County Clerk's Office in Book 51 of Microfilmed Maps at pages 5088 and 5089; thence easterly at an interior angle with the previous course of 72° 57; 41" and along said south line of Cheers II Subdivision, a distance of 855.20 feet to a point; thence southerly at right angles to the previous course a distance of 250 feet to a point; thence easterly at right angles to the previous course, a distance of 38.20 feet to the west line of Portland Avenue (60 foot right of way); thence southerly along said west line of Portland Avenue at an angle left of 89° 49; 31" with the previous course, a distance of 116.13 feet to the north right of way line of Rhode Island Avenue (formerly Pennsylvania Avenue); thence westerly at right angles to the previous course and along said north line of Rhode Island Avenue a distance of 776.56 feet to the point of beginning.

## Niagara County On-Line Mapping System Parcel Detail Report

Address: 3425 Hyde Park Blvd

SBL: 130.19-2-1

Report generated: 9/1/2011 1:15:32 PM



Parcel Overview Map



Parcel Detail Map

PIN: 130.19-2-1

SBL: 1300190002001000

Address: 3425 Hyde Park Blvd Municipality: 293000 - Niagara

Owner: 3425 Hyde Park Boulevard, LLC

Frontage: Depth: 0 Acreage: 7

Property Class: 710

Total Assessment: \$1,140,000 Land Assessment: \$81,700 School District Code: 293001

School District Name: NIAGARA-WHEATFIELD (N)

**XY-Coordinates:** Deed Book: 3444

Deed Page: 404

Sale Date: 2008/07/17 **Sale Price:** 425000 Sqft Living Area:

Grade:

Condition:

1028218 , 1136737

Year Built: 0 **Building Style:** 

#### **Districts:**

- Agricultural:

- County Sewer:

- Drainage:

- Fire: FD301

- Fire Protection:

- Firemans Retirement Area:

- Gas Lighting:

- Light: LD301

- Paving:

- Refuse: RD301

- Road Improvement:

- Sewer: SD301

- Special Parking:

- Sewers:

- Storm Water:

- Village Sewer:

- Water: WD301, WD302

## - 100K3444 PAGE0404

## DO NOT DETACH - THIS IS PAGE 1 OF RECORDED DOCUMENT

NIAGARA COUNTY CLERK RECORDING PAGE OFFICE OF THE CLERK COUNTY OF NIAGARA

WAYNE F. JAGOW, COUNTY CLERK

County Courthouse, 175 Hawley Street, P.O. Box 461, Lockport, NY 14095 Phone (716) 439-7027 Fax (716) 439-7066

| INSTRUMENT DATE  |   |  |   |
|--|---|--|---|
| DOCUMENT TYPE  | D (120)   | •  |   |
| Parties: (Print Names In Full)   |   |  |   |
| 1" Part  |   | •  |   |
| 2 <sup>ad</sup> Part   | _   |  |   |
| Town/City  | _   |  |   |
|  |   |  |   |
| National Land To<br>Env Attache  | en re   |  |   |
|  |   |  |   |
|  |   | ***  | ·   |
| THU  | S SPACE RESERVED FOR COUNT  | TY CLERK   |   |
| MORTGAGE#  | ••••  |  |   |
| MORTGAGE AMOUNT  ()One\two family ()Other  [] Check if to be apportioned | · .   | DOCUMENT<br>BOOK 3444 PAGE<br>NUMBER OF PAGES<br>RECORDED 07/30/<br>RECEIPT † 18254<br>PAID - COUNTY C<br>NAYNE F. JAGON | 104<br>13 DEEDS<br>2008 10:54:22 A.M.<br>DOCUMENT TOTAL: \$239.00 |
| RECORDING TAX RECEIPT  |   | ĺ  | #_10S65   |
| BASIC \$   | State of New York) 55 County of Niagara)                                  |  | REAL ESTATE TRANSFER<br>TAX                                       |
| ADDITIONAL \$  | I do hereby certify that I have<br>Received on the within Mortgage, being |  | . 0   |
| SPECIAL \$   | the amount of the Recording Tax<br>Imposed thereon & paid at recording.   |  | 73%08   |
| TOTAL \$   | -   |  | <u>1000</u> 0   |
| Dated, 20  | •   | L  | NIAGARA COUNTY  |
| ·  | <u> </u>  | •  |   |

Mortgage Tax Clerk of Niagara County

800K3444 PADE 0405

#### DEED

## KANTHAL CORPORATION, a Connecticut corporation

TO

3425 HYDE PARK BOULEVARD, LLC, a Florida limited liability company

The land affected by the within instrument lies in the County of Niagara, Town of Niagara, State of New York

Record and Return to:

Return Recorded Documents To:
LandAmerica National Commercial Services
450 S. Orange Avenue, Suite 170
Orlando, FL 32801
Attention: Christi Pawlak 08-5/3

500 29 130.29 but 101

> NATIONAL LAND TENURE CO., LLC Suite 400 1122 Franklin Avenue Garden City, New York 11530 NLT 18905 NIA 08

## **DEED**

THIS INDENTURE, made as of this 25th day of June, 2008, to be effective as of the day of July, 2008.

BETWEEN KANTHAL CORPORATION, a Connecticut corporation, having an address at 119 Wooster Street, Behtel, CT 06801-0281, ultimate successor in interest to Kanthal Globar, Inc. a New York corporation as evidenced by the Certificate of Merger and Certificate of Amendment attached hereto as <a href="Exhibit" (C")" (hereinafter called the "Grantor"), and 3425 HYDE PARK BOULEVARD, LLC, a Florida limited liability company, having an address at 1608 N. 43rd Street, Tampa, Florida 33605 (hereinafter called the "Grantee"),

WITNESSETH, that the Grantor, in consideration of ten dollars and other valuable consideration paid by the Grantee, does hereby grant and release unto the Grantee, the heirs or successors and assigns of the Grantee forever, all of its undivided interest and any other right, title or interest it may have or hold in:

ALL that certain plot, piece or parcel of land, with the buildings and improvements thereon erected, situate, lying and being in the County of Niagara, Town of Niagara, State of New York, commonly known by the address 3425 Hyde Park Boulevard, Niagara, New York, as more particularly described on Exhibit "A" attached hereto, being and intended to be the same premises conveyed to the Grantor from The Carborundum Company by deed dated December 23, 1993, recorded on December 23, 1993 in Liber 3488, Page 187-188.

**TOGETHER** with all right, title and interest, if any, of the Grantor in and to any streets and roads abutting the above described premises to the center lines thereof;

**TOGETHER** with the appurtenances and all the estate and rights of the Grantor in and to said premises;

TO HAVE AND TO HOLD the premises herein granted unto the Grantee, the heirs or successors and assigns of the Grantee forever.

AND the said Grantor, covenants that the Grantor has not done or suffered anything whereby the said premises have been encumbered in any way whatsoever, except as set forth on Exhibit "B" attached hereto.

AND the Grantor, in compliance with Section 13 of the Lien Law, covenants that the Grantor will receive the consideration for this conveyance and will hold the right to receive such consideration as a trust fund to be applied first for the purpose of paying the cost of the improvement and will apply the same first to the payment of the cost of the improvement before using any part of the total of the same for any other purpose.

This conveyance does not constitute all or substantially of the assets of the Grantor.

[Signature Page to Deed Follows]

IN WITNESS WHEREOF, the Grantor has duly executed this deed as of the day and year first above written.

KANTHAL CORPORATION, a Connecticut corporation

Name: HANS SOOFNUMIC

Title: PAGSIDENT

Name: Beiau Tierrey

Title: SITE MANAGER

#### <u>Acknowledgement</u>

STATE OF CONNECTICUT ) ) ss.:
COUNTY OF FAIRFIELD )

On the 25<sup>th</sup> day of June, 2008, before me, the undersigned, personally appeared Hans Soderall personally known to me or proved to me on the basis of satisfactory evidence to be the individual whose name is subscribed to the within instrument and acknowledged to me that he executed the same in his capacity, and that by his signature on the instrument, the individual, or the person upon behalf of which the individual acted, executed the instrument.

Mail Harton.
Notary Public

(Notarial Seal)

My Commission Expires:

Gall Garron NOTARY PUBLIC State of Connecticut My Commission Expires 8/31/2011

1-PH/2935945.1

## .BODX 3 4 4 4 PAGE 0 4 0 8

| STATE OF CONNECTICUT  | )   |
|---|---|
|   | ) ss.:  |
| COUNTY OF FAIRFIELD   | )   |
| on the basis of satisfactory evidence within instrument and acknowledge | personally known to me or proved to me to be the individual whose name is subscribed to the d to me that he executed the same in his capacity, and ent, the individual, or the person upon behalf of which astrument. |

(Notarial Scal)

My Commission Expires:

Gail Garron **NOTARY PUBLIC** State of Connecticut My Commission Expires 8/31/2011

#### **EXHIBIT "A"**

#### LEGAL DESCRIPTION

ALL THAT TRACT OR PARCEL OF LAND situate in the Town of Niagara, County of Niagara and State of New York, being part of Lot No. 23, Township 13, Range 9 of the Holland Land Company's Survey and being more fully bounded and described as follows:

BEGINNING at the intersection of the east highway boundary of Hyde Park Boulevard, formerly known as Sugar Street, as it existed in 1993, which east line is the east line of Map No. 179, Parcel 179 of property acquired by the New York State Department of Public Works with the north right of way line of Rhode Island Avenue (60 feet wide), formerly known as Pennsylvania Avenue; thence northerly along the east highway boundary of Hyde Park Boulevard, a distance of 209.10 feet to an angle point in said right of way line; continuing thence along said east right of way line of Hyde Park Boulevard and at an interior angle of 178° 38' 28" with the previous course, a distance of 172.94 feet to a point in the south line of the Cheers II Subdivision as filed in the Niagara County Clerk's Office in Book 51 of Microfilmed Maps at pages 5088 and 5089; thence easterly at an interior angle with the previous course of 72° 57' 41" and along said south line of Cheers II Subdivision, a distance of 855.29 feet to a point; thence southerly at right angles to the previous course a distance of 250 feet to a point; thence easterly at right angles to the previous course, a distance of 38.29 feet to the west line of Portland Avenue (60 foot right of way); thence southerly along said west line of Portland Avenue at an angle left of 89° 49' 31" with the previous course, a distance of 116.13 feet to the north right of way line of Rhode Island Avenue (formerly Pennsylvania Avenue); thence westerly at right angles to the previous course and along said north line of Rhode Island Avenue a distance of 776.56 feet to the point of beginning.

SUBJECT TO public utility easements of record; and

SUBJECT, ALSO, TO those matters disclosed on a survey of the Property.

#### EXHIBIT "B"

#### PERMITTED EXCEPTIONS

1. The lien of taxes and assessments not yet due and payable.

2. Inactive Hazardous Waste Disposal Sites in New York recorded June 23, 1993 in Liber 2453, Page 73.

3. Present or future laws, ordinances, rules, orders and regulations of any governmental authority (including but not limited to zoning ordinances and land use regulations).

4. Such matters as a survey of the Property would disclose.

### EXHIBIT "C"

## CORPORATE SUCCESSION DOCUMENTATION

"BOOK 3444 PAGE 04 12

## CERTIFICATE OF MERGER OF

## KANTHAL GLOBAR, INC., a New York corporation, INTO

KANTHAL HOLDING, INC., a Connecticut corporation (UNDER SECTION 907 OF THE BUSINESS CORPORATION LAW)

1. (a) The name of each constituent corporation is as follows:

KANTHAL HOLDING, INC., a Connecticut corporation KANTHAL GLOBAR, INC., a New York corporation

- (b) The name of the surviving corporation is KANTHAL HOLDING, INC., a Connecticut corporation
- 2. As to each constituent corporation, the designation and number of outstanding shares of each class and series and the voting rights thereof are as follows:
  - (a) Name of Corporation KANTHAL HOLDING, INC.

Designation and number of shares in each class or series outstanding 10,000 shares of Common Stock, \$0.10 par value

Class or series of shares entitled to vote Common Stock

Shares entitled to vote as a class or series Common Stock

(b) Name of Corporation KANTHAL GLOBAR, INC.

Designation and number of shares in each class or series outstanding 200 shares of Common Stock, no par value

Class or series of shares entitled to vote Common Stock

Shares entitled to vote as a class or series Common Stock

3. The merger was adopted by each constituent New York domestic corporation in the following manner:

As to KANTHAL GLOBAR, INC., by the written consent of the shareholders given in accordance with Section 615 of the Business Corporation Law, written notice having been duly given to nonconsenting shareholders as and to the extent required by such Section.

4. The merger is permitted by the laws of the jurisdiction of each constituent foreign corporation and is in compliance therewith. Each constituent foreign corporation has complied as follows:

KANTHAL HOLDING, INC. has complied with the applicable provisions of the laws of the State of CONNECTICUT under which it is incorporated, and this merger is permitted by such laws.

- 5. The surviving corporation is KANTHAL HOLDING, INC., a corporation of the State of CONNECTICUT, incorporated on the 8th day of February, 1982 and which is not authorized to do business in New York and is not to do business in New York until an application for authority shall have been filed in the Department of State.
- 6. The date when the certificate of incorporation of KANTHAL GLOBAR, INC. was filed by the Department of State was the 22nd day of November, 1993 under the name Cesiwid Inc.
- 7. KANTHAL HOLDING, INC. agrees that it may be served with process in the State of New York in any action or special proceeding for the enforcement of any liability or obligation of any constituent corporation, previously amendable to suit in the State of New York, and for the enforcement under the Business Corporation Law, of the right of shareholders of any constituent domestic corporation to receive payment for their shares against the surviving consolidated corporation; and it designates the Secretary of State of New York as its agent upon whom process may be served in the manner set forth in paragraph (b) of Section 306 of the Business Corporation Law, in any action or special proceeding. The post office address to which the Secretary of State shall mail a copy of any process against it served upon him is:

KANTHAL HOLDING, INC. c/o C T Corporation System, 111 Eighth Avenue, New York, N.Y. 10011.

Such post office address shall supersede any prior address designated as the address to which process shall be mailed.

- 8. KANTHAL HOLDING, INC. agrees that, subject to the provision of Section 623 of the Business Corporation Law, it will promptly gay to the shareholders of each constituent New York corporation the amount, it any, to which they shall be entitled under the provisions of the Business Corporation Law, relating to the right of the shareholders to receive payment for their shares.
- 9. Each constituent domestic corporations hereby certifies that all fees and taxes (including penalties and interest) administered by the Department of Taxation and Finance of the State of New York which are now due and payable by each constituent domestic corporation have been paid and that a cessation franchise tax report (estimated or final) through the anticipated date of the merger (or consolidation) has been filed by each constituent domestic corporation. The said report, if estimated, is subject to amendment.

KANTHAL HOLDING, INC. hereby agrees that it will within 30 days after the filing of the certificate of merger (or consolidation) file the cessation franchise tax report, if an estimated report was previously filed, and promptly pay to the Department of Taxation and Finance of the State of New York all fees and taxes (including penalties and interest), if any, due to the Department of Taxation and Finance by each constituent domestic corporation.

10. The merger shall be effective on the 3rd day of January, 2000.

(Name of Corporation)

(Name of Corporation)

(Signature)

(ACK BEAGLEY, PRESIDENT

(Type name and title of person signing)

(Name of Corporation)

(Signature)

(ACK BEAGLEY, PRESIDENT

(Type name and title of person signing)

## CERTIFICATE OF AMENDMENT

### STOCK CORPORATION

Office of the Secretary of the State
O. Box 150470 / Hartford, CT 06115-0470 / new / 1-97

|                   | Space For Of   | fice Use Only         |                                       |
|-------------------|--|-----------------------|---------------------------------------|
| •                 |  | ·                     |                                       |
| •                 |  |                       |                                       |
|                   |  |                       |                                       |
| WARE OF CORRORAT  | TON.   |                       |                                       |
| NAME OF CORPORAT  |  |                       |                                       |
| Kanthal Hol       | iding, Inc.  |                       |                                       |
|                   | e de constant de la c | (1.14 Pr (1)          |                                       |
| THE CERTIFICATE O | F INCORPORATION IS   | (check A., B. or C.): |                                       |
| X A. AMENDED.     |  |                       |                                       |
|                   |  |                       |                                       |
| B. AMENDED A      | ND RESTATED.   | •                     |                                       |
| Ç. RESTATED.      | ,  |                       |                                       |
| •                 |  |                       | · · · · · · · · · · · · · · · · · · · |
| TEXT OF EACH AME  | NDMENT / RESTATEM  | ENT:                  |                                       |
| l. The name of th | e corporation is Kan   | thal Corporation      |                                       |
| •••••••••••       |  |                       |                                       |
|                   |  |                       |                                       |
|                   |  |                       |                                       |
|                   |  |                       |                                       |
|                   |  | •                     | <i>c</i> .                            |
|                   |  |                       |                                       |
|                   |  |                       |                                       |
|                   |  |                       |                                       |
| •                 |  |                       |                                       |
|                   |  | ,                     |                                       |
|                   | •  |                       |                                       |
|                   | •  | •                     |                                       |
|                   |  |                       |                                       |
|                   |  | -                     |                                       |
| •                 | •  | •                     |                                       |
|                   |  | •                     |                                       |
| . <b>.</b>        |  | •<br>•                |                                       |
|                   |  |                       |                                       |

| Space For Office Use Only                                  |  |   |
|--|--|---|
|  |  |   |
| •  |  |   |
| VOTE INFORMATION (check A., I                              | 3. or C.)  |   |
| A. The resolution was approved                             | by shareholders as follows:  |   |
| (set forth all voting information required                 | by Conn. Gen. Stat. section 33-800   | as amended in the space provided below) |
| Designation: Common Stock                                  |  |   |
| No. of Outstanding Shares:                                 | 150  |   |
| No. of Votes Entitled to be                                | Cast; 150  |   |
| No. of Votes Represented: 1                                | 50   | -                                       |
| No. of Votes Cast for: 150                                 |  |   |
| No. of Votes Cast Against:                                 | 0  |   |
|  |  |   |
|  |  | •                                       |
|  |  | •                                       |
|  |  | ,                                       |
|  |  |   |
|  |  |   |
|  | Mary Company of the Assessment of the Company of th |   |
| B. The amendment was adopte                                | ed by the board of directors wit   | hout shareholder action. No             |
| shareholder vote was requi                                 | ·  | schorobolder action No                  |
| C. The amendment was adopte shareholder vote was required. | red for adoption.  | Shateholder Terron. 140                 |
|  | 5. EXECUTION   |   |
|  |  |   |
| Dated this 3rd   | day of January   | , XX <u>2000</u>                        |
| Jack Beagley   | President  | Twel Borget .                           |
|  |  | //                                      |
| Print or type name of signatory                            | Capacity of signatory  | Signature                               |



## **Niagara County On-Line Mapping System**



De la companya della companya della companya de la companya della companya della

#### Legend

#### Streets and Highways

- Interstate
- Primary State Road
- Secondary State Road
- County Road
- Local Road

#### Parcels

#### 1Ft Color Aerials

- Red: Band 1
- Green: Band\_2
- Blue: Band\_3

#### 2Ft Color Aerials

- Red: Band\_1
- Green: Band 2
- Blue: Band\_3

1: 2,104

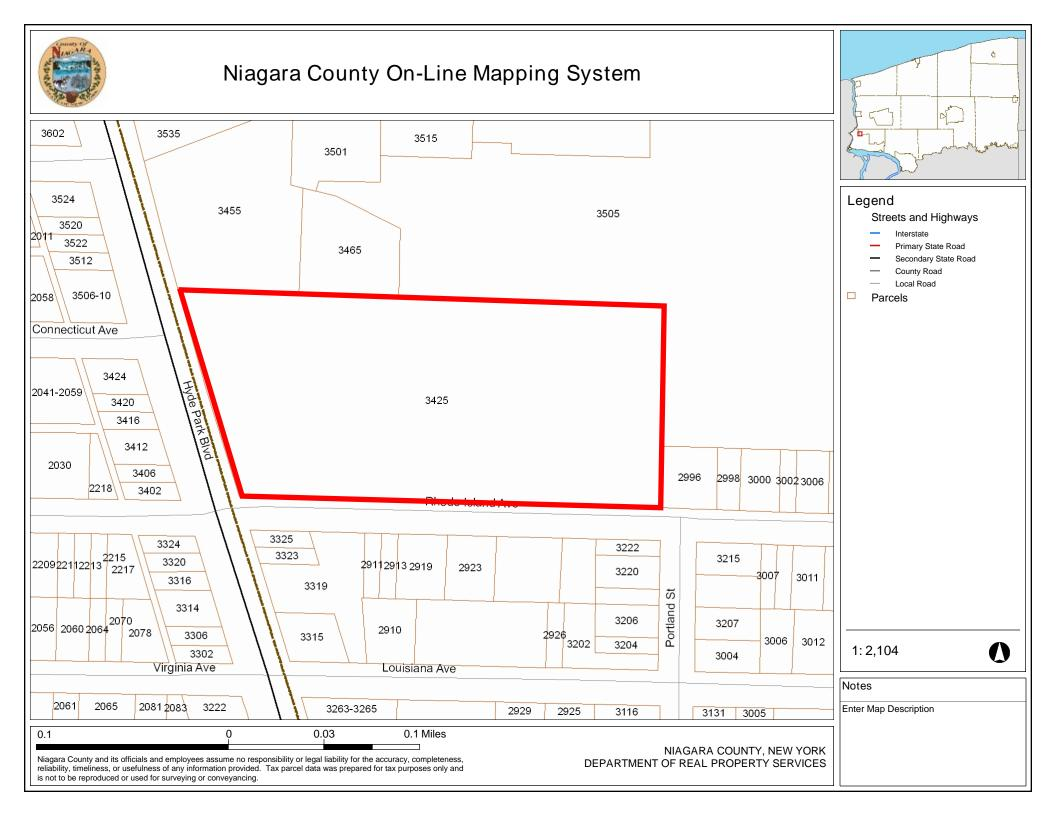


#### Notes

Enter Map Description

Niagara County and its officials and employees assume no responsibility or legal liability for the accuracy, completeness, reliability, timeliness, or usefulness of any information provided. Tax parcel data was prepared for tax purposes only and is not to be reproduced or used for surveying or conveyancing.

NIAGARA COUNTY, NEW YORK DEPARTMENT OF REAL PROPERTY SERVICES



## Niagara County On-Line Mapping System Parcel Detail Report

Address: 3425 Hyde Park Blvd

SBL: 130.19-2-1

Report generated: 7/14/2011 8:15:30 AM



Parcel Overview Map

3535 3515 3501 3455 3505 3465 96 3324 3320 2<mark>91</mark>1 2919 2923 3220 2913 3316 3319 3314 3206 2910 29263202<u>3204</u> 3306 3315 3302

Parcel Detail Map

**PIN:** 130.19-2-1

SBL: 1300190002001000

**Address:** 3425 Hyde Park Blvd **Municipality:** 293000 - Niagara

Owner: 3425 Hyde Park Boulevard,LLC

Frontage:
Depth: 0
Acreage: 7

**Property Class: 710** 

Total Assessment: \$1,140,000 Land Assessment: \$81,700 School District Code: 293001

School District Name: NIAGARA-WHEATFIELD (N)

**XY-Coordinates:** 1028218 , 1136737

**Deed Book:** 3444 **Deed Page:** 404

Sale Date: 2008/07/17
Sale Price: 425000
Sqft Living Area: 0

**Grade:** Condition:

**Year Built:** 0 **Building Style:** 

#### **Districts:**

- Agricultural:

- County Sewer:

- Drainage:

- Fire: FD301

- Fire Protection:

- Firemans Retirement Area:

Gas Lighting:Light: LD301

- Paving:

- Refuse: RD301

- Road Improvement:

- Sewer: SD301- Special Parking:

- Sewers:

- Storm Water:

- Village Sewer:

- Water: WD301, WD302

