CWM CHEMICAL SERVICES, LLC MODEL CITY, NEW YORK PART A APPLICATION

ITEM XVII - PHOTOGRAPHS

PHOTOGRAPHS TAKEN APRIL 18, 2001

PROCESS CODES: D80 LANDFILL

SOI CONTAINER STORAGE

S02 TANK STORAGE

S04 SURFACE IMPOUNDMENT STORAGE

TOI TANK TREATMENT TO4 OTHER TREATMENT



PHOTO 1 - TRAILER PARKING AREA (S01)



PHOTO 2 - SLF 1-11 LEACHATE PRETREATMENT SYSTEM (T01)



PHOTO 3 - FACULTATIVE (FAC) PONDS #1 AND 2 (S04)



PHOTO 4 – FACULTATIVE (FAC) POND #3 (S04)



PHOTO 5 - FACULTATIVE (FAC) POND #8 (S04)



PHOTO 6 – AQUEOUS WASTEWATER TREATMENT FACILITY (T01)




PHOTO 7 – WASTEWATER STORAGE TANK (S02)




PHOTO 8 - LEACHATE TANK FARM (S02)



PHOTO 9 - PCB DRUM WAREHOUSE (S01)



PHOTO 10 - DRUM MANAGEMENT BUILDING LOADING DOCK (S01)



PHOTO 11 - DRUM MANAGEMENT BUILDING (S01)



PHOTO 12 - WASTE STABILIZATION FACILITY (T04)




PHOTO 13 - WASTE STABILIZATION FACILITY (T04)




PHOTO 14 - RESIDUALS MANAGEMENT UNIT NO. 1 (RMU-1) (D80)



PHOTO 15 - RESIDUALS MANAGEMENT UNIT NO. 1 (RMU-1) (D80)



PHOTO 16 – LOCATION OF PROPOSED RESIDUALS MANAGEMENT UNIT NO. 2 (D80)



PHOTO 17 – LOCATION OF PROPOSED RESIDUALS MANAGEMENT UNIT NO. 2 (D80)



PHOTO 18 – LOCATION OF PROPOSED RESIDUALS MANAGEMENT UNIT NO. 2 (D80)



PHOTO 19 – LOCATION OF PROPOSED RESIDUALS MANAGEMENT UNIT NO. 2 (D80)



PHOTO 20 – LOCATION OF PROPOSED FACULTATIVE (FAC) POND #5 (S04)



PHOTO 21 – LOCATION OF PROPOSED NEW DRUM MANAGEMENT BUILDING (S01)



PHOTO 22 – LOCATION OF PROPOSED NEW STABILIZATION TRAILER PARKING AREA (S01)



PHOTO 23 – LOCATION OF PROPOSED NEW FULL TRAILER PARKING AREA (S01)



PHOTO 24 – LOCATION OF PROPOSED NEW SLF-10 HOLD TANK BUILDING LEACHATE TRANSFER RAMP (S01)



PHOTO 25 – LOCATION OF PROPOSED NEW SLF 1-11 OIL/WATER SEPARATOR BUILDING LEACHATE TRANSFER RAMP (S01)

Note:

Photographs 1 through 15 taken April 18, 2001 Photographs 16 through 21 taken June 16, 2012 Photographs 22 through 25 taken October 3, 2013